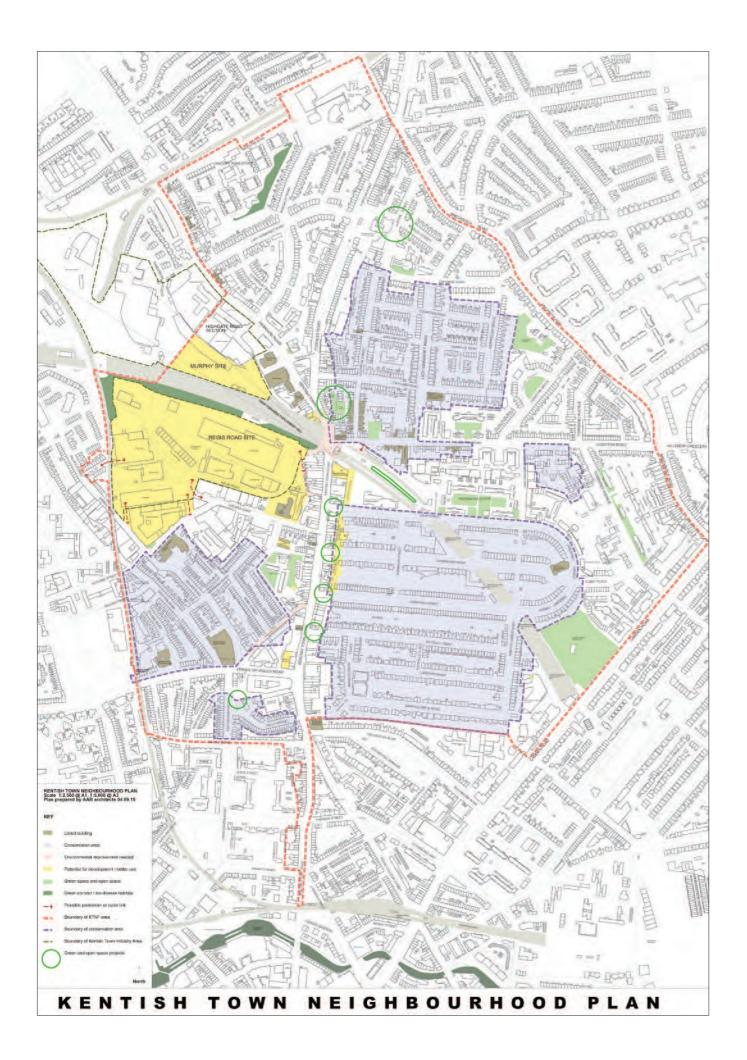


1



THE ASSEMBL



CONTENTS OF CONSULTATION STATEMENT 2011 - 2015

Map of Kentish Town Neighbourhood Forum Area: 2

Acknowledgements and Credits: 3

Introduction to the Consultation Statement: 4


CONSULTATIONS 2011 - 2012: 5 - 17

CONSULTATIONS 2013 - 2015: 18 - 46

Appendices 1 – 7: 48 – 91

Appendices 8 - 14: 92 - 128

STATUTORY CONSULTATION COMMENTS Appendix 15 Comments 1 – 51: 129 – 169 Appendix 15 Comments 52 - 89: 170 - 213



▲ Enlarged Map Key

Appendix 15 Comments 90 - 96: 214 - 251

Map Credits: Alice Brown, Aaron Davies

Photographic Credits: Hilary Barnes, Paul Braithwaite, Alice Brown, Isky Gordon, Celia Goreham, Caroline Hill, The Prince's Foundation, Ed Pritchard

Plan Design and Layout: Caroline Hill

Rooms for meetings: Thank you to the following for making rooms available for KTNF to meet and work: The Pineapple pub, the Grafton pub, The Abbey pub, St Luke's church, St Benet and All Saints church, Kentish Town Health Centre and Kentish Town Community Centre.

Cover photographs 2011 – 2012

Above: KTNF Street engagements June / July 2012

Below: North Kentish Town Walkabouts October 2012 Cover photographs 2013 – 2015:

Above: KTNF Neighbourhood Plan Exhibition and Public Meeting December 2014

Below: KTNF engagement with children at Eleanor Plamer Primary School August 2014

THE KENTISH TOWN NEIGHBOURHOOD DEVELOPMENT PLAN CONSULTATION STATEMENT

This Consultation Statement has been prepared to fulfil the legal obligations of the Neighbourhood Planning (General) Regulations 2012. Section 15(1) of Part 5 of the Regulations sets out where a gualifying body submits a plan proposal to the local planning authority, it must include:

a) a map or statement which identifies the area to which the proposed neighbourhood development plan relates; **b)** a consultation statement;

c) the proposed neighbourhood development plan; d) a statement explaining how the proposed neighbourhood development plan meets the requirements of paragraph 8 of Schedule 4B [Basic Conditions] to the 1990 Act.

In Section 15(2) of Part 5 of the Regulations, "consultation statement" means a document that: a) contains details of the persons and bodies who were consulted about the proposed neighbourhood development plan;

b) explains how they were consulted;

c) summarises the main issues and concerns raised by the persons consulted;

d) describes how these issues and concerns have been considered and, where relevant, addressed in the proposed neighbourhood development plan.

Level of consultation

Far more consultation has been undertaken than the legislation requires, and this is set out in detail in this Consultation Statement.

The aims of the Kentish Town Neighbourhood Plan consultation process were:

i. to 'front-load' consultation, so that the Plan was informed by the views of local people and other stakeholders from the start of the neighbourhood planning process;

ii. to ensure that consultation events took place at critical points in the process where decisions needed to be taken;

iii. to engage as wide a range of people as possible, using a variety of events and communication techniques; iv. to ensure that results of consultation were fed back to local people and available to read (via the KTNF website and in hard copy in Kentish Town Library, Kentish Town Community Centre and the Somali Youth Centre Kentish Town) as soon as possible after the consultation events.

Consultation was undertaken by Kentish Town Neighbourhood Forum, with The Prince's Foundation and with Creative Citizens from the Helen Hamlyn Foundation Royal College of Art.

Consultation was undertaken by Kentish Town Neighbourhood Forum with the local community, stakeholders and nearby neighbourhood forums.

Consultation events took place at the following stages in the neighbourhood planning process:

- · Initial public meeting and consultation at the very start of the process 06.04.2011:
- · Second public meeting and consultation to look at the Localism Bill, and initial approaches 20.10.2011;
- The first Kentish Town Neighbourhood Forum AGM and public meeting on 19.01.2012;
- Consultation between KTNF and emerging Dartmouth Park Neighbourhood Forum (DPNF) regarding neighbourhood boundaries began 27.01.2012. An MoU between KTNF and DPNF was signed 27.08.2013;
- · Weekend of walkabouts organised by KTNF throughout the KTNF Area 21/22.04.2012;

 Special General Meeting to discuss the enlargement of the Area 23.04.2012;

- KTNF stall at Alma Street Fair 27.05.2012;
- Week of street engagements in Kentish Town 27.06.2012 - 03.07.2012:

• Three-day community planning event organised by KTNF with The Prince's Foundation and attended by stakeholders and local community 03/04/05.07.2012; · Weekend of walkabouts in north Kentish Town 6/7.10.2012;

- · Meeting at Murphy's Yard, with Paul Brosnahan and John Stack, Directors of Murphy Group. Members of DPNF also present, 08.10.2012;
- Letter to KTNF from Paul Brosnahan 23.10.2012
- · Camden's statutory six week consultation on KTNF's Forum and Area application began 08.11.2012
- Consultation between KTNF and emerging North Camden Town Neighbourhood Forum (NCTNF) began 13.11.2012;
- Street engagements in Kentish Town 18/19.01.2013;
- Workshop and public meeting with AGM organised by KTNF with The Prince's Foundation, attended by stakeholders and local community 31.01.2013;
- Creative Citizens with KTNF and local community -Asset-Mapping NP Workshop 21.02.2013;
- MoU between KTNF and NCTNF signed 27.03.2013. Revised boundary agreed;
- KTNF and Area officially designated 10.04.2013;
- Creative Citizens with KTNF and community Ideas evening 23.04.2013;
- Six Working Parties set up to work on policy areas. Local community, stakeholders and KTNF committee involved. June 2013 - January 2014;
- KTNF stall at Alma Street Fair 23.06.2013;
- Creative Citizens with KTNF and local community Ideas Meeting 05.09.2013;
- Neighbourhood Planning Workshop for KTNF advisors and committee 19.10.2013;
- Neighbourhood Plan exhibition and public meeting organised by KTNF 07.12.2013;

- AGM and public meeting 23.01.2014;
- From March 2014 the Creative Citizens with KTNF's Online Interactive Neighbourhood Plan was live on the
- KTNF website and the beermats were distributed in May; Meeting with Paul Brosnahan, Director of Murphy
- Group, and Shane McCarthy, Estate Manager at
- Asphaltic Developments Ltd, Regis Road, 01.06.2014. • Workshop with Creative Citizens, KTNF and
- community 03.07.2014;
- KTNF engagement with children at Eleanor Palmer Primary School August 2014;
- Meeting at Murphy's Yard, with Paul Brosnahan, Director of Murphy Group. Members of DPNF also present, 06.09.2014;
- AGM and public meeting 29.01.2015;

INITIAL PUBLIC MEETING AND CONSULTATION 6 APRIL 2011 Cleanbreak Theatre, 2 Patshull Road

The first decision the community in Kentish Town had to make was whether it wanted and needed a Neighbourhood Plan. A meeting was called by Kentish Town Road Action to find out more about the Localism Bill and what would be involved in putting together a Plan.

A list of attendees and the Minutes of the meeting Esther Kurland of Urban Design London was invited can be seen in Appendix 1.

SECOND PUBLIC MEETING AND CONSULTATION 20 OCTOBER 2011 Kentish Town Community Centre, Greenwood Place



Railway Track

CONSULTATIONS 2011-2012

• Meeting with Paul Brosnahan, Director of Murphy Group and J.P. Murphy, Solicitor and members of the KTNF committee 16.02.2015;

• The Statutory Consultation stage in accordance with Regulation 14, from 16.03.2015 to 27.04.2015;

· Consultation meeting attended by Chairs and Deputy Chairs of KTNF and DPNF regarding the industry area and view policies, 27.07.2015;

 Meeting with Paul Brosnahan Director of Murphy Group and members of the KTNF committee 20.10.15.

This Consultation Statement provides an overview of each of the above stages of consultation. Full details are provided in the reports that support the Consultation Statement in the Appendiices.

to speak to the meeting about the Localism agenda. 32 people attended – representatives of nine local groups plus individuals from four wards: Kentish Town, Cantelowes, Camden with Primrose Hill and Highgate ward.

 First proposed boundary of the KTNF Plan Area presented to a **Public Meeting on 20** October 2011

At the second public meeting in October 2011, Caroline Hill presented an outline of the Localism Bill and the National Planning Policy Framework. Among the items discussed were the options for different styles of Constitution and ideas for a Kentish Town Neighbourhood Plan:

- Green spaces
- Trees
- Protecting front gardens from use as car parking
- Playgrounds
- Local listing
- Business issues
- · Presumption against basement development
- Education and schools

- Height of buildings limits
- Transport
- Sports amenities
- · Fascia on shops
- Existing buildings protection
- High Street including mix of uses and 75% retail
- Independent shops
- Health centres
- Youth centres
- Empty sites

22 people attended the meeting - representatives of six local groups, two Camden councillors, and individuals. The Minutes of the meeting, including a list of

attendees and Action Points, can be seen in Appendix 2.

KENTISH TOWN NEIGHBOURHOOD FORUM ANNUAL GENERAL MEETING 19 JANUARY 2012 Kentish Town Community Centre, Greenwood Place

At the first KTNF AGM in January 2012 the Kentish Town Neighbourhood Forum (KTNF) was formed .A Committee was elected, a group of voluntary local Advisors was set up and a Constitution was approved.

52 people attended – representatives of 11 local groups, two business representatives, one church leader, five Camden councillors, and individuals.

Hari Phillips, Vice Chair of Bermondsey Neighbourhood Forum, gave a presentation. Hari had a great deal of experience of setting up a vanguard Neighbourhood Forum over the past year.

15 members of The Kentish Town Neighbourhood Forum Committee were elected:

1	. Tom Allen	14. John Nicholson
2	. Diana Baynes	15. Paul Seviour
3	. Hilary Barnes	
4	. Christopher Cross	Voluntary Advisors:
5	. Tony Dunne	Beattie Blakemore
6	. Isky Gordon	Alice Brown
7	. Celia Goreham	Raoul Bunschoten
8	. John Grayson	Richard Burton
9	. Caroline Hill	Clare Healy
1	0. Derek Jarman	Alan Morris
1	1. David Johnson	David Prout
1	2. Rev. Jon March	Will Upton
1	3 Wendy Munro	David Watkinson

13. Wendy Munro

Railway Track

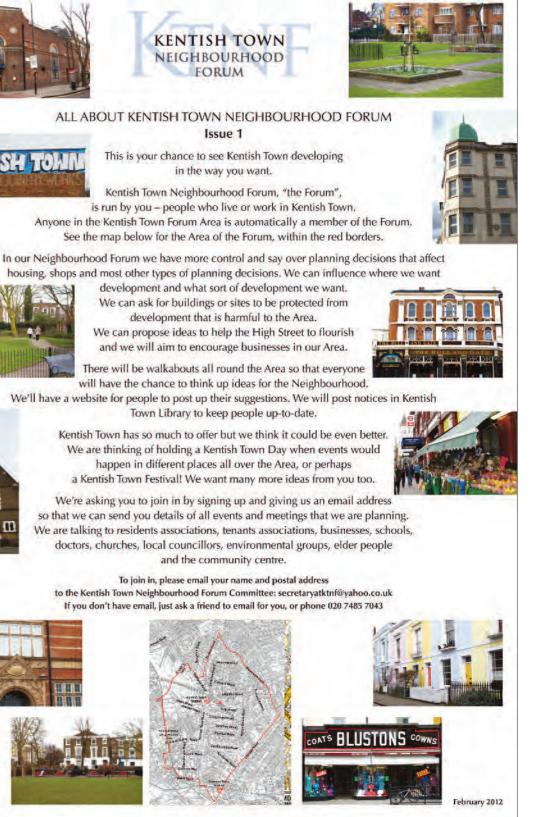
Second proposed boundary of the KTNF Plan Area presented to the KTNF AGM on 19 January 2012

Additionally it was agreed that the local Councillors example those Councillors on the Planning representing the current three Council wards that fell Committee). wholly or partly within the boundary of KTNF,

The Minutes of the meeting, including a list of Camden Town & Primrose Hill, Cantelowes and attendees, Action Points, the draft Constitution and Kentish Town, would act in an advisory capacity, as draft Statement of General Policies and Objectives appropriate and subject to any conflict of interest (for can be seen in Appendix 3.



KENTISH TOHN







6



CONSULTATIONS 2011-2012

▲ First KTNF information leaflet February 2012, emailed to to all signed-up Forum members and posted on website

ONGOING CONSULTATION BETWEEN KTNF AND DARTMOUTH PARK NF FROM 27 JANUARY 2012

Consultations between KTNF and the emerging Dartmouth Park NF began on 27 January 2012. The first discussions were regarding Neighbourhood boundaries and involved David Cronin with Patrick Lefevre from Dartmouth Park CAAC and Caroline Hill from KTNF.

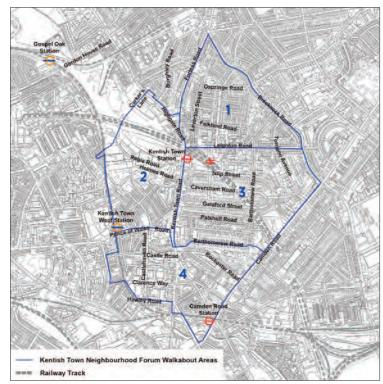
Later consultations continued between changing committee chairs Peter French, Ben Castell, Ellen

Gates, Kay Hughes and to date Ellen Gates again. Consultations are ongoing.

On 8 October 2012 and 6 September 2014 KTNF met with DPNF at Murphy's Yard to discuss Industrial Area matters with Paul Brosnahan and other Murphy directors.

An MoU was signed between KTNF and DPNF on 27 August 2013. This can be seen in Appendix 4.

WEEKEND OF WALKABOUTS IN KENTISH TOWN 21 AND 22 APRIL 2012



 Walkabout areas map 21/22 April 2012

KTNF organized a weekend of walkabouts covering the entire Neighbourhood Forum Area (as it was then) on 21 and 22 April 2012. The aim was to get to know our neighbourhood, our neighbours and businesses, and to hear how people would like to see their area develop.

The KTNF Area was divided into four, and the walk in each area was repeated twice on each day of the weekend. The timings of walks were 10-12 in the mornings and 2-4 in the afternoons. The idea was that anyone and everyone in the Area could go on all four walks during the weekend and that, as a result of these walks and the input from participants, KTNF would develop ideas for our Neighbourhood Plan.

There was a leader for all the walks and each group of four leaders went on trial walks beforehand. Leaders were committee members, advisors and local people.

The weekend was a success with 70 people taking part. The sun shone even though the weather forecast had been dreadful. We took down details of possible development areas, infill sites, heritage buildings, open spaces, playgrounds and shopping streets.

For details of the walking guidance criteria and the Walkabout records, see Appendix 5.

KENTISH TOWN A WEEKEND OF **KENTISH TOWN** WALKABOUTS

Saturday April 21 & Sunday April 22

Organised by local people for people who live or work in Kentish Town

Get to know your neighbourhood better and help to work out a Neighbourhood Plan for Kentish Town

Come along and join the walks around Kentish Town from 10 am - 4 pm each day. It's free and fun. You can walk up to 4 different routes throughout the weekend. Each walk will take 2 hours – 10-12 am each morning, 2-4 pm each after You will have a leader to guide you.

To book free places on the walks contact Kentish Town Neighbourhood Forum Co email chdesign met.com or phone 020 7485 2577









SPECIAL GENERAL MEETING 23 APRIL 2012 Kentish Town Community Centre, Busby Place

The Special General Meeting was held primarily to discuss the inclusion of north Kentish Town into the KTNF Area and thereby the enlargement of the Area. 56 people attended the meeting. Representatives of 12 local groups, one councillor and one police representative were present.

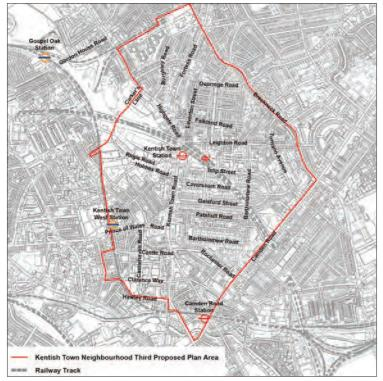
A vote was held and 26 current members of KTNF voted in favour of the inclusion of north Kentish Town; there were no votes against and no abstentions.

Mary Cane of north Kentish Town was co-opted onto the committee.

The SGM voted in favour of the amended Constitution.

Two members of the Prince's Foundation made a presentation. Previously the KTNF committee had approached the Foundation to ask for help with facilitating community engagements and with progressing the KTNF Neighbourhood Plan. The meeting voted in favour of accepting the Prince's Foundation proposal.

For the Minutes of the meeting, including a list of attendees and Action Points, see Appendix 6.



Third proposed boundary of the KTNF Plan Area approved by majority vote at the **KTNF Special General** Meeting on 23 April 2012

KTNF STALL AT ALMA STREET FAIR 27 MAY 2012

KTNF had a stand at the annual at the very successful Alma Street Fair attended by hundreds of local people.

We decorated the stall with screen-printed balloons and bunting.

On the stall we displayed KTNF information leaflets and signing up sheets. Our stall publicised the Neighbourhood Plan and gathered comments from people about how they would like to see Kentish Town develop. We also signed up 32 new members.







▲ Members of the Forum preparing the KTNF stand at the Alma Street Fair 2012; the board with ideas; screen-printed balloons

A WEEK OF STREET ENGAGEMENTS 27 JUNE - 3 JULY 2012 All over Kentish Town

Over seven days in June and July, 23 local people, including committee members, members of the Forum and a ward councillor, spent three to six hours a day in the week and eight hours a day at the weekend asking hundreds of local people, in the street, playgrounds, pubs, churches, the industry area and shops, how they would like to see Kentish Town develop.

We were facilitated by an enthusiatic Forum Advisor, experienced in street engagement, who produced a huge blackboard onto which passers-by attached their aspirations for Kentish Town. Our screen-printed balloons decorated the stand and encouraged people to stop and talk to us.

We had placed an advertisement in the Camden New Journal and during the street engagements we handed out "business cards", advertising the two days of public planning workshops at the Planning Event that followed.

We handed out "My Wish for Kentish Town" cards and asked people to write on them and post them into a box in the Post Office.

When we went into shops we took smaller blackboards. Shop keepers wrote down their ideas

and we photographed the boards. We took similar boards into playgrounds and asked parents what they wanted to see in Kentish Town.


A set of central themes that matter to people emerged during the engagement week. They are as follows (in no particular order):

- Town Square / meeting place
- Improve the High Street as a place to shop and gather
- Maintain and improve the diversity of its shops and facilities
- Improve access to and provision of high quality green space
- Work to improve the environment and provide spaces for creative / artistic pursuits, activities and social interaction
- Improve facilities for residents of all ages and provide places where all can mix
- Enhance travel experience around Kentish Town for pedestrians and cyclists.

On the last day we assembled all our photographs and the aspirations and wishes of the community and we put an exhibition together to show at the Planning Event starting that evening.



▲ Clockwise: the advertisement printed in the Camden New Journal; the business card; the wish card; one of the blackboards covered with comments written by the community; comments left on the wall of an empty building including a grammatical correction graffiti.



A NEW PLAN FOR













▲ Street engagements with the community and ideas from a shopkeeper (sort out cyclists going through red lights; more loading bays / time for businesses; more non-food shops e.g. clothing) and a parent in a playground (more community centres; more social housing).







THREE-DAY COMMUNITY PLANNING EVENT ORGANISED BY KTNF WITH THE PRINCE'S FOUNDATION 3 – 5 JULY 2012 Attended by stakeholders and the local community St Luke's, Oseney Crescent, Kentish Town

From 3 to 5 July we ran a series of community planning events in conjunction with the Prince's Foundation. We held two public sessions and one stakeholder workshop at St Luke's in Oseney Crescent.

The first public session on 3 July was attended by over 80 people. Around the Church we had displayed the results of the week-long engagement we had undertaken around Kentish Town Road. This included the wish cards and the sticky notes with ideas from people about what would most improve Kentish Town and what they would like to see in Kentish Town. During the evening people were asked to identify the places they most liked and least liked in Kentish Town on a large map and the three things/areas most in need of improvement in Kentish Town.

On 4 July we held a Stakeholder Day attended by around 50 people including Camden Council Officers, local Councillors, owners of businesses in Kentish Town, landowners, Transition Kentish Town, the Somali Youth Development Resource Centre, the Safer Neighbourhoods Police Team and representatives from London Underground and Transport for London. In groups we looked at identifying key issues and priorities in areas such as transport, community services/facilities, green/public



▲ Poster for the Kentish Town Community Planning Event



▲ Stakeholder Day – working out strategies for housing and community facilities




▲ First Public Session – adding an idea to the Wish Cards

spaces, planning, housing and historic buildings and economic development.

During the day of 5 July planners from the Prince's Foundation and representatives from the KTNF Committee worked to summarise all the work undertaken and put it together into a presentation highlighting some possible proposals to take forward.

The second public session on the evening of 5 July, attended by over 60 people, focused on



▲ Internal Design Workshop – A sketch of a concept for Kentish Town Square

WEEKEND OF WALKABOUTS IN NORTH KENTISH TOWN 6 – 7 OCTOBER 2012

Mary Cane, Karen Dorn, Gill Green, Gill Jacobs and Belinda and Mark Wakefield led on sections of the walk. Below is a summary of Mary Cane's description of the walk:

"Over fifty walkers joined the Kentish Town Neighbourhood Forum's North Kentish Town Walkabout in delightful autumn sunshine on October 6th and 7th. For one walker's view of the walk go to http://www.andrewwhitehead.net/1/post/2012/10/n orth-kentish-town-walkabout.html.

The Ingestre Road Estate has been subject to a few proposals by the London Borough of Camden over the It was a pleasure to welcome so many interested years including turning underused garages into light Kentish Towners – perhaps curious after the Kentish industrial units and, more recently under the Council's Towner Blog described the area as "bucolic". Community Investment Programme, redevelopment of Thanks especially to Mark and Belinda Wakefield, the elderly people's home and the community centre. All these proposals have been rejected totally by the Tenants and Residents Association.

Karen Dorn, Gill Green, Gill Jacobs and tailor to the stars, Chris Ruocco, who turned out especially for walkers even on Sunday when his shop was shut,

CONSULTATIONS 2011-2012


presenting the outputs of all the engagement based on the priority areas identified by everyone who had attended the events.

For the Programme of Events see Appendix 7. Later, the Prince's Foundation collated all the information and feedback and produced a report for KTNF. The report can be seen on the KTNF website: http://ktnf.org/princes-foundation-report-kentishtown-makes-plans/

and to KTNF committee members for their support.

On our walks we saw development sites in several areas: at the lower end of College Lane backing onto gardens in Evangelist Road; on the empty triangular site on the lower end of Lady Somerset Road; the site of the former Railway Club between College Lane and Little Green Street. For more information about this site go to http://www.littlegreenstreet.com/

Ingestre Road leads to a railway footbridge much





▲ ► Poster / leaflet



used by Dartmouth Park residents heading for Tufnell Park Station, La Swap students, and North Kentish Towners walking to the Heath. The bridge is in a lamentable state of repair.

Another planning issue in this part of Kentish Town is redevelopment of industrial or light industrial premises where there is a presumption by developers to build high density flats or houses in difficult to access spaces close to existing dwellings.

Of special concern to residents is that these developments overlook gardens and existing houses. The development of back gardens in corner properties converted into flats has been resisted in some places and not in others. The loss of amenity and overdevelopment where this has occurred means that we should be asking Camden for clearer policy on this.

The refurbishment of the shops in Fortess Road



has led to a more flourishing shopping street cream shop in addition to our Somali bakers. including a well stocked greengrocers long needed in Everyone objected to the wasted boarded up the area, a friendly stationers and a fabulous ice ground floor of the flats on the Tally Ho site."

KTNF MEETING ON MURPHY SITE 8.10.2012 attended by Paul Brosnahan and John Stack, Directors of Murphy Group and members of KTNF and Dartmouth Park Neighbourhood Forum

KTNF organised a meeting with diectors of the Forum to the meeting and several attended. Murphy group on 8 October 2012 to discuss the As a result of this meeting, Paul Brosnahan possible future development of the Murphy Site. We director of Murphy's Group, sent KTNF a letter on invited members of Dartmouth Park Neighbourhood 23 October 2012 (see Appendix 8).

CAMDEN'S STATUTORY SIX WEEK CONSULTATION ON **KTNF'S FORUM AND AREA APPLICATION FROM 8.11.2012**

As a result of the consultation (see Appendix 9), the Wharf and / or Camden Town, with the boundary at emerging North Camden Town Neighbourhood Hawlev Road. Consultation between KTNF and NCTNF began on Forum (NCTNF) and a local ward councillor objected to the proposed 100m dog-leg projection south along 13 November 2012. Later on there were further the Kentish Town Road carriageway. It was thought objections to KTNF's proposed Area from NCTNF and to be not a logical part of the Kentish Town footprint ward councillors. Discussions continued into the New and should be left to the prerogative of Hawley Year and beyond.



MAKING DAY 12.01.13 STREET ENGAGEMENTS IN THE KTNF AREA 18 / 19.01.2013

On 12 January 2013 members of the KTNF committee, a KTNF advisor and members of the wider KTNF group gathered in the Grafton pub to make materials for the street engagements.

A few days later we spent two days talking to shopkeepers in Kentish Town because we realised

that outside the main shopping area more engagement was needed. We asked them for their "Three best ideas to improve the area".

On 18 January 2013 we covered the shopping area of Brecknock Road. We were not daunted by the snow and we spoke to shopkeepers who were,

Making Day



Rit und inde inde



Fortess Road south:
1. More trees along Fortess Road;
2. More parking bays; 3. More cashpoints



▲ Fortess Road south: 1. Fighting Crime; 2. Create jobs; 3. Youth clubs, Community centre

in the main, strongly in favour of support from KTNF.

During the morning of 19 January 2013 we covered the southern end of Fortess Road and the northern end of Kentish Town Road, and again met and spoke to many shopkeepers, informing them about the Plan and listening to their ideas.

In the afternoon of 19 January we covered the southern end of Kentish Town Road and again shopkeepers were very keen to talk with us and express their ideas some of which were useful in the development of the Plan.



▲ Kentish Town Road north: 1. Cycle Lanes; 2. Parking free for residents; 3. Ban betting shops from residential areas



▲ Kentish Town Road north: 1. Cleaning the street; 2. Crime; 3. Help for small businesses



▲ Kentish Town Road north: 1. More street bins with ashtrays; 2. More bicycle parking in Kentish Town Road; 3. More police on foot



▲ The intrepid KTNF team with Post Office Brecknock Road ideas: 1. People's manners should be improved; 2. Parking



Kentish Town Road north: 1. More security / policing;
Better food shops and caribbean food in KT Road;
Parking for clients



▲ Kentish Town Road north: 1. More parking in KT Road; 2. Improve 'look' of bottom end of KT Road – spend money; 3. More open shop fronts

WORKSHOP AND PUBLIC MEETING WITH ANNUAL GENERAL MEETING ORGANISED BY KTNF WITH THE PRINCE'S FOUNDATION AT ST. LUKE'S. OSENEY CRESCENT 31.01.2013 attended by stakeholders and local community

KTNF had, over the recent months, carried out further work focused on drafting planning policies, proposals and community actions to be included in the Neighbourhood Plan. This event was aimed at refining, adding to and prioritising those policies, proposals and actions.

During our street engagements we handed out 'business cards' advertising the event, we put up posters and we emailed invitations to our 300 signed up KTNF members and to key stakeholders.

In order for us to open up the discussion to a wider audience, KTNF and The Prince's Foundation facilitated a morning workshop followed by lunch for key stakeholders from the locality and further afield, a public session in the afternoon of 31 January followed by an evening session for everybody. The latter included Kentish Town Neighbourhood Forum's AGM and a presentation by the Prince's Foundation followed by a further interactive session. These events provided an opportunity for the wider community to engage in the plan development process and give their views on the emerging policies and proposals.

33 Stakeholders accepted the invitation (For the list of stakeholders and agenda see Appendix 10). There were 120 attendees throughout the day and 62 people attended the AGM.

Two new committee members were elected: Hilary Barnes and Lindsev Purchall. Committee members who stood again and we re-elected were: Mary Cane, Celia Goreham, Henry Herzberg, Caroline Hill (Chair), Derek Jarman, David Jockelson, Jon March, Wendy Munro, John Nicholson (Secretary), Paul Seviour, Tom Tabori.

At the next committee meeting the following officers were elected by the committee unanimously: Chair: Caroline Hill, proposed by David Johnson, seconded by Wendy Munro

Vice-Chair: Henry Herzberg, proposed by Caroline Hill, seconded by Hilary Barnes

Treasurer: Paul Seviour, proposed by Caroline Hill, seconded by Wendy Munro

Secretary: John Nicholson, proposed by Wendy Munro, seconded by David Jockelson (Neerja Vashista was co-opted onto the committee 25.04.2013).



▲ Poster for the KTNF Neighbourhood Planning event and AGM











CONSULTATIONS 2013-2015

▲ Left and right, group workshop sessions for stakeholders Theme-based boards for the public session

Kentish Town Neighbourhood Forum AGM

ASSET-MAPPING NEIGHBOURHOOD PLAN WORKSHOP CREATIVE CITIZENS WITH KTNF AND LOCAL COMMUNITY 21.02.13 at 7pm – the Grafton 20 Prince of Wales Road NW5 3LG Transferred to Kentish Town Baths Meeting Room

Creative Citizens was a research project funded by the Arts and Humanities Research Council (AHRC) and the Engineering and Physical Sciences Research Council (EPSRC) under the Connected Communities and the Digital Economy programmes respectively. The project ran from June 2012 to November 2014.

The research question was:

How does creative citizenship generate value for communities within a changing media landscape and how can this pursuit of value be intensified, propagated and sustained?

The role of the RCA Helen Hamlyn Centre for Design

The RCA Helen Hamlyn Centre for Design was working with the Open University to explore the potential for new media to engage more people in community-led projects and generate value and creative engagement. Social media and web tools could offer new opportunities for community-led projects, e.g., reaching an audience that is more representative of the community. Currently there is little research to show whether these technologies actually help.

The RCA and the OU each worked with 2-3 community-led design projects as Community Partners to co-design and test new ideas for media that could bring more value to their projects. These were seen as ways to improve communication, collaboration or creativity.

The role of Kentish Town Neighbourhood Forum as Community Partner

Creative Citizens worked with KTNF over the period of a year beginning January 2013 and finishing February 2014. Their work with community partners (Kentish Town Neighbourhood Forum being one) aimed to answer the following research questions: 1) How can media generate creative engagement in community-led design in a way which raises the potential of creative citizenship?

2) What is the value (community assets) generated from the use of new media in community-led design and how can we capture it?

3) How can physical and digital media be used to assist the development and sustainability of peer-to-peer community led design support networks?

Asset Mapping – mapping the project's assets e.g. networks and resources

Asset mapping is a way of visually representing an individual's or a community's assets and it was used at the beginning and end of the year as a way of understanding what value has been generated by the use of new media in the project. Assets can be anything from people, spaces, community services, to cultural organisations. Various methods were used to capture these assets depending on what KTNF thought would work best for the Kentish Town Neighbourhood Forum community. These included individual interviews, on-line questionnaires and group workshops.

The asset map was an important starting point for the next stage, where co-design activities were organised to develop ideas for physical and digital media communications that were to be implemented.

Invitation to Asset Mapping Workshop 21 February

KTNF invited a selected group of about 20 people to a two hour asset mapping workshop with Creative Citizens/Royal College of Art on 21 February. The people we invited all had specific skills, knowledge and / or useful contacts:

Celia Goreham – helps to run local Conservation Area Advisory Committee

Tom Allen – member of Transition Kentish Town Sgt Peter Ryan – Neighbourhood Police Sergeant Alan Morris – architect

Wendy Sinclair – owner of local restaurant Angela Koch – professional facilitator for process management advice and in-house training Caroline Hill – book designer and chair of Kentish

Town Neighbourhood Forum and KTRA Alun Rhydderch – Collège Français Bilingue de Londres Trustee

Hilary Barnes – knowledgeable about estates and youth groups

Richard Burton – architect

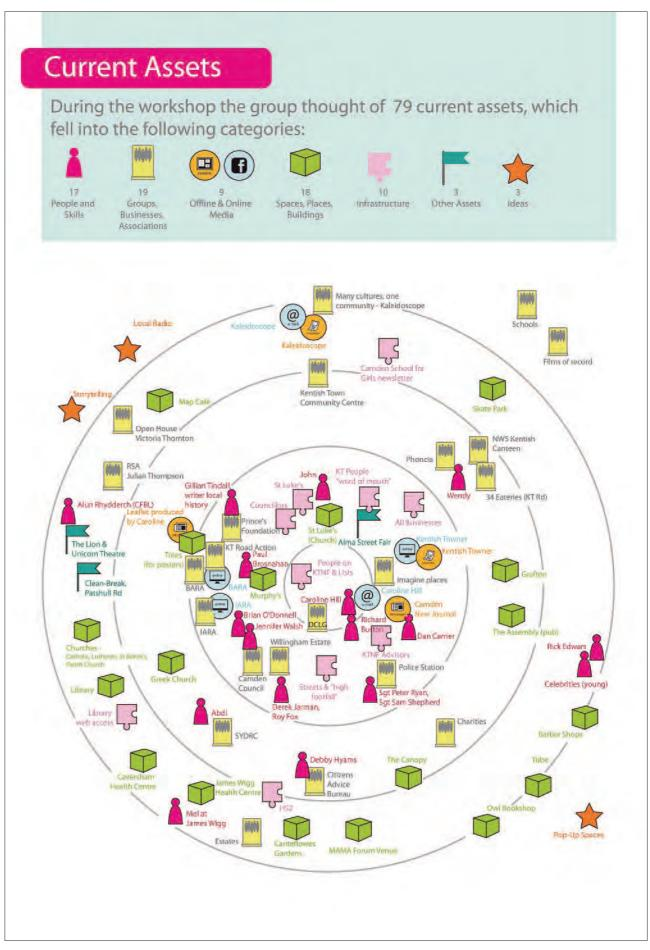
Cathy Crawford – Chair of Trustees Kentish Town Community Centre plus 16 year old user of service plus a member of KTCC staff.

Abdi Kadir Ahmed – Senior Youth Worker, Somali Youth Development Resource Centre plus young

users (possibly two) of the Centre Wendy Munro – represents Elders in KT

Jon March – Vicar of St Luke's, KT

Mary Clemmy – international literary agent



▲ One of the asset mapping exercises carried out by the Kentish Town community at the Creative Citizens Workshop on 21 February 2013

MoU BETWEEN KTNF AND NORTH CAMDEN NEIGHBOURHOOD FORUM Signed 27.03.2013 and revised boundary agreed.

KENTISH TOWN NEIGHBOURHOOD AREA AND KENTISH TOWN NEIGHBOURHOOD FORUM OFFICIALLY DESIGNATED at an L. B. Camden Cabinet Meeting on 10.04.2013

On 27 March 2013 an MoU was signed between KTNF and North Camden Neighbourhood Forum to agree "the short-term issue of boundary overlap". For a copy of the MoU see Appendix 11. To date NCTNF's boundary has not been applied for or designated.

Following the signing of the MoU, on 10 April 2012, Kentish Town Neighbourhood Area and Kentish Town Neighbourhood Forum were officially designated at an L. B. Camden Cabinet Meeting, For details of the designations see Appendix 12.

IDEAS EVENING CREATIVE CITIZENS WITH KTNF AND COMMUNITY Kentish Town Health Centre 23.04.2013

Creative Citizens and KTNF ran an Ideas Evening for around 20 people on 23 April 2013 from 7.00 -8:30pm at the Kentish Town Health Centre, 2 Bartholomew Road. There were short activities planned, food and drink, a raffle prize and a chance to meet other Kentish Towners.

The evening was for people who were familiar with Kentish Town Neighbourhood Forum and, more importantly, for those who knew very little about it.

Each attendee from Kentish Town Neighbourhood Forum Committee brought one or two guests who were not familiar with KTNF or the Neighbourhood Plan. We invited people new to KTNF because we wanted to know more about their experiences of living in Kentish Town – what they like about their area; what they want to change or keep the same; when and where they find out about 5. Kentish Town Street Viewer local news.

During the evening mini challenges were set to see how KTNF could appeal to different people in Kentish Town. We were also brainstormed for ideas about how to engage new people using online media.

One exercise was a 'speed-dating activity' in which half the attendees moved round and half stayed sitting to discuss ideas in a short space of time. This time-pressured exercise encouraged 'blue sky' ideas. Lots of different views arose, sometimes conflicting and it was not boring or repetitive.

Following the Ideas Evening, there were a number of meetings and email discussions involving members of the KTNF committee and Creative Citizens. What emerged was a list of eight ideas for digital tools that could be developed to engage

people in Kentish Town. The aim of this was to focus in on the ideas / topics that were liked best, and to rule others out. The next stage was to be concept development before Creative Citizens got on with the business of making things.

THE LIST OF IDEAS:

- 1. Beer Mats Game
- 2. Street Champions
- 3. Online Neighbourhood Plan
- 4. Local Online Forum
- 6. Kentish Town City Dashboard
- 7. Social Media Community-Pro "How to" Guides
- 8. Treasure Hunt

These ideas, some of which are illustrated on the next two pages, were discussed by the KTNF committee. We came down in favour of Beer Mats - but stand alone ones Street Champions Online Neighbourhood Plan, combined with Kentish Town Street Viewer Treasure Hunt, possibly combined with the referendum.

Beer Mats Game

The Beer Mats Game is a way to arouse people's curiosity about KTNF and increase the number of people who are aware of the project.

The idea is to distribute a number of different beer mats in Kentish Town pubs. Each beer mat is part of a pair. Each pair when put together reveals a task, story or message that would otherwise be incomprehensible

The content of the mat pairs will tell the customer something about KTNF and the project, or unusual facts and trivia about the neighbourhood, including the message to join the Forum, via email, text or online.

By splitting messages into halves, we are hoping to grab people's attention and increase the likelihood of them acting on the message. In the spirit of collaboration and participation, customers may even have to ask other people for the other half, encouraging interaction

Thre are already a large number of personalised and game-based beer mats, and pubs provide a relaxed and easy environment to play, interact and find out about the Forum in a non-intrusive way.



Street Champions

Street Champions is a way to attract, organise and encourage KTNF members to spread the word about the forum and neighbourhood plan

Members would be invited via email to become street champions. They could sign up on the Street Champions website, which would show a map of all the streets within KTNF's boundary. Streets that have a champion are shown in one colour and available streets in another. The user selects the street(s) that they wish to represent.


The website would give suggestions for how to reach their street's residents. Street champions might speak to residents, leaflet each house, display a poster in their window or on trees or lampposts The website provides leaflets and posters to print at home, or to order from KTNF.

The aim of Street Champions is to ask residents to sign-up to KTNF by giving their name, email and street, either by hand (to the street champion), or online. A leaderboard would show which street has the most members, and who is the greatest street champion of all!

Once established, the Street Champions network could be called on to spread the word about KTNF meetings and consultations, for street events or during the campaign period for the referendum.

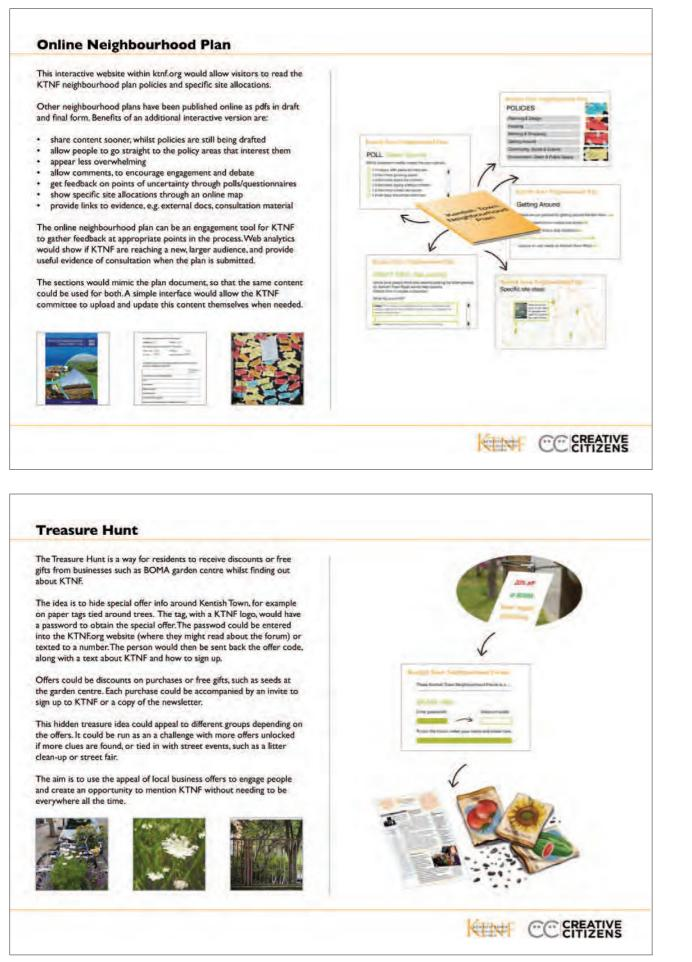


▲ Beer Mats game and Street Champions – ideas developed by Creative Citizens for KTNF









▲ Online Neighbourhood Forum and Treasure Hunt – ideas developed by Creative Citizens for KTNF

ALERTI 187 Kentish Town Road KENTISH TOWN Pizza Express has gone and the NEIGHBOURHOOD building is boarded up. We're FORUM keeping a close eye on what the developere will do next. NEWSLETTER JUNE-JULY 2013 Property Residents will vote on vision for future Forum of Kentish Town Town Neighbourhood Forum ("KTNF") and its Area under the Localism Act 2011. With support from Camden Council officers Ed AGREEMENTS WITH Watson and Jennifer Walsh the motion was passed unanimously by ADJACENT Cabinet. Councillor Phil Jones, one of our local Councillors, also NEIGHBOURHOOD spoke in support and very nicely paid tribute to the hard work of FORUMS local residents. In a nutshell, KTNF is now a legally designated Neighbourhood KTNF HAS BEEN Forum and the Area within our boundary legally recognised (you WORKING AND can see the map by clicking on "About Us" and "Neighbourhood CONSULTING WITH Forum Area" on the website at www.ktnf.org) OTHER GROUPS THAT We would like to thank everyone who has worked so hard for this ARE SETTING UP THEIR result. It is quite an achievement but now the really hard work OWN NEIGHBOURHOOD begins with developing and writing the Neighbourhood Plan. FORUMS ON THE Once drafted (and following further consultation with residents, BOUNDARIES OF OUR with Camden and consideration by an independent inspector) the AREA, THESE ARE THE Neighbourhood Plan will have to be approved by at least 50% of EMERGING residents at a referendum. It will then become a legal document DARTMOUTH PARK which means that all development in the Neighbourhood Forum NEIGHBOURHOOD Area will have to comply with the Neighbourhood Plan. FORUM ("DPNE") AND NORTH CAMDEN TOWN NEIGHBOURHOOD FORUM ("NCTNF"). OTHER RECENT KTNF WORK WE HAVE SIGNED A KTNF has been very busy since it was MEMORANDUM OF UNDERSTANDING formed and we can report just some of the ("MOU") WITH NCTNF work we have been involved in: AND HAVE DRAWN UP Street engagements in and around AN MOU WITH DPNF. Kentish Town Road, Fortess Road and THESE MEMORANDUMS OF UNDERSTANDING Brecknock Road as part of our ongoing SET OUT HOW WE WILL consultation with people who live and WORK TOGETHER FOR work in Kentish Town. THE MUTUAL BENEFIT Working with Kentish Town Road Action to get a OF OUR AREAS. new bridge built from the Capital Connect train platforms to the canopy For any comments/feedback area on Kentish Town Road giving direct exit for passengers when the email: main entrance is closed at night. This will avoid the need to use secretaryatktnf@yahoo.co.uk website: www.ktnf.org Frideswide Place at the rear of the library. Challenging inappropriate development planning applications and putting forward alternative proposals for significant projects such as the proposed redevelopment of the Gloucester Arms site in Leighton Road.

▲ KTNF Newsletter sent out June 2013 to all signed-up Forum members and posted on the website. The newsletter was also displayed and handed out at the Alma Street Fair in June.

CONSULTATIONS 2013-2015



Legal Recognition and **Designation of Kentish** Town Neighbourhood

As you may have seen recently in the Camden New Journal, Camden Council met on the evening of 10 April to consider a report asking it to approve the designation of Kentish

SPREADING THE WORD In conjunction with the Helen Hamlyn Centre for Deelgn at the Royal College of Art we are engaged in a Greative Citizens project to look at how we consult and engage with people who live or work in our Area and how we can improve the way we communicate and opread the word about the work of KTNF and the Neighbourhood Plan.

THE NEIGHBOURHOOD PLAN

The Forum committee is bringing together all of the results from the consultations we have carried out so far and is using this information to start drafting the Neighbourhood Plan.

We have set up working groups to do this work, covering:

- Planning & Design
- Housing
- Working & Shopping
- **Getting Around**
- Community, Social & Culture
- Environment, Green & Public Space



Some of the members of Kentish Town Neighbourhood Forum committee. From left: Hilary Barnes, Neerja Vasishta, Wendy Munro, Caroline Hill, John Nicholson and Celia Goreham.

SIX WORKING PARTIES SET UP TO WORK ON DRAFT POLICY AREAS June 2013 – January 2014

At the end of April 2013 the KTNF Committee met to discuss the setting up of six working parties to push forward the development of policies in the Neighbourhood Plan.

The following are the six working parties we decided on. As time went on definitions for each group were amended and refined:

1. Working & Shopping

Including:

- Re-development of existing employment space
- Appropriate mix of work space
- Affordability of shops and premises

• Change of use policies in retail areas outside the Town Centre

2. Planning & Design

- Including:
- Design policy
- Heritage what we want to preserve, character, listing
- Conservation areas/boundaries impact of development
- Height of development of new buildings
- Basements
- Gardens

3. Housing

Including:

- Type HMOs, students, sheltered, disabled, keyworker
- New build
- Conversion policy
- Affordable housing/percentages

- Minimum room sizes
- Density
- Design/energy efficient
- Ownership

4. Getting Around

Including:

Improvements linked to any new developments
Access issues

5. Green & Open Space

Including:

- Protect and enhance existing green and public
- spaces
- Trees/flower beds
- Wildlife/biodiversity

6 Community, Social & Culture Includina:

- Preserving and enhancing existing community,
- social and cultural facilities
- Pubs protection
- Improved signage

We decided to involve people in the wider community by emailing the larger signed-up Forum group (now numbering nearly 300) and the group of Forum Advisors, inviting them to join the working parties.

The working parties, consisting of between four and twelve people, began meeting in June 2013, and thereafter every one or two months for eight months. Members of the groups included local residents, local business people, KTNF committee members and Forum Advisors. KTNF ran a stall at Alma Street Fair on 23 June 2013. The stall looked different this year. The weather forecast was quite threatening so it was necessary to buy a small marquee. We ordered a large Kentish Town Neighbourhood banner and we displayed photographs of possible Assets of



▲ KTNF's stall at Alma Street Fair 23 June 2013

CONSULTATIONS 2013-2015

KTNF STALL AT ALMA STREET FAIR 23.06.2013

Community Value. On the stall we gave away the KTNF June newsletters and we talked to many people who expressed an interest in the Forum. We had forms for people to sign if they wanted to join up as signed-up members of the KTNF Forum. We were very pleased when 60 people joined the mailing list.

NEIGHBOURHOOD PLANNING INTERNAL WORKSHOP for KTNF advisors and committee at Kentish Town Community Centre 19.10.2013

To further develop the Neighbourhood Plan, KTNF ran a workshop on 19 October 2013. The workshop invitations were limited to KTNF committee members and Forum Advisors. We placed information tables around the room for the six working parties so that we could all see what each working party had been working on in the preceding months. A spokesman from each group then led a discussion for each working party. Afterwards attendees moved around the room to discuss policies in more depth.



Some of the attendees listening to a presentation at the 19 October 2013 internal workshop.







▲ KTNF committee members and advisors discussing policy details in groups at the workshop on 19 October 2013.

KTNF NEIGHBOURHOOD PLAN EXHIBITION AND PUBLIC MEETING St Benet's Church, Lupton Street 07.12.2013

From September 2013 the KTNF Committee was planning for our big exhibition and public meeting in December. We designed and organised printing of 10,000 leaflets and posters. We sent out emails asking for help and 46 local people offered to deliver the leaflets to every home and business in the KT Forum Area. A team of people put up posters in shop windows and local houses. We were lent seven large stands to display our six draft policy areas. The seventh was for Creative Citizens to show their ideas.

The leafleting was a big undertaking but we were determined to do it because we wanted to spread the word about KTNF now, so no-one could say they had never heard about us. We started delivering leaflets 3-4 weeks before the the exhibition and public meeting.

On 7 December we set up from 10am-12noon. The exhibition opened at 1pm. At 4pm there would be a Q&A session.

130 people attended the event. 107 lived in the area; 36 worked in the area (some of these also lived



CONSULTATIONS 2013-2015

here). In addition there were eight children. As people came in they were asked to place stickers on a big map of the area – green for living in the area; red for working in the area (see overleaf).


Each draft policy stand was manned by members of the relevant working party. There were feedback sheets on each stand and working party members helped visitors by answering questions while they were filling in the feedback sheets.

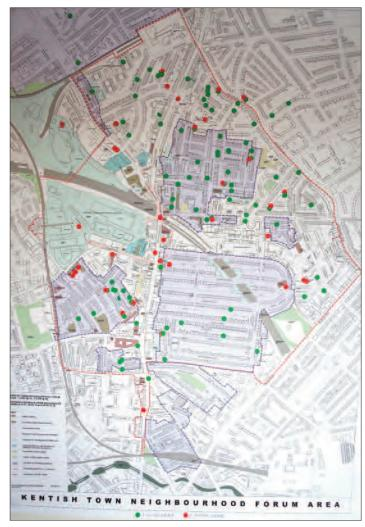
Everybody was enormously interested and engaged in the event. We have tabulated all the feedback responses which can be seen in *Appendix 13*.

The Q&A session was a great success. A team of five replied to questions: Caroline Hill, John Nicholson, David Prout, Biljana Savic; Amy Tyler-Jones. A spot list of questions and answers was written by a KTNF Committee member. It can be seen in *Appendix 13*.

Following this event many of the draft policies presented to the meeting were amended, some altered considerably, and a few dropped.

◄ Front and back of A5 information leaflets delivered to every home and business in the Kentish Town Forum Area. The poster was the same as the front of the leaflets but A4 size.






▲ Living / working map of attendees at the KTNF Neighbourhood Plan Exhibition and Public Meeting 7 December 2013. Green for living in the area; red for working in the area.



▲ The Planning & Design stand



▲ The Housing display board



▲ The Working & Shopping display board **GETTING AROUND** A Bas 1

▲ The Getting Around display board



▲ Local people gather on 7 December to discuss the Neighbourhood Plan and to have something to eat and drink



▲ The Community, Social and Culture stand



▲ The Creative Citizens display board

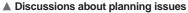
▲ The Green & Open Spaces display board



▲ Attendees filling in feedback sheets

33







▲ Attendees filling in feedback sheets



▲ Considering the Online Neighbourhood Plan



▲ Discussions about planning issues



▲ Attendees listen to and join in with the Question and Answer session on 7 December 2013

KTNF ANNUAL GENERAL MEETING AND PUBLIC MEETING 23.01.2014 Kentish Town Community Centre, 17 Busby Place

KTNF held its third Annual General Meeting on 23 January 2014 at Kentish Town Community Centre. About 60 people attended.

Caroline Hill gave a brief outline of the highlights of KTNF's year. This was followed by the election of the new committee

The floor voted in the new committee. Two members of the committee stood down: Marv Cane and Tom Tabori. All the other members of the present committee stood again and were re-elected: Hilary Barnes, Celia Goreham, Caroline Hill, Henry Herzberg, Derek Jarman, David Jockelson, Jon March, John Nicholson, Lindsey Purchall, Paul Seviour and Neerja Vashista. Two new members were elected: Liz Sheridan and Patrick Bankhead.

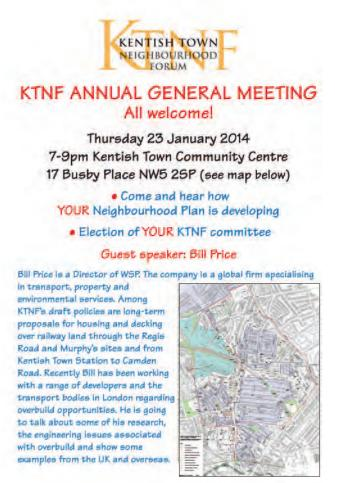
At the next committee meeting the following officers were elected by the committee unanimously: Chair: Caroline Hill

Deputy Chair: Henry Herzberg Treasurer: Paul Seviour

Secretary: John Nicholson

Our AGM speaker this year was Bill Price, a Road. Recently Bill has been working Director of WSP. The company is a global firm with a range of developers and the transport bodies in London regardir specializing in transport, property and environmental overbuild opportunities. He is going services. Bill is a structural engineer who was to talk about some of his research, heavily involved with the design and construction of the engineering issues associated with overbuild and show some The Shard for the last 10 years. More recently he examples from the UK and oversea has been working with a range of developers and the transport bodies in London regarding overbuild opportunities. Bill had very generously agreed to ▲ The leaflet advertising KTNF's Annual General Meeting 2014 give up his time to talk to us about decking was emailed to all 300 signed up members of the Forum. (overbuilding, rafting) over railway lines. This followed a meeting between Bill and Caroline Hill at maintained that developers will be looking at this WSP in November 2013. possibility in the not too distant future.

Bill gave us a very informative talk with slides There followed a rather acrimonious Q&A with showing examples of overbuilding on railway lines. challenging remarks and questions from the floor. Bill He summarized by saying that overbuilding the handled these with equanimity. railway lines from Gospel Oak to Camden Road may At the next committee meeting, following Bill's be difficult but not impossible. At the present time it technical explanation on the practicalities of decking would be very expensive but, as land values rise, it over the Midland Railway cutting, it was agreed that may become more viable. He advised that we should the Neighbourhood Plan must include proposals for include a policy in our Plan outlining what we would decking over, in order to avoid the future possibility like to see in a development so that if, in the future, a that a developer may come forward with proposals to developer comes along with proposals, some do this and there be no control set down to govern guidelines would be laid out in our Plan. Bill this eventuality.



CREATIVE CITIZENS' ONLINE INTERACTIVE NEIGHBOURHOOD PLAN: Live on the KTNF website from 24.03.2014 **BEERMATS DESIGN AND DISTRIBUTION APRIL 2014**

As a result of the Creative Citizens Ideas Meetings and Workshops, and after meetings between Creative Citizens and KTNF working party representatives, the concensus was that the two ideas that would be worked on were the Online Neighbourhood Plan and Beermats.

From early 2014 the Online Interactive Neighbourhood Plan created by Creative Citizens and Stickyworld with KTNF was live on the KTNF website. The link to the Online Plan is: http://ktnf.org/explore-onlineversion-neighbourhood-plan/

All the comments that were made in 2014 have been tabulated and can be seen in Appendix 14. These comments have been very useful in the formation of the Neighbourhood Plan. There was a follow-up meeting with Creative Citizens on 03.07.15.

Creative Citizens worked out a plan for the Online Neighbourhood Plan after meetings with KTNF:

Proposed 4 'ROOMS' for KTNF (notes by Creative Citizens)

- 1. Ideas for site specific projects for Kentish Town
- 2. Design principles for Kentish Town 3. Ideas for how to improve facilities in Kentish Town
- 4. Neighbourhood Nodes: valued places in Kentish Town

1. Ideas for site specific projects for Kentish Town

What is this room for? We have lots of ideas for site specific proposals that we would like to include in our nieghbourhood plan. **Question:** Do you use these places? Do you have ideas of how they could be improved? Click on the map to find out more about each one and leave your feedback.

1.1 Frideswide Place.

Question: Frideswide Place is behind Kentish Town station, just off Islip St. It is owned by the council and one day will be developed. What would you like to see here? Which of these other Mews would you prefer Frideswide Place to look like? What scale do you think the development should be? 2 storeys? 3 storeys? 5 storeys? **Images:** Photograph(s) of how it is now, and photos of 'Camden Mews'

elsewhere as a comparison. SP2 (Design proposal) **1.2 Kentish Town Square**

Question: What would you like to see in Kentish Town Square? **Images:** Photo of the canopy area as it is now. Photo of sketch done by Prince's Foundation of what it might be. (Design proposal)

1.3. Protecting shops in Fortess Road and west side of Brecknock Road

Question: Do you use the shops on Fortess Road and west side of Brecknock Road? There is a risk that they could become non-retail, e.g. betting shops or estate agents. Do you think that the shops in Fortess Road and the west side of Brecknock Road needs help? And if so, how? Image: Map of Fortess Road and west side of Brecknock Road where shops are currently. Probably with the areas highlighted using hotspot. (Shopping & Working proposal) 1.4. Camden Community Law Centre (2 Prince of Wales Road) **Question:** This magnificent building has potential for lots of uses in the future (e.g. theatre). What would you like to see it become? What groups do you think could use it? Would you like to see additional use as: a. Housing? b. Offices? Images: Photos of the building at present, including close-up of turret. (Shopping & Working proposal)

1.5. Kentish Town Industrial Area Intro: Our proposal for the future of the Regis Road site and Murphy site. if they are ever to be redeveloped, is mixed use development - housing and industry / business. Questions:

i) Regis Road: Do you agree that the same amount of workshops and industrial use should be retained today at ground level with affordable housing above? ii) Murphy Site: Do you agree that this should be a mixed development incorporating residential and industrial use with a degree of landscaping? iii) What do you think about greater/better access from Arctic Road into the Regis Road site? If this was opened for cycling and pedestrians would you use it? Images: Map of Regis Road Industrial Area (south of railway) and Murphy's Site (north of railway), with hotspot outlined. Alternatively, aerial photos of

the sites. Show adjacent area to west in Dartmouth Park NF, indicating that this is outside of KTNF area, but still affected by proposals. Highlight on the map Arctic street to Regis Road site and Holmes Road to Regis Road site and add photos (Shopping & Working proposal). 1.6. Greening of Kentish Town **Thameslink Station platforms** Question: We are keen to encourage the greening of Kentish Town Station. Would you be happy to see the disused large planters on Kentish Town Station platforms re-established with planting (after the contaminated soil has been replaced)? Can you think of other areas that could benefit

from similar planting? Image / Map (TBC): Use the 'Green spaces' KTNF map showing the line of planters. We require a photo similar to the one of Kilburn Underground station platform re-planted by Transition Kensal to Kilburn: see http://ttkensaltokilburn.ning.com/photo /img-4056?xg_source=activity) (Green & Open Spaces proposal).

1.7. Green Gateways on Kentish Town Road junctions

We have a proposal to enhance the junctions at Islip Street, Caversham Road, Gaisford Street and Patshull Road with additional trees, planting, seating and bicycle parking to provide breathing spaces for people shopping and working on Kentish Town Road. Space could be increased by closing one or two parking bays at each road end and providing business parking further along the roads.

Question: How would you use these green gateways? Is it worth closing one or two parking bays to create these new garden areas close to Kentish Town Road? Can you think of other areas that could benefit from a similar scheme? Image: Gaisford Street rendering to illustrate a proposed green/open space (Green Spaces proposal).

1.8. Creating a community space in Lupton Street

Question: We are considering how the space by the school on Lupton Street might be enhanced by removing the bollards and adding green elements. What suggestions do you have for enhancing the road? Are there other roads/spaces in Kentish Town that could also benefit from a similar scheme?

Image: Photo of Lupton Street. (Green Spaces proposal). 1.9. Kelly Street

Question: Where Kelly Street meets Prince of Wales Road there is an existing public seat in an unusual circular form, with one mature and one new tree. We propose to enhance this space with raised beds and further seating and potentially closing some of the parking spaces to develop the area. Would you use this seating area? Would you support reducing the parking spaces to increase the size of the area? **Image:** Kelly Street with circular bench (Green Spaces proposal).

1.10. Ingestre Road / Churchill **Road Footbridge**

It's inaccessible and unsafe at night etc. **Question:** Have you any ideas of how it could be made more accessible? Image: Pictures of footbridge (Getting Around proposal).

1.11. Decking over the railway lines from Gospel Oak over the Industrial Estate to Highgate Road and from Kentish Town Station to Camden Road – housing and green route Question: What do you think of the idea of decking over these railway lines with housing and a green route above? Images: Photographs of current site, maps, with open invitation to comment (Design proposal).

2. Design principles for Kentish Town What is this room for?

The historic and architectural character of Kentish Town is much loved by local residents. But the Neighbourhood Forum also wants to encourage new development where appropriate. It is important that any development is accepted and welcomed by local people and is inclusive of the needs of local people. That acceptability will to a large extent be determined by the design of new development and extensions and modifications to existing buildings. Question: How do you want Kentish Town to develop in the future and what do you think the priorities should be? Do you know any spaces that have potential for future development? Click on the picture to let us know your thoughts and feedback.

2.1. Favourite Building?

Question: Do you have a favourite building outside the Conservation Areas (purple areas on the map) that you'd like to see protected? Please mark it on the map and leave a comment about why it interests you. Image: Map (Design proposal) 2.2. Small and infill sites

Question: This site is big enough for

a house or more than one house – do you know anywhere similar? Please mark it on the map and comment. **Images:** Example of a derelict infill site and Jon's photo of the garage (SP5) (Design proposal) 2.3. Shop windows in Kentish Town **Question:** Where do you think there are 'ugly' shopfronts, ones that you feel could be more attractive or shops obscured by advertisements so you can't see inside. Please mark them on the map and leave a comment on how you think these could be improved? Images: photos of shop with its window obscured by advertisements so you can't see inside, show a few examples, Tesco paired with Blustons and others suggested. D1 (Design proposal). 2.4. Modern building design. **Question:** Which of these two buildings do you prefer, the modern one or the more traditional one? KTNF would like to encourage modern design where appropriate and in particular where immediate neighbours support it. KTNF supports high quality modern design. Modern design will therefore be welcome where: a) the height and massing of the new development or extension is in keeping with the surrounding area; b) the design is of the highest architectural quality. Images: Photographs of pair(s) of buildings showing 'modern' style and others. Kent Cafe opposite Isip Street School; above McDonalds opposite one of the others. (D2) (Design proposal). 2.5. Retaining offices. Question: Government policy means that lots of offices are being converted into houses, and not being replaced. We think that Kentish Town needs a mix of offices of different sizes-providing employment for both local people and those from further afield. Do you want offices of a mix of sizes to be retained, and not all converted to housing in Kentish Town?

Image: Photograph of Linton House as example (offices at risk) (Shopping & Working proposal). 2.6. Priorities for housing. There is a limited amount of land available in Kentish town. If any does come available, which type of housing do you think we should prioritise? Affordable housing, elders accommodation, key workers, student or rented accommodation? Image: Photo of fire station, section house police station. Add illustration above fire station. (Housing proposal)

3. Ideas for how to improve facilities in Kentish Town

CONSULTATIONS 2013-2015

What is this room for? We want to improve Kentish Town for all sections of the community but particularly the young, the less well off and many older and disabled groups. We want to make it easier to get around the area, increase accessibility to facilities and reduce pollution. Please take a look at the ideas we have here and leave your own comments or ideas. Thank you. 3.1 Bicycle scheme Question: If the bicycle scheme were

to be extended were would be a good place to put them? Please mark on the map places you think these should go. 1: Outside old Pizza Express, 187 Kentish Town Road. 2: Frideswide Place. 3: Prince of Wales Road Swimming Baths.4: Kentish Town West Station Image: Picture of the bicycles and map (Getting around proposal) 3.2. Out of hours use of school facilities.

Question: Would you use school facilities out of hours if they were available to you (e.g. meeting spaces, sports facilities, playground)? Image: Illustration of people in a meeting space, kids in a playground (Community & Culture proposal) 3.3. Public Toilets

Question: Do you think there should be accessible public toilets? Mark on the map where you think these could go. Image: Map, anything else? (Community & Culture proposal)

4. Neighbourhood Nodes: valued places in Kentish Town

Landing page: Picture / illustration with the two following headings which will also act as links to the following sections. 4.1. Convenience stores Question: What's your favourite local corner shop or convenience store? Why? Mark it on the map, and let us know it's name and address? Do you think these shops should be protected and, if so, why? Images: Caroline's photos of corner shops as examples—maybe using camera icons on the map (Shopping & Working proposal) (SP9) 4.2 Outdoor social spaces Question: What outdoor spaces do you (or your neighbours) use as impromptu meeting spaces? Why are these places important? What could make them better? Can you mark on the map the places where you regularly bump into neighbours and stop for a chat (or have noticed that others do)? Image: picture of bench, photo of

space with illustration of bench (Community & Culture proposal)

37

BEERMATS

The beermats were created by Abbie Vikress at the Royal College of Art, briefed by Creative Citizens. Abbie produced some wonderful designs and we settled on a set of beermats which really reflected the atmosphere of Kentish Town.


Abbie also designed a terrific poster which was

displayed in pubs and cafés.

The idea was that people would be encouraged to go onto the KTNF website and look at the Online Neighbourhood Plan.

The beermats were printed by Creative Citizens and then members of the KTNF Committee distributed them to local pubs and cafés.





▲ The KTNF beermats poster in a pub window

WORLD

CUP

BRAZIL 2014

SHOWING HERE

ENGLAND V ITALY SAT 14TH JUNE 2388 ENGLAND V URUGUAY THURS 19TH JUNE 2888 ENGLAND V COSTA RUCA TUES 24TH JUNE 170

MEETING WITH PAUL BROSNAHAN, Director of the Murphy Group AND SHANE McCARTHY

MEETING AT MURPHY'S YARD WITH PAUL BROSNAHAN Members of DPNF also present 06.09.2014

Meetings have taken place to discuss future plans Arctic Road entrance to the Regis Estate, the View for the Industry Area. On 1 June we met with Paul Policy in the Neighbourhood Plan and the Police Brosnahan, Director of the Murphy Group, and Station car park. Shane McCarthy who manages the Regis Road On 6 September members of KTNF and DPNF Estate. We discussed the possible opening up of the were taken on a tour of Murphy's Yard.

KTNF ENGAGEMENT WITH CHILDREN AT ELEANOR PALMER PRIMARY SCHOOL August 2014

In August 2014 two members of KTNF collaborated in a project with a Year 6 (10-11 year olds) class at Eleanor Palmer Primary School, led by their form teacher. The project was to design a lesson on how citizens can make a difference to their local area.

There was a second session when the class conducted a role play as Councillors and debated the relative priorities of six community ideas in the context of a limited budget.



▲ ► Eleanor Palmer students discussing how citizens can make a difference in their local area.

▲ The KTNF beermats poster

CONSULTATIONS 2013-2015

Estate Manager at Asphaltic Developments Ltd, Regis Road 01.06.2014.

The children also contributed a number of comments to the Online Neighbourhood Plan on the KTNF website, as can be seen in Appendix 14. The school reported that the students gained a great deal of enjoyment from the sessions and learned much about town planning issues, the design of shop fronts, and the provision of facilities in the local area.

KTNF would like to extend the collaboration to other schools in the area.









HOW WE ARE GETTING ON WITH THE KTNF NEIGHBOURHOOD **DEVELOPMENT PLAN**

We have been working hard all year on the Kentish Town Neighbourhood Development Plan. Only the **Policy** part of the Plan will be examined later by an Inspector and only the policies will be voted on, eventually, in a "Yes/No" Referendum. So we started with drawing up policies. This is difficult and guite specialist work and we have been helped by advisors from Planning Aid England and independent advisors whom we have employed with our grant money (see Funding box overleaf).

Initially our policies included lots of wonderful ideas, some of them a little unattainable. But the policies, once passed, will become part of Camden's planning strategy. For this reason our

policies have to be viable and achievable within the lifetime of the Plan (15 years) and they must accord with the strategic policies set out in Camden's Local Plan, in the London Plan and in National Plans. When our policies are closer to finalisation we will publicise them. The Draft Kentish Town Neighbourhood

Development Plan will specifically consider policies in the following areas: Shopping & Working; Design; Housing; Getting Around: Green & Open Spaces; Community & Culture; Site Proposals.

Camden has assessed a basic Draft KTNF Plan and has confirmed that an Strategic Environmental Assessment (SEA) is required. Therefore we are employing URS Infrastructure and Development to carry out a SEA of the Kentish Town Neighbourhood Development Plan policies (see box below for explanation of SEA).

The second part of the Plan considers Projects. These are aspirations for the KTNF Area. They will not be examined by the Inspector, they will not be voted on in the Referendum and they will not become part of Camden's planning strategy. However, Camden will take note of them as they represent many of the wishes expressed by people in local engagements. Some of these projects may also become policies at a later date. The lifetime of this Plan is 15 years but it can be reviewed after 5 years, offering an opportunity to bring forward new policies should this be considered necessary.

WHAT IS A STRATEGIC **ENVIRONMENTAL ASSESSMENT (SEA)?**

A Strategic Environmental Assessment is required for plans and programmes that are determined likely to have significant environmental effects. A Strategic Environmental Assessment may be required, for example, where:

 the Neighbourhood Development Plan allocates sites for development

 the Neighbourhood Area contains sensitive natural or heritage assets that may be affected by the proposals in the plan

 the Neighbourhood Development Plan may have significant environmental effects that have not already been considered and dealt with through a sustainability appraisal of Camden's Local Plan.

One of the basic conditions for a Neighbourhood Development Plan, tested at examination by an independent examiner, is whether the plan is compatible with European Union obligations, which include the Strategic Environmental Assessment Directive.

Top: KTNF community public consultation 7 December 2013

FINDING OUT FROM LOCAL PEOPLE ABOUT WHAT YOU WANT IN YOUR AREA part 1

KTNF AGM - ADVANCE NOTICE

The AGM will take place on

THURSDAY 29 JANUARY 2015,

7.30pm in the large meeting room,

Kentish Town Community Centre,

Busby Place NW5 25P.

There will be an election of a new

committee. We are looking for a few

new members and we would be very

pleased if people would come forward

to help us in the last push to

publicise the Plan and to get it out to

the community.

Come and hear about the Kentish

Town Neighbourhood Development

Plan and the Policies and Projects we

have developed and included from

suggestions you made during

previous public consultations.

In the last year we engaged with local schools and worked with students and teachers at Eleanor Palmer





Primary School on what the children would like to see in the Neighbourhood Plan. They came up with lots of good ideas and added them to the Online



WHAT HAPPENS NEXT?

Strategic Environmental Assessment (December 2014 - January 2015 approximately)

URS Infrastructure and Development will carry out a Strategic Environmental Assessment (see SEA box overleaf) of the Kentish Town Neighbourhood Development Plan policies and will produce a scoping report which will be sent to Natural England, the Environmental Agency and English Heritage for a 5 week consultation. KTNF will work with URS on the Plan and then URS will write up an SEA Environmental Report for Pre-Consultation. The SEA Environmental Report will go out for a six week public consultation at the same time as the Pre-Consultation on the Plan. It will be published on the website.

2 Six week Pre-Consultation (February 2015 approximately) Once the Plan is considered complete KTNF will be sending it out for public consultation and to Natural England, the Environmental Agency and English Heritage. We will put it up on the website and place hard copies in the library and community centres. We will leaflet the entire Area to alert people that the Plan is available. The community will be asked to send us comments on the whole Plan (both polices and projects) and these comments will be taken into consideration when finalising the Plan.

3 Independent Inspection

The Plan will be finalised and sent to Camden. An independent inspector will be appointed and the Plan (policies only) will be examined. The inspector may ask for amendments or call for a public hearing/examination if there are more than a few amendments or queries.

4 Referendum (June/July 2015 approximately)

KTNF Area, and to some streets on the margins of the Area, about the date and details of the "Yes/No" Referendum on the Plan (policies only).

Voting

If more than 50% of those who vote say "Yes" then KTNF Plan policies will become part of Camden's planning strategy and all developers will have to take note of our policies.

FUNDING

In December 2011 KTNF bid for a Government Front Runner grant of £20,000. In March 2012 we heard we had been successful. We have now spent over half of the grant on publicity, hall bookings and public workshops. We will be spending the remainder on publicity, consultants and maps. . In June 2013 we were successful in our bid for a grant of £6.839 from the Community Development Foundation. The grant has been spent on employing planning advisors to help with the Plan, in getting professional maps drawn up and in printing leaflets.

. In July 2013 we were successful in our bid for Direct Support from Locality. We have had more than £9,800 worth of support from Planning Aid England advisors who are still helping us.

To join KTNF, comment and get a feedback email: secretaryatktnf@yahoo.co.uk website: www.ktnf.org Facebook: Kentish Town Neighbourhood Forum twitter: @KentishTownNF

▲ Second page of the December 2014 KTNF Newsletter emailed out to all 300 signed-up Forum members and posted on website

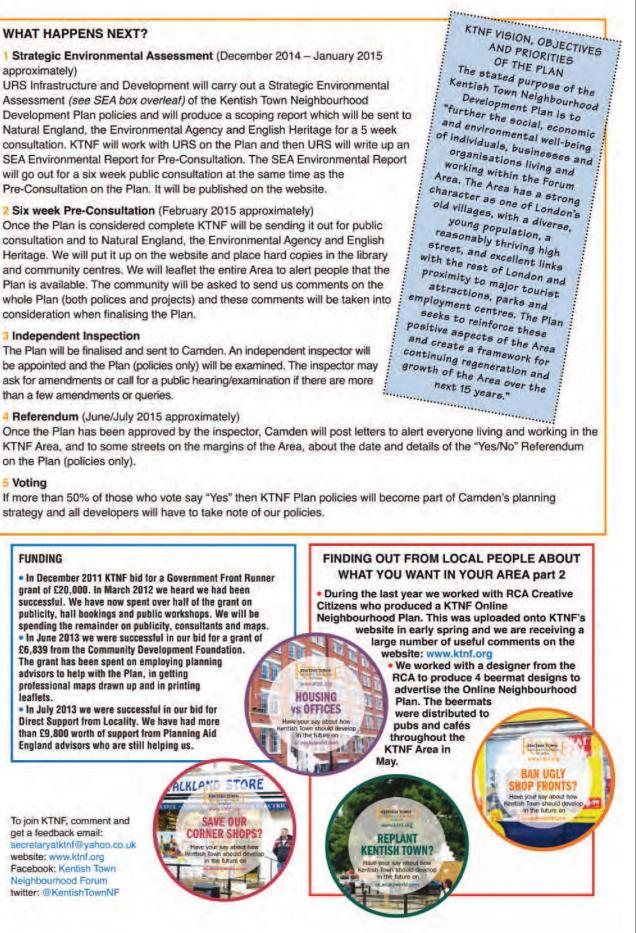
ALKLAND STORE

SAVE OUR

CORNER SHOPS?

▲ First page of the December 2014 KTNF Newsletter emailed out to all 300 signed-up Forum members and posted on website

40



KTNF ANNUAL GENERAL MEETING AND PUBLIC MEETING Kentish Town Community Centre, 17 Busby Place 29.01.2015

KTNF held its fourth Annual General Meeting on 29 January 2015 at Kentish Town Community Centre. About 35 people attended.

Neerja Vashista and John Nicholson stood down from the Committee. The following members of the Committee stood for re-election:

Patrick Bankhead, Hilary Barnes, Celia Goreham, Ian Grant, Henry Herzberg, Caroline Hill, Derek Jarman, David Jockelson, Wendy Munro, Lindsey Purchall, Paul Seviour, Liz Sheridan. They were proposed by Robert Livock and seconded by Debbie Hyams.

Two new Committee members put themselves forward for the Committee: Robert Livock (proposed by Paul Seviour and seconded by Liz Sheridan) and Roger Wingfield (proposed by Henry Herzberg and seconded by Jill Walt). Robert Livock and Roger Wingfield were duly elected onto the committee.

At the next committee meeting the following officers were re-elected by the committee unanimously:

Chair: Caroline Hill

Deputy Chair: Henry Herzberg

Treasurer: Paul Seviour

Secretary: Patrick Bankhead (who had been elected as Secretary by the committee on 1 May 2014 after John Nicholson had stood down).

A full presentation of the progress of the

Neighbourhood Plan by Caroline Hill was followed by a Q&A session (CH: Caroline Hill; PS: Paul Seviour): Q: Should the Plan include 20th Century Society as a group to be consulted?

A: There would be a degree of protection already provided to significant 20th Century buildings via the Local List (CH). There will be an opportunity for other significant buildings, which have not thus far been identified, to be nominated via the consultation process (PS).

Q: Should the Plan state support for retention of existing Conservation Areas?

A: We will look into this

Q: Sandall Road should not be referred to as a ratrun problem (but Anglers Lane should)?

A: This policy has always trodden a 'fine line' but had received backing. It was agreed to omit Sandall Road from this policy (CH).

Q: Where did the idea of rafting over the railway tracks come from?

A: Idea came from Network Rail initiatives to unlock value from their land holdings (CH).

Q: Where does Community Infrastructure Levy (CIL) money go?

A: CIL is taking over from Section 106 Agreements as

the principal 'development tax', and would amount to c.£500 / square meter of new development. 25% of the CIL money would be spent in the immediate local area if there is a Neighbourhood Plan in place (PS). Q: How are infrastructure needs such as health and education buildings being determined as and when the population expands?

A: There is no policy, which restricts development given the 100,000 extra people coming to London per year. The onus is on Camden / Local Authorities to provide services that match the population needs (CH).

Q: What and where is the area of Secondary shopping frontage?

A: The southern branch of the Secondary Frontage of Kentish Town Road runs south from Prince of Wales Road on the west side and from Bartholomew Road on the east side. The northern branch runs north from Regis Road on the west side and from 10 Fortess Road on the east side (CH).

Q: How would the Plan protect against the recent 'rash' of new estate agents?

A: KTNF can't protect against estate agents unless there is an application in a 75% retail area, and local groups can object to that, it's not necessary for the Forum to object (CH).

Q: How would the Plan protect against applications such as Foxton's proposals for Aunty Annie's pub? A: Policy for protection of pubs could be used (PS). Q: How can the Plan provide more protection for area of Primary shopping frontage?

A: The Primary or Core shopping frontage is already protected by Camden guidelines that say they will usually refuse applications where a frontage would fall below 75% retail (CH).

Q: Can the Plan be re-worded to explain what has been left out of the Plan and why?

A: Useful comments from David Goreham, who was asked to put these down as a memorandum.

Q: Can the Plan include a definition of terms;

acronyms; planning jargon?

A: Yes (CH).

Q: Have KTNF looked at other Neighbourhood Plans? A: Yes (CH).

Q: What is the area of the Forum?

A: PS explained this via the map.

Q: Should 'permeability' of the industrial areas be

included as a policy in its own right, and should the

opening of Arctic Street gate entry into the industrial

estate also be highlighted?

A: Yes (CH).

Q: In the event of any development in the industrial

▲ Presentation at Kentish Town Neighbourhood Forum's Annula General Meeting 29 January 2015

area, an additional Health Centre may be necessary, Little Green Street proposals? and the transport implications (extra traffic in Kentish A: Councillor Jenny Headlam-Wells said she would Town) should also be mentioned? look into this. A: Yes (CH)

Q: Will the Plan be a waste of time if the referendum fails?

A: It is important that the community is encouraged

by all present to participate in the referendum (PS).

Q: How are people notified about Planning

Applications - Spanish Nursery was not aware of

MEETING WITH PAUL BROSNAHAN, Director of Murphy Group, J.P. MURPHY. Solicitor and members of the KTNF committee 16.02.2015.

MEETING WITH PAUL BROSNAHAN and members of the KTNF committee 20.10.15

Talks continued throughout 2015 between Paul land relating to KTNF. Subjects for discussion Brosnahan, Director of the Murphy Group, and the included practicability of a linkage between Regis Road Site and Murphy Site, and KTNF's View Kentish Town Neighbourhood Committee regarding possible future plans for the section of the Murphy Policy D1.



CONSULTATIONS 2013-2015



Q: Can the Plan keep wording simple so that people reading it can understand the issues? A: Yes (PS).

Q: Does the KTNF disappear after the referendum? A: The Forum will continue in some capacity to interpret policy and perhaps have a wider role, yet to be defined (CH).

THE STATUTORY CONSULTATION STAGE IN ACCORDANCE WITH REGULATION 14 from 16.03.2015 to 27.04.2015

The Statutory Consultation Stage, Reg 14, of the Kentish Town Neighbourhood Plan ran from 16 March to 27 April 2015. Four weeks before the start of the consultation every home and business in the entire neighbourhood area was leafleted; posters were put up; copies of the Plan were printed and placed in Kentish Town Library, Kentish Town Community Centre and in the Somali Youth Centre. A suggestion box was placed in each centre with the Plans, and suggestion leaflets for people to fill in. The Plan was published on the KTNF website. A Press release was sent to Camden New Journal and the Ham & High newspaper and an advertisment was placed in the Camden New Journal. Notification emails were sent to all statutory bodies and local organisations (for list, see Appendix 15).

94 comments were received during the consultation (for the full list of comments, see Appendix 15).



WE WANT TO HEAR YOUR VIEWS -YOU CAN MAKE A REAL DIFFERENCE TO THE FUTURE OF KENTISH TOWN

• Do you care about what shops we have; the loss of pubs; the lack of affordable housing; no lifts at our railway stations?

• If you do, and you live or work in Kentish Town, NOW is YOUR chance to have your say. The draft Kentish Town Neighbourhood Plan is full of ideas from, and written by, local people, not Camden Council.

• The draft Plan can be seen NOW on the website: www.ktnf.org

 You can also see hard copies of the Plan and leave written comments NOW (and not later than Monday 27 April) at Kentish Town Library, or at Kentish Town Community Centre, Busby Place or at the Somali Youth Centre, Dowdney Close

• You have from NOW until Monday 27 April to send in your comments to: website www.ktnf.org or email secretaryat

▲ The poster advertising the Statutory Consultation

Front and back of the leaflet advertising the Statutory Consultation and delivered to every household and business in the KTNP Area.



DRAFT NEIGHBOURHOOD PLAN HAS ARRIVED

Do you care about what shops we have; the loss of pubs; the lack of affordable housing; no lifts at our railway stations?

" If you do, and you live or work in Kentish Town, NOW is YOUR chance to have your say. The draft Kentish Town Neighbourhood Plan is full of ideas from, and written by, local people. We are NOT Camden Council.

IT'S IMPORTANT THAT WE HEAR YOUR VIEWS - YOU CAN MAKE A REAL DIFFERENCE TO THE FUTURE OF KENTISH TOWN

See the complete draft Plan on the KTNF website www.ktnf.org Look at hard copies of the Plan in Kentish Town Library (available at the information desk), in Kentish Town Community Centre in Busby Place and in the Somali Youth Development Resource Centre, 7 Dowdney Close, off Bartholomew Road.

A "Frequently Asked Questions and Answers" is available on the website You have from NOW until Monday 27 April to send in your comments,

with your name and address: email: secretaryatktnf@yahoo.co.uk website: www.ktnf.org Hand post: in the box by the information desk at Kentish Town Library.

in the box in Kentish Town Community Centre and in the box in the Somali Youth Development Resource Centre.

Overleaf are some examples of what is in the draft Plan



Help for small businesses to stay in Kentish Town; support for shopping areas; ment and assistance for shops to improve windows and signage

Mixed use development in the Industrial Area (Regis Road Estate and Murphy's Yard) - retaining or increasing the amount of industry and business and adding much needed housing, including affordable housing and housing for older people

 Opening up the gate at Arctic Street to give east-west access routes for footpaths and cycle ways – linking the Regis Road Estate with Arctic Street, and Spring Place; footpaths and cycle ways provided to give north-south access routes linking the site with Holmes Road.

A new "Town Square" centred around the canopy area next to Kentish

The listing of pubs in the KTNF Area as "Assets of Community Value"

Protection of the view of Parliament Hill as seen from Kentish Town station: design standards for new buildings; identification of some unique loc buildings and features to be listed as Buildings of Architectural Merit.

Step-free access for Kentish Town railway and Underground station and Kentish Town West station; cycle routes; cycle racks in all new develop

· Preservation and enhancement of green and open spaces including green spaces on Council estates; encouragement of areas of biodiverse vildlife habita

Shared use with the community of school facilities during non-teaching periods.

In the summer there will be a yes/no referendum on the Plan for everybody who lives within the KTNF Area and is on the electoral roll.

The Kentleh Town Neighbourhood Forum (KTNF) is a voluntary local group with no political or religious affiliations

Notice placed in the Camden New Journal advertising the KTNP Statutory Consultation



• Do you care about what shops we have; the loss of pubs; the lack of affordable housing;

• If you do, NOW is YOUR chance to have your say. The draft Kentish Town Neighbourhood Plan is full of ideas from, and written by, local people, not Camden Council.

• The draft Plan can be seen on the website: www.ktnf.ord A "Frequently Asked Questions and Answers" is also available on the website

• You have from NOW until Monday 27 April to send in your comments: website www.ktnf.org or email secretaryatktnf@yahoo.co.u

• You can also see hard copies of the Plan and leave written comments NOW (and not later than Monday 27 April) at Kentish Town Library; at Kentish Town Community Centre, Busby Place or at the Somali Youth Centre, Dowdney Close

• Later in the summer, people who live in the Kentish Town Plan Area will be able to cast a vote at a special referendum to say whether they want the Plan to be used to decide the way Kentish Town develops in the next fifteen years.

Kentish Town Neighbourhood Forum

Press Release sent to The Ham & High and to the Camden New Journal



PRESS RELEASE FROM KENTISH TOWN NEIGHBOURHOOD FORUM Kentish Town Draft Neighbourhood Plan released on Monday 16 March 2015

The draft Kentish Town Neighbourhood Plan was launched on Monday 16 March for a 6 week consultation with everyone who lives or works in The Kentish Town Forum Area. The consultation ends on Monday 27 April 2015.

From 16 March see the Kentish Town Draft Neighbourhood Plan on our website: www.ktnf See p.4 of the Plan for the Area of Kentish Town Neighbourhood Forum

The draft Plan is the result of more than three years work carried out by local residents and businesses. This has included public meetings, street engagements, workshops, exhibitions and the leafleting of every household in the Area. The draft Plan is launched on Monday 16 March with an invitation to Kentish Towners to "Tell us what you think about the draft Kentish Town Neighbourhood Plan".

Caroline Hill, Chair of Kentish Town Neighbourhood Forum, says, 'This is an historic moment. It is the first time that local people have been able to say how they would like to see Kentish Town developing in the future. The draft Plan has been drawn up by volunteers, using ideas put forward by local people and busines "Over the next six weeks, we are inviting as many people as possible who live or work in the Kentish Town Area

to read our plan and to let us know what they think. You can leave comments about the draft Plan on the KTNF website: www.ktnf.org or by emailing

Town Library; in Kentish Town Community Centre, Busby Place or in the Somali Youth Centre, Dowdney Close."

The draft Plan includes policies proposing:

. A new "Town Square" centred around the canopy area next to Kentish Town Station

• Mixed use development in the Industrial Area (the Regis Road Estate and Murphy's Yard) to provide new housing, including much needed affordable housing, and employment and light industry;

 Step free access to the platforms at Kentish Town Railway Station, Kentish Town Underground and Kentish Town West Overground station

. The shared use with the community of school facilities during non-teaching periods

Protection of the "View" to Parliament Hill from the canopy area next to Kentish Town Station:

The listing of pubs in the KTNF Area as "Assets of Community Value".

The preservation and enhancement of green and open spaces including green spaces on Council estates

After the six week consultation is over, on 27 April, the Forum will draw up a revised plan taking public comments into account. The Plan will then go to an Independent Examiner and, if it complies with local and national planning policies, the Council will organise a referendum when everyone on the electoral register in the Area will be able to vote on whether they want the Plan policies to be adopted

For further information contact Caroline Hill

email: chdesign@btinternet.com

CONSULTATIONS 2013-2015

no lifts at our railway stations?



k. You can have a look at a hard copy of the Plan and leave written comments in Kentish

· Pedestrian and cycle access through the Regis Road estate and opening up the link from Arctic Street;

45

CONSULTATION MEETING ATTENDED BY CHAIRS AND DEPUTY CHAIRS OF KTNF AND DPNF REGARDING THE INDUSTRY AREA AND VIEW POLICIES IN THE KTNP 27.07.2015

In July a meeting was held between the KTNF chair and deputy chair and the DPNF chair and deputy chair to discuss policies of mutual interest in the KTNP. It was agreed that the View Policy (D1) and the Industry Area Policies (SP2 and SP2a) were relevant to both parties. An agreement was reached that the view of Parliament Hill was equally important to DPNF and that the community in Dartmouth Park was generally positive about mixed use development on the Murphy Site.

In October the chair of DPNF sent a letter to KTNF confirming the outcome of the meeting.



▲ Letter from the Chair of DPNF to the Chair of KTNF 04 October 2015



APPENDIX 1: page 48 APPENDIX 2: page 49 APPENDIX 3: page 55 APPENDIX 4: page 62 APPENDIX 5: page 65 APPENDIX 6: page 86 APPENDIX 7: page 89

APPENDIX 1

INITIAL PUBLIC MEETING AND CONSULTATION 6 APRIL 2011

Attendees

Caroline Hill 55 Holmes Rd Adam Leys Alan Morris POWRA Brian Evans Conrad Ford David Jockelson David Prout Elizabeth Woodeson F.W. Thompson Hil Barnes Inkerman Area Residents Association Jenny Wright John Nicholson John Woodcock Jon Hall Lesley Ross Lindsey Purchall Liz Hill Lucrecia Gramer Margaret Humphrey Michael Port Mary Port Mike Newland **Pierson Lippard** Rae Fether Robert Livock Rod Harper Rosemary Lewin Sarah Galashan Sarah Hoyle Sylvia Lynch

Minutes of a meeting on 6 April 2011 with Esther Kurland of Urban Design London

Esther explained that the issue was the neighbourhood planning elements of the Localism Bill. Eric Pickles launched the bill which will become an act in the autumn with a six-month lead-in period leading to a planning act next spring.

Eric Pickles is the Minister in the DCLG, the Department for Community and Local Government, previously known as the Department of the Environment

The bill is full of changes to other bills which makes it hard to follow or read.

One main purpose is to introduce neighbourhood planning which seems to have been driven by a somewhat romantic view of village parish councils and the personal experience of some people in government of these. The plan is to bring such a community model into cities as well.

She explained that in current UK planning it is "a plan led system" - ie if an application is in line with the local plan and national policy then it should be approved unless there are very good reasons.

She explained that there is a hierarchy of plans: the National Planning Framework, The London Plan, Camden's LDF, (Local Development Framework) and the idea is to introduce a new Neighbourhood Plan beneath that which would be under the control of a Neighbourhood Forum.

This Forum would have power to make Neighbourhood Development Orders which would grant outline planning permission.

Initially it was suggested that three individuals could get together and declare themselves to be a Neighbourhood Forum. They could be people who lived in the area or even who wanted to live in the area or possibly have business interests in the area. That has increased now to 20 people.

One rule is that there cannot be overlapping areas and that means that if a street wished to become a local forum and a larger area did, there would be a conflict.

The Forum then drafts a Neighbourhood Plan. There will then be a referendum which the council will have to hold and if there is a 50% approval rate of those who vote it will be adopted and will be part of the statutory planning. Planning applications would then have to follow it.

Any plan drawn up needs to fit into the hierarchy of policies mentioned above "General conformity"

There will be some control and there is to be an independent inspection of plans. It is not clear who it will be by.

She confirmed that the members of the Forum in need have no gualification.

Businesses can produce neighbourhood plans so Tesco's could effectively influence or take over local planning and remove restrictions on development. Or they could stand behind, sponsor or influence local groups to do so.

This is being seen as an opportunity for developers and the industry is looking very closely at this. There is nothing so far about any constitution or proper procedures. Nor is there provision for resources for the Forums although there is a budget for the referendum.

There is no set size or shape of the plans. There is a mechanism for siphoning off money for community use and a "home's bonus" to councils.

There was discussion about what size of area should be the neighbourhood and the answer to that seemed to be that they could be any size so long as they do not overlap.

One model is that the local Forum gets together and discuss targets - what people would like to achieve although it is not clear how proactive the forum can be.

Many questions were asked that did not have very clear answers. A lot seemed extremely vague or left to chance. The answer to many questions is that the answers will be given at some stage in guidance notes or circulars issued by the government later.

One plan is that the Use Classes Order will be loosened up.

Her organisation, the UDL, offers training, courses and debates on planning and local issues.

Other matters she told us about - are now taken from the Briefing paper on their website: http://www.urbandesignlondon.com/?p=5111

Community Right to Buy

Local authorities should maintain a list of private assets of 'community value' then if this asset comes up for disposal (freehold or long term leasehold) the community should be given time to develop a bid and raise capital to buy it. This may not crop up very

APPENDIX 2

SECOND PUBLIC MEETING AND CONSULTATION 20 OCTOBER 2011

Minutes of Localism Meeting Kentish Town Neighbourhood Forum Thursday 20 October 2011 7.00pm Room 8, Greenwood Place Community Centre NW5 1LB

Those attending

See Annex A for full list Representatives from: Kentish Town Road Action (KTRA) Bartholomew Area Residents Association (BARA) Bartholomew and Kentish Town Conservation Area Advisory Committee (KT & BE CAAC) Prince of Wales Residents Association (POWRA) Leighton Road Neighbourhood Association (LRNA) Inkerman Area Residents Association (IARA) **Cllr Paul Braithwaite Cllr Georgia Gould**

APPENDIX 2

often, but when it does presumably it could be important to local planning in terms of identifying and potentially retaining local facilities and services.

General Power of Competence

The Bill proposes allowing local authorities to do anything that is not specifically prohibited. As mentioned above this could mean local planning authorities think about taking on work in other geographical areas, or offering new services more along the lines of a consultant.

Predetermination

'Councillors should be free to campaign, to express views on issues and to vote on those matters, without fear of being unjustly accused of having a closed mind on a particular issue because of it'. The Bill allows Councillors to campaign AND vote on a development issue. The Standards board would also be abolished.

Pre – application consultation

The Bill aims to introduce a new requirement for prospective developers to consult local communities before submitting applications for very large developments

There is quite an interesting briefing from a developers perspective at:

http://www.cgms.co.uk/blogpage/Decentralisation+an d+Localism+Bill 159.html

Apologies

Brenda Gardner - Castle Road Residents Association

Mark McCarthy - South Kentish Town Conservation Area Advisory Committee

Rosemary Lewin – Kelly Street Residents

Association

Jake Morgan - Kentish Town Business Association

Not present

Pat Gibson – Highgate Road Residents Association Judy Love – Hadley Street Residents Association

Caroline Hill (KTRA) opened the meeting and welcomed all those attending this second meeting. Thanks were given to Kentish Town Community Centre for providing the venue for the meeting.

1. The Localism Bill and The National Planning Policy Framework (NPPF)

Caroline made a presentation to outline current

understanding of the principles of localism, the current timetable for the Localism Bill and the potential differences of approach this has with the draft National Planning Policy Framework.

Timetable

• Localism Bill: Report Stage House of Lords ended 17 Oct 2011.

- Third Reading 31 Oct 2011
- Enactment of Bill end Nov 2011 early Dec 2011

• Target date for Localism Bill to take effect is April 2012

• NPPF consultation closed 17 Oct 2011.

• The Government has tabled a debate about NPPF for the 27th October.

• Final version end 2011 or early 2012

 Target date for NPPF to take effect is April 2012 but Planning Minister Greg Clark hinted on October 13th that there may be a second consultation after the proposed final version is published (this may be because of inconsistencies between NPPF and the Localism Bill)

Localism – Neighbourhood Forums Caroline has pre-registered 'Kentish Town Neighbourhood Forum' with Camden Council.

From the draft Bill

"The Localism Bill will devolve powers to councils and neighbourhoods and aims to give local communities more control over housing and planning decisions. It includes measures to reform the planning system, the provision of housing and a range of local authority governance issues. The Bill will establish neighbourhood plans and neighbourhood development orders, by which it is intended that communities will be able to influence council policies and development in their neighbourhoods."

A Neighbourhood Forum

 Will consist of a minimum of 21 members made up of local residents, local business people and ward councillors drawn from different places in the Neighbourhood area.

Must have a written constitution.

• The area of the Forum must not overlap with any other Forum area.

• A Neighbourhood Forum has to apply to the Council to be designated.

· The designation ceases to have effect at the end of a period of 5 years or if the Neighbourhood Forum is no longer meeting the conditions and criteria set down by the Council.

This is a Lord's Amendment tabled 17 October 2011

"A Neighbourhood Forum is established expressly for the purpose of furthering the social, economic, environmental and cultural well-being of individuals living, or wanting to live, in an area that consists of or includes the neighbourhood area concerned, and, if it is appropriate to the nature of the area, promoting the carrying on of trades, professions or other businesses in such an area."

Localism – Neighbourhood Plan (NP)

- Any qualifying body is entitled to make an NP.
- . An NP is a plan that sets out policies in relation to development and use of land in a Neighbourhood Forum area.
- If the local planning authority says that an area needs to grow, then communities cannot use neighbourhood planning to block the building of new homes and businesses. They can, however, use neighbourhood planning to influence the type, design, location and mix of new development.
- Only one NP may be made for each Neighbourhood Forum area.
- An NP must be assessed by an independent examiner appointed by the Council. The NP must have regard to the policies in the National Planning Policy Framework (see below) and be in general conformity with the strategic policies in the Local Plan (see below).

• An NP must then go for referendum (financed and organized by the Council) to all those living in the Neighbourhood Forum area who are registered to vote. If more than 50% of those voting are in favour the Council must adopt the NP as a statutory planning document and bring it into force.

 In some special cases - where, for example, the proposals put forward in a plan for one neighbourhood have significant implications for other people nearby - people from other neighbourhoods may be allowed to vote too.

N. B. When Local Plan is mentioned that means the Council's Local Development Framework Core Strategy. This is not to be confused with a Neighbourhood Plan.

Localism - Neighbourhood Development Order

- The community can grant planning permission for new buildings they want to see go ahead. Neighbourhood Development Orders will allow new homes and offices to be built without the developers having to apply for separate planning permission.
- A Neighbourhood Development Order will grant planning permission for development that complies with the order. Where communities have made clear that they want development of a particular type, it will be easier for that development to go ahead.

The National Planning Policy Framework (NPPF) It has 7 main features:

1. Fewer rules about what can be built, where and how

- 2. A presumption in favour of sustainable development
- 3. The Local Plan becomes even more important
- 4. Supports a growth agenda
- 5. Introduces a duty to cooperate

6. Replaces targets for development with incentives 7. Supports neighbourhood planning and sets out expectations on consultation with communities by local authorities and developers.

'A presumption in favour of sustainable development' The presumption is that:

"... individuals and businesses have the right to build homes and other local buildings provided that they Braithwaite would look into this (next full Council conform to national environmental, architectural, meeting on 7 November 2011) economic and social standards, conform with the Other concerns raised included the age profile of local plan, and pay a tariff that compensates the those represented on KTNF. Councillor Georgia community for loss of amenity and costs of additional Gould recommended approaching Kentish Town infrastructure." Youth Area Action Group.

The phrase 'presumption in favour of sustainable development' does not feature in the draft Localism included, Transition Kentish Town, Safer Bill. However, sustainable development has always Neighbourhoods Team, local schools, been included in planning documents. The words churches/religious interests and interest groups 'presumption' and 'in favour' seem to be at odds with representing disability groups. the main intention of Localism and Neighbourhood Concerns about the NPPF were discussed and it was felt that the local MP Frank Dobson should be Plans: that local people can decide on a plan that sets out policies in relation to development and use approached to get engaged in the debate in the of land in a Neighbourhood Forum area and that a House of Commons. Neighbourhood Forum is established expressly for Caroline provided a map of Kentish Town outlining the purpose of furthering the social, economic, the proposed area to be covered by KTNF. environmental and cultural well-being of individuals Suggestions were made to include the Leighton living, or wanting to live, in an area, as I said before. Grove triangle, Raveley Street triangle, Greenwood The NPPF has to be approved by the House of Place and Regis Road, Clarence Way Estate (using

Commons only and many of those in the House of the railway line as the southern boundary). Lords are understandably concerned about that. Caroline would take these suggestions on board When a final version of the NPPF is published, it will and circulate a revised map. be a statutory document. This means that planning authorities and developers must take notice of it and 2. Constitution both Local Plans and planning decisions by Councils David (IARA) presented a discussion paper about a can be challenged if they don't adhere to it. possible constitution for KTNF outlining 4 main This is what was said in the House of Lords on 17 options. (Full paper is at Annex B to the minutes)

October 2011:

"It will take time for all local authorities, even those with Core Strategies in place, to get Local Plans updated/adopted in light of the national planning policy framework – allowance for this should be included in the NPPF and the Localism Bill to avoid opportunistic and unplanned development coming forward during the transition period against local wishes, and to ensure development reflects locallydetermined priorities rather than national ones". A discussion on the issues from the presentation

50

APPENDIX 1

took place.

It was felt that a real effort needed to be made to engage and work with local businesses even if efforts to do so by individual local organisations had not been successful in the past. Regis Road Industrial Estate and Kentish Town Road Business Association should be approached again. It was also felt that new businesses could also be approached.

It was agreed that Tenants Associations also needed to be engaged and Councillor Paul Braithwaite agreed to provide some contacts. Hilary Barnes would provide a contact for Clarence Way Estate TA.

Consideration should also be given to inviting a representative of Camden Council in respect of Regis Road Re-cycling Centre. A question arose about the future of this Centre and Councillor Paul

Other groups suggested for possible involvement

The 4 options discussed were:

Option A: Some constitutions create a very open forum with effectively General Meetings called a number of times a year. Meetings are open to everyone living in the neighbourhood. Provision can be made for calling for Special General Meetings.

The Annual General Meeting will elected chair, secretary and "street representatives" and will form a committee. "However the role of the committee will be solely to suggest items for discussion and

prepare the agenda the meetings of the forum and will not have authority to represent its views as that of the neighbourhood forum."

Option B: Another constitution sets up a Representative Group Meeting made up of one member each from each properly constituted residents and business groups in the area and they elect the members of a Steering Group which will manage the forum. The Steering Group will meet as often as is necessary.

Option C: an Annual General Meeting elects a Committee Chair, Vice chair, secretary-treasurer and up to 8 other members which meets every month and runs the forum.

Option D: A further option would be that a committee made up of one representative from each of the local groups meets and runs the forum subject to basic principles and policies decided by an Annual General Meeting or general meetings held more frequently

Option D was generally preferred by those attending the meeting with provision for 2 representatives from each local group to form a committee. Although there were issues to consider about local people who were not part of an organised local group, the position of open meeting and who may be entitled to vote.

David (IARA) offered to work on a more detailed version of a constitution based on the principles of option D and circulate it before a future meeting of the KTNF.

3. Kentish Town Neighbourhood Plan

While it is not possible to progress plans yet it was agreed it would be worth having a preliminary discussion about what might be included in a Neighbourhood Plan.

Communities can:

· choose where they want new homes, shops and offices to be built

 have their say on what those new buildings should look like

• grant planning permission for the new buildings they want to see go ahead.

Ideas suggested for consideration in a local plan were listed on a flip chart and can be found at Annex C

Communities and Local Government Consultation on Neighbourhood Planning Responses by 5 January 2012.

This consultation is to consider whether the proposed approach to taking up the regulationmaking powers in the Localism Bill, strikes the right balance between standardising the approach to neighbourhood planning across the country, and providing for sufficient local flexibility to reflect local circumstances. Responses are required by 5 January 2012. Caroline agreed to e-mail the document to any interested groups and individuals.

Caroline advised that there will be several sources of advice and support for communities who are interested in doing neighbourhood planning.

The local planning authority will be obliged by law to help people draw up their neighbourhood plans. Developers, parish and town councils, landowners and local businesses may all be interested in sponsoring and taking a leading role in neighbourhood planning. In fact, in some places, local businesses are already starting a debate with local residents and councils.

The Government has committed to providing £50m until March 2015 to support local councils in making neighbourhood planning a success.

The Government has already provided £3m to four community support organisations, who already support communities in planning for their neighbourhood.

4. Frequency and timing of future meetings

It was agreed that meetings should be quarterly and that we should meet again in January 2012 as the 3rd reading of the Bill is due to take place on 31 November 2011. A representative from the Localism Team at Camden Council should be invited to the meeting. The following meeting could be scheduled for April 2012 after the Localism Bill has become law and taken effect.

Annex A

List of attendees

Richard Burton Mireille Burton Jenny Wright (LRNA) John Woodcock (LRNA) Mrs Woodcock (LRNA) Hilary Barnes (IARA) Debby Hyams (IARA) David J (IARA & KTRA) Caroline Hill (KTRA) Paul Seviour (IARA) John Nicholson (IARA & KTRA) Rod Harper (KTRA) Sara Feilden Isky Gordon (BARA)

Action points from the minutes

ACTION	BY WHOM	BY WHEN
Renew efforts to engage local	All	Before next meeting in
business in KTNF including		January 2012
Regis Road Industrial Estate		
and KTRBA. Also to consider		
other groups to be engaged.		
Provide contacts for Tenants	Councillor Paul Braithwaite	Before next meeting in
Associations		January 2012
Provide contact for Clarence	Hilary Barnes	
Way Estate TA		
Approach Frank Dobson MP	All local groups	Before 27 October 2011
to raise concerns in House		
debate on NPPF		
Map of area covered by KTNF	Caroline Hill (Map at Annex E)	Before next meeting in
to be revised and circulated		January 2012
A more detailed constitution	David (IARA)	Before next meeting in
based on Option D to be		January 2012
drafted and circulated		
Information on Communities &	Caroline Hill	On request before 5 January
Local Government		2012
Consultation on		
Neighbourhood Planning to be		
circulated to interested groups		
Representative of Camden	Caroline Hill	Before next meeting in
Council Localism Team to be		January 2012
invited to next meeting		
L	1	1

Cllr Georgia Gould (Kentish Town Councillor) Celia Goreham (KT & BE CAAC) David Goreham (KT & BE CAAC) Cllr Paul Braithwaite (Cantelowes Councillor) Lindsey Purchall (KTRA) Nori Howard Belinda Low Alan Morris (POWRA)

Annex B

Slightly more democratic and in the spirit of David J – Notes for a discussion about a constitution localism are three other ones and it is clear that there for Kentish Town Neighbourhood Forum for the is a range of possibilities regarding how democratic or meeting on 20 October 2011. what sort of democracy is agreed upon.

APPENDIX 2

I have taken the elementary step of googling neighbourhood forum constitutions. There does not appear to be one approved model. The constitutions I have looked at are wildly different.

The one for Watford is half a page and says there are 12 neighbourhood forums within Watford, each one covering a ward and each forum comprises the three elected councillors for that ward! That's it. I.e. a sort of replica of the existing council arrangement.

Option A: Some constitutions create a very open forum with effectively General Meetings called a number of times a year. Meetings are open to everyone living in the neighbourhood. Provision can be made for calling for Special General Meetings.

The Annual General Meeting will elected chair, secretary and "street representatives" and will form a committee. "However the role of the committee will be solely to suggest items for discussion and prepare the agenda the meetings of the forum and will not have authority to represent its views as that of the neighbourhood forum."

Option B: Another constitution sets up a Representative Group Meeting made up of one member each from each properly constituted residents and business groups in the area and they elect the members of a Steering Group which will manage the forum. The Steering Group will meet as often as is necessary.

Option C: an Annual General Meeting elects a Committee Chair, Vice chair, secretary-treasurer and up to 8 other members which meets every month and runs the forum.

Option D: A further option would be that a committee made up of one representative from each of the local groups meets and runs the forum subject to basic principles and policies decided by an Annual General Meeting or general meetings held more frequently

Option A is the most democratic with the power remaining with the general meetings and with the committee referring matters back to the general meetings.

Option B and Option C are more based on a committee running the forum but with different ways of arriving at that committee: should it be an open election at an Annual General Meeting or should it be through the representative groups? Option D is proposed as a compromise with a larger, more representative committee.

Possible dangers: that one area or interest group could dominate an Annual General Meeting and vote on a very un-representative committee.

However the question could be asked about B and D - how representative or democratic are the Representative Associations that make up the forum?

The other issues in the Constitution are usually name and area, membership and provisions for Finance.

My suggestion (no surprises here) is that we call it

The Kentish Town Neighbourhood Forum.

The area is subject to change by some specified process but at there outset effectively runs from Ospringe Road in the north, encompasses the area of Kentish Town as traditionally understood to the east of the high street across to Torriano Avenue to the east, down to Camden Road station at the South and on the west of the High Street from Castle Road up to Regis Road. A map of the area will be attached to the Constitution.

Perhaps we should explain that this area has been identified because representative Residents Associations covering the area have joined together to create this neighbourhood forum and accordingly have some sort of mandate. Perhaps we should name those Representative Associations.

It would be guite nice to state that Kentish Town is an identifiable area with a sense of community which we would like to foster.

The Purpose of the Neighbourhood Forum: there are a variety of purposes proposed in other forum constitutions I have looked at ranging from a "need to represent the interests of the people living in the area" to " promoting a discussion between local residents and the local council" through to the more specific "to produce a neighbourhood plan to further the social, economic and environmental well-being of individuals living, or wanting to live, in the area"

The latter is in fact the real reason why Neighbourhood Forums have come into existence and would be one of the main purposes of the forum.

We could amalgamate all those guite easily into one statement of purpose.

Obviously one of the first tasks of the forum in whatever shape it is will be to hammer out some General Policies and Objectives.

These come in various categories: it could be mainly about visual planning, for example preserving the existing buildings and having an influence over new developments and we could go into considerable detail about what we want and do not want.

We might indicate that we wish to generate greater employment in the area. We might emphasise green issues, sustainability etc. We may wish to emphasise social benefit, community links, services for young people from all people, the issue of reducing crime, generating neighbourliness and companionship additionally for older people or housebound people.

However those may or may not be matters that people wish to go into the Constitution rather than into a General Policy Statement .

Membership: some of this will be laid down in the Act

possibly. At the present moment people can come forward and propose a neighbourhood forum who live or work in the area or would like to live in the area. Whether that binds the membership of an existing form is not clear to me.

One constitution simply says "all people living in the area outlined are automatically members ... plus councillors, the leader and deputy leader of the council, all of whom will be honorary members without voting rights." Another constitution said membership will be open to all who support the purposes of the forum and give their contact details.

So the choice again is whether everybody in the area is automatically a member which would give us quite an impressive membership albeit very uncertain in number or whether people need to take some positive action to become members.

With open membership, again potentially a special interest group could swamp the Annual General Meeting and distort the purpose of the Forum.

Other matters:

We would need to make provision for notices about meetings and how these will be circulated or published. Minutes would need to be taken and again circulated.

There might be provision for consulting members through e-mail. This works well in our association, the Inkerman Area Residents Association. At one point it was seen as undemocratic and many people did not have access to a computer. It is now seen as being more democratic since it enables people to participate who could not necessarily come to public

APPENDIX 3

KENTISH TOWN NEIGHBOURHOOD FORUM ANNUAL GENERAL MEETING 19 JANUARY 2012

Minutes of AGM

Kentish Town Neighbourhood Forum (KTNF) Thursday 19 January 2012 at 7.00pm Room 12, Greenwood Place Community Centre NW5 1LB

Apologies

Adam Leys (KTRA and IARA) Brenda Gardner (Castle Road Residents Association) Gillian Tindall (Bartholomew and Kentish Town Caroline Hill (KTRA) opened the meeting and Conservation Area) but Richard Lansdown is here to welcomed all those groups and individuals attending represent Gillian. the meeting. Thanks were given to Kentish Town Raoul Bunschoten Community Centre for once again providing the Denise Mathew (Boma Garden Centre) but Sean venue for the meeting.

54

APPENDIX 3

meetings because of disability, childcare needs or other problems.

We would need to make provision for a bank account, signatories etc. We need to consider whether any liability could attach to members or officers of the forum on whether insurence would be necessary or some sort of limited liability status.

We need to make arrangements for the winding up of the forum. We need to make provision for the Amendment of the Constitution. Plus lots more I haven't thought about. David J.

Annex C

Items for consideration for inclusion in a future Kentish Town Neighbourhood Plan

- Green spaces
- Trees
- Protecting front gardens from use as car parking
- Playgrounds
- Local listing
- Business issues
- Presumption against basement development
- Education and schools
- Height of buildings limits
- Transport
- Sports amenities
- Fascia on shops
- Existing buildings protection
- High Street including mix of uses and 75% retail
- Independent shops
- Health centres
- Youth centres
- · Empty sites

- Dunn is here to represent Boma
- Nick Mavrides (Kentish Town Business Association) Cathy Crawford (Kentish Town Community Centre)
- Councillor Patricia Callaghan
- Jake Morgan
- Jon March (Vicar of St Luke's Church, Oseney
- Crescent) but David Watkinson is here to represent St Luke's.
- Pat Gibson (Highgate Road Residents Association) Henry Nakano (Kentish Town safer Neighbourhoods) Councillor Angela Mason

1.Introduction of our speaker Hari Phillips

Caroline Hill introduced Hari Phillips who is a Director of Bell Phillips Architects in Bermondsey. He set up the company with Tim Bell in June 2004 after they won an international design competition to carry out a major regeneration project in East London. Hari is significantly involved in all major projects especially the initial stages of projects including competition submissions, feasibility studies, strategic analysis and planning applications.

Hari sits on the Steering Group and is Vice-Chair of the Bermondsey Neighbourhood Forum that was formed in February 2011 and was awarded vanguard status in April 2011. A copy of Hari's presentation is at Annex B of the minutes

Among the key messages based on lessons learned from Hari's presentation were: • Be careful not to make the area covered by the Neighbourhood Forum too large so as to make it unwieldy and create so much work for those involved, largely volunteers, that it becomes ineffective

• Don't get bogged down in arguments over constitutions and boundaries as this will put people off and detract from actually getting on with things that matter to the people who live and work within the area of the Neighbourhood Forum

• In the light of the above points remember that this is still new to everyone so things are likely to be fluid

Following questions of clarification from those attending Caroline thanked Hari for his excellent presentation and his willingness to share his experience with us.

2. Introduction and vote to approve the draft **Constitution for the Kentish Town Neighbourhood** Forum (KTNF)

David J (IARA) introduced the draft constitution, which had been circulated prior to the meeting, and was based on the work he had done following discussion on the constitution at the meeting of 20 October 2011.

Amendments were proposed to the Constitution as follows:

1.1 delete the words 'as traditionally understood' and introduce the word 'central' before 'Kentish Town' in lines 2 and 3

6.1 delete the words 'of the Forum Committee ratified by a majority at a General meeting' and replace with 'at a General Meeting with notice of the proposed amendment' in lines 2 and 3.

Questions were raised about the boundaries of the KTNF and in particular about why the 'triangle' bounded by Highgate Road to the west, Fortess

Road to the east and the Gospel Oak railway line to the north was not within the boundaries of KTNF. Some residents of that area felt it should be within KTNF's boundaries. This area had not been included in the map drawn up following discussions at the 20 October 2011 meeting and it was understood that a planned Neighbourhood Forum covering the area further north (Dartmouth Park and/or Highgate) had been advised of the boundaries of KTNF as drawn up after the last meeting. This map was also now lodged with Camden Council as part of our process to secure funding.

A vote was taken on the proposition to change the boundary of KTNF to include the 'triangle'.

In favour of changing the boundary: 13 Against changing the boundary: 19

The proposition failed.

The constitution as a whole was put to the meeting for approval

The vote to accept the constitution was passed unanimously with no votes against and no abstentions.

3. Discussion and vote to approve the draft Statement of General Policies and Objectives

David J (IARA) introduced the draft Statement of General Policies and Objectives which had also been circulated prior to the meeting.

A discussion followed looking at each paragraph in turn.

An amendment was suggested to paragraph E to delete the words 'support the efforts of Kentish Town Road Action in opposing the change of' so that the first line would read 'We will oppose the change of'. This was to maintain the line that KTNF did not identify as supporting any one particular local interest group or association.

The amendment was agreed by the meeting unanimously with no votes against and no abstentions.

The vote to accept the whole Statement of General Principles and Objectives, as amended, was passed unanimously with no votes against and no abstentions.

3. Advisors to KTNF

Caroline Hill introduced the concept of an Advisors Team for KTNF.

She explained that the Committee of KTNF, when elected, would benefit from input from architects and planners who live or work in the area. She asked that if you are an architect or planning specialist and you feel that you are unable to commit to standing for the Committee, perhaps you would consider being an

Advisor? Because some architecture/planning specialists are a little short of time or are out of the The vote in favour was unanimous with no votes country a lot, we are appointing a team of Advisors to against and no abstentions. the Committee. Advisors can be called upon, when necessary. They will not have voting rights within the Nominations for Local Organisations, Local Committee. **Businesses and Individuals**

We already had some names for this team and those names will be listed on a flip chart and it was agreed to take more names, if they're forthcoming, after the elections to the Committee. Advisors don't have to be elected.

4. Election of Kentish Town Neighbourhood Forum Committee

Caroline Hill explained that the KTNF Committee will consist of up to 15 members, elected from members of Representative Local Associations (Residents Associations, Tenants Associations, Business Associations, Conservation Advisory Committees), Local Organisations (Community Centres, Environmental Groups, Individual Businesses, Churches etc) and Individuals with the majority being from Representative Local Associations, ie. 8 members from RLAs and 7 members from LOs and Individuals (see 1.4 and 3.5 in the Draft Constitution). Officers will be selected by members of the Committee at a later date.

Some nominations had been made prior to the meeting and nominations were invited from those attending the meeting.

Nominations for Representative Local Associations

1. Diana Baynes IARA seconded by Debby Hyams 2. Hilary Barnes IARA seconded by Derek Jarman 3. Christopher Cross B&KTCAAC seconded by Caroline Hill 4. Tony Dunne Clarence Way TA seconded by John Nicholson 5. Isky Gordon BARA seconded by Cllr Paul Braithwaite 6. Celia Goreham B&KTCAAC seconded by Richard Landsdown 7. Caroline Hill KTRA seconded by David J 8. Derek Jarman DMC Housing & Kenniston & Willingham TA seconded by Cllr Jenny Headlam-Wells 9. David J IARA seconded by Isky Gordon 10. John Nicholson KTRA seconded by Elizabeth Hill

The meeting agreed to a group vote of the election of

APPENDIX 3

these nominations to the Committee.

Tom Allen Transition Kentish Town seconded by Cllr Jenny Headlam-Wells John Grayson Earth Natural Foods seconded by Cllr Paul Braithwaite Rev. Jon March St Luke's Church seconded by Isky Gordon Wendy Munro Camden Older People seconded by Derek Jarman Paul Seviour Individual seconded by Debby Hyams The meeting agreed to a group vote of the election of these nominations to the Committee.

The vote in favour was unanimous with no votes against and no abstentions.

The question of engaging local businesses more was discussed and the difficulties, to date, of generating interest from the local business community was mentioned. Kentish Town Business Association appeared to be non-active. John Grayson was asked to consider if he might gain the interest of any other local businesses in working with KTNF.

5. Agreement to list of Advisors

Some names had been put forward before the meeting and the offer of further nominations for advisors was put to the meeting.

The following list of advisors was agreed:

- Beattie Blakemore
- Alice Brown
- Raoul Bunschoten
- Richard Burton
- Clare Healy
- Alan Morris
- David Prout
- Will Upton
- David Watkinson

Additionally it was agreed that the local Councillors representing the current 3 Council wards that fell wholly or partly within the boundary of KTNF, Camden Town & Primrose Hill, Cantelowes and Kentish Town, would act in an advisory capacity, as appropriate and subject to any conflict of interest (for example those Councillors on the Planning Committee)

6. Funding

Caroline Hill provided an update on the position regarding funding of KTNF

On November 22 last year Caroline asked Camden to support our bid for up to £21K funding for our Neighbourhood Forum. The timing was very tight because the early November date, when the bids had to be in, had gone past and we only heard about 7. Website this funding opportunity after this date. Caroline got in touch with Alison Cremin at the Department for Communities and Local Government and she gave an extra week but Camden had to approve our bid first and send it on to her. Caroline asked all of us to send her emails in support of the Statement of Support she had written. Many of us did this and she was sure this helped our bid. It was very touch and go but now we are level pegging with the other groups that have applied.

These are the emails received:

Ed Watson 5 Dec 2011

Assistant Director Regeneration and Planning Culture and Environment

London Borough of Camden

"Following our various conversations I am pleased to say that Camden is able to support the bid on the following grounds:

 That Camden fulfil the 'accountable body' function for any grant money that might be allocated to KTNF by CLG (Communities and Local Government)

• That there is also a commitment from Camden to provide officer support to help KTNF understand the strategic planning context in which any emerging Neighbourhood Plan (NP) would be operating. Camden may provide officer oversight at key stages of the process.

 In agreeing to support the bid Camden does not formally recognise KTNF as the Neighbourhood Forum for the area (although their interest has already been registered alongside other groups from across the Borough). Decisions on this will be taken through a separate process."

Alison Cremin 8 Dec 2011

Department for Communities and Local Government "I can confirm that we will now include your bid supported by Camden with the other bids we have received - we have not taken final decisions on which applications are successful and we'll let you know about that in due course."

Any funding we may receive will not stretch to paying for planning or architecture specialists. However, we will need funding to produce our Neighbourhood Plan in a presentable form and for marketing and publicity before the referendum. In addition we can't go on asking for free rooms and halls for meetings

and there will be many other expenses. Camden will hold the funds (should we get them) and they'll dole them out to us in chunks for specific purposes.

There were no questions about the current position on funding and the meeting thanked Caroline for the update.

Caroline asked if anyone could provide help in designing and putting together a website for KTNF. There were no immediate volunteers. Everyone attending, particularly those representing local associations, was asked to think of any volunteers who might help and let Caroline know. [It was suggested that there might be some help on model websites on the Camden Council website].

8. Any other business

'Kentish Town: Shaping the Future' Camden's Plan Caroline Hill mentioned this document and possible confusion with the KTNF. It was agreed that it was a useful document with some good suggestions and that it should be looked at by the newly elected Committee at its first meeting.

Date of first Committee meeting

A date was proposed for the first meeting of the Committee of Thursday 2 February 2012 at 7.00PM at the offices of Transition Kentish Town. Fortess Road. Caroline would circulate confirmation and details to those elected to the Committee in due course.

Caroline Hill asked the newly elected Committee for permission to continue performing the role of Chair of KTNF until the Committee meeting when elections for officers of the Committee will take place. The Committee agreed to that proposition unanimously and thanked Caroline for all her work to date.

To cover the concerns outlined in section 2 above about the 'triangle' area it was suggested that Mary Cane should be co-opted to the KTNF pending discussions with the other Neighbourhood Forums setting up in the area.

ANNEX A

List of attendees from signed attendance sheets Patsy Ainger Torriano Cottages Association Tom Allen Transition Kentish Town Cllr Meric Apak Town Councillor Hilary Barnes Inkerman Area RA Diana Baynes Jeff Baynes Beattie Blakemore Cllr Paul Braithwaite Cantelowes Councillor Alice Brown Transition Kentish Town Mireille Burton

Action points from the minutes

ACTION	BY WHOM	BY WHEN
Volunteers to help with design	All members of KTNF	As soon as possible
of KTNF website to be sought		
Committee to hold first	All Committee members	2 February 2012
meeting		
'Kentish Town: Shaping the	KTNF Committee	2 February 2012
Future' document to be		
considered by the new		
Committee		
Seek to engage more local	KTNF Committee	Ongoing
businesses in KTNF		
Constitution to be amended	DJ	2 February 2012
as agreed		
	1	1

Richard Burton

Mary Cane Sean Dunn Boma Garden Centre John Woodcock Leighton Road Neighbourhood Anthony Dunne Clarence Way & Castle Rd TA Assoc Roy Fox Willingham Close TRA Jenny Wright Leighton Road Neighbourhood Assoc Isky Gordon Bartholomew ARA Norma Wynter Celia Goreham Bartholomew & Kentish Town CAAC THE DRAFT CONSTITUTION OF KENTISH TOWN David Goreham Batholomew & Kentish Town CAAC **NEIGHBOURHOOD FORUM** Cllr Georgia Gould Kentish Town Councillor 01.01.2012 John Grayson Earth Natural Foods Rod Harper KTRA Cllr Jenny Headlam-Wells Kentish Town Councillor 1. The Area of the Forum Clare Healv Caroline Hill Kentish Town Road Action 1.1 The Area of the Kentish Town Neighbourhood Elizabeth Hill Kentish Town Road Action Forum is subject to change by the process outlined Debby Hyams Inkerman Area RA below but at the outset effectively encompasses the David J Inkerman Area RA & KTRA area of Kentish Town as traditionally understood -Gill Jacobs Transition Kentish Town from the north it runs from the east of Highgate Road, Derek Jarman DMC Chair Housing the east of Fortess Road and the west of Brecknock **Cllr Phil Jones Cantelowes Councillor** Road. Then, to the east of Kentish Town Road, it runs Richard Lansdown along the west of Brecknock Road and the west of Rosemary Lewin Kelly Street RA Camden Road to the bottom of the triangle below Belinda Low Home Start Camden Road Station in the south. It then runs up Alan Morris Prince of Wales Road RA along the east of Camden Road, across Kentish Town John Nicholson Inkerman Area RA & KTRA Road and along the north of Hawley Road. On the Hari Phillips Bermondsey Neighbourhood Forum west of Kentish Town Road it runs from Clarence Way Zoe Polva-Vitrv up along the railway lines, encompassing Regis Road David Prout and Arctic Street to join Highgate Road in the north. Lindsey Purchall Kentish Town Road Action Patrick Quinn 1.2 A map of the area showing the boundaries is Paul Seviour Inkerman Area RA attached to this Constitution. William Upton

APPENDIX 3

- Gill Walt Bartholomew Area RA
- David Watkinson St Luke's

1.3 The Area of the Kentish Town Neighbourhood Forum is one that that local people traditionally consider Kentish Town. Kentish Town is an identifiable area with a sense of community that we would like to foster.

1.4 The Area has also been identified because Representative Residents Associations, Conservation Area Advisory Committees, Tenants Associations and amenity groups, such as individual local businesses, Kentish Town Community Centre, Transition Kentish Town and the Church and individuals are joining together, in addition with other Local Organisations, to create this Neighbourhood Forum and accordingly have some sort of mandate. They are described as Representative Local Associations (RLA), Local Organisations (LO) and Individuals in this Constitution (see Appendix A).

1.5 Membership of The Neighbourhood Forum shall be open to all residents living in the Area and all businesses operating in the Area and all people wanting to live in the Area.

2. The Purpose of the Neighbourhood Forum

2.1 The Neighbourhood Forum is set up under the provisions of the Localism Act. The main purpose in that Act is to produce a Neighbourhood Plan to further the social, economic and environmental wellbeing of individuals and organisations in the Area. We may wish to be more ambitious and act in many other creative ways to support and improve the Area.

2.2 Our tasks and objectives are outlined in our General Policies and Objectives which will be developed in the months following our first Annual General Meeting.

2.3 We will support and coordinate the views and actions of our constituent groups – Local Representative Local Associations and Local Organisations and Individuals. We will work with Camden Council.

2.4 Kentish Town Neighbourhood Forum will be run respecting all differences including gender, age, race and ethnicity, religion, sexual orientation, disability and income.

3. Membership and management

3.1 Representative Local Associations, Local Organisations and all residents living in the Area are automatically members and entitled to come to and vote at Annual General Meetings and Special General Meetings. Local councillors will be honorary members who do not have a vote.

3.3 Annual General Meetings will be held in January to elect a Committee and to agree and lay down General Policies and Objectives.

3.4 Special General Meetings can be called by a majority of all committee members or by 30 members requesting one by e-mail or letter to the Secretary.

3.5 The Forum Committee, consisting of up to 15 members, will be elected at an Annual General Meeting from members of Representative Local Associations, Local Organisations and Individuals, with the majority being from Representative Local Associations, ie. 8 members from RLAs and 7 members from LOs and Individuals. The quorum for The Forum Committee meetings will be 9 representatives of Representative Local Associations, Local Organisations and Individuals with the majority being from Representative Local Associations. The Chair will hold a casting vote if necessary

3.6 Officers: The Forum Committee will elect a Chair, Vice Chair, Secretary and Treasurer who will serve for one year and be subject to re-election at an Annual General Meeting.

3.7 The Forum Committee will meet at least quarterly to carry out the General Policies and Objectives decided at an Annual General Meeting or a Special General Meeting.

3.8 Sub-committees or working parties can be appointed by The Forum Committee to carry out specific tasks, consider policies and to advise The Forum Committee.

3.9 Co-option: The Forum Committee can co-opt up to three additional members per year. Co-opted members will have the same voting rights as all the other members of the Committee, in keeping with the RLA majority balance. They will be able to stand as officers.

3.10 Minutes of General and Forum Committee meetings will be taken by the Secretary and circulated by e-mail to registered members within 3 weeks of meetings. The Minutes will be available for anyone to read in Kentish Town Library and will be posted on the website.

3.11 Registered members: If people wish to be consulted, receive notices of meetings and Minutes they can register with the Secretary by e-mail.

3.12 In order to have and demonstrate authority to speak and vote for the area Representative Local Associations and Local Organisations will be required to submit to The Forum Committee, annually and in writing, proof that they are representative and have a mandate for the views of their members. This proof will consist of a description of their membership and in what way they have such a mandate or legitimacy to speak for their areas, whether by consulting their members or, for example Kentish Town Road Action or the Kentish Town Business Association, being demonstrably a voice for other organisations or businesses.

4. Notices

4.1 Notices about General Meetings will be circulated and published 14 days before the meeting by a posting on the Kentish Town Library notice board as well as by e-mail to all registered members. If we can afford it, or it can be run as editorial content, we will announce meetings in the local press.

5. Finance

5.1 The Forum Committee will open a bank account. Chair, Vice Chair, Secretary and Treasurer will all be signatories for cheques that will require two signatures.

5.2 If it is possible that any liability could attach to members or officers of The Forum Committee we will investigate and arrange insurance or some sort of limited liability status.

6. Amendment of the Constitution including the Area of the Neighbourhood Forum

6.1 Amendment of the Constitution will be by a majority of The Forum Committee ratified by a majority at a General Meeting. This also applies to any winding up of Kentish Town Neighbourhood Forum. Any balance left in any account held by The Forum Committee will, subject to statutory regulations, be distributed equally to the constituent local organisations.

6.2 If local people or organisations wish to change the Constitution, or General Policies and Objectives they should give due notice of this to the Secretary 21 days before the General Meeting so this proposal can be circulated.

6.3 The law as drafted says that Kentish Town Neighbourhood Forum will be valid for five years. We will take whatever steps are needed to renew our existence.

APPENDIX 3

7. Register of Committee Members' Interests

There will be a Register of Committee Members' Interests kept by the Secretary and open to inspection detailing any financial involvement or interests paid or unpaid in the Kentish Town Neighbourhood Forum Area.

APPENDIX A

Representative Local Associations as at 01.01.2012 (Description: Within the Neighbourhood Forum Area: Residents Associations, Tenants Associations, Business Associations, Conservation Area Advisory Committees)

Kentish Town Road Action – KTRA

- Kentish Town Business Association KTBA
- Highgate Road Residents Association
- Leighton Road Neighbourhood Association LRNA
- Bartholomew Area Residents Association BARA
- Bartholomew and Kentish Town CAAC
- (Conservation Area Advisory Committee)
- Inkerman Area Residents Association IARA
- Prince of Wales Residents Association POWRA
- Kelly Street Residents Association KSRA
- Castle Road Residents Association
- South Kentish Town CAAC
- Hadley Street Residents Association
- Torriano Cottages Residents Association
- Kennistoun & Willingham Tenants and Residents Association
- Clarence Way Estate Tenants and Residents Association

Local Organisations as at 01.01.2012 (Description: Within the Neighbourhood Forum Area: Individual local residents, community centres, environmental groups, individual local businesses, schools, churches, GP surgeries, Police, Fire Services etc)

St Luke's Church, Oseney Crescent Transition Kentish Town Kentish Town Community Centre 55 Holmes Road Boma Garden Centre Earth Natural Foods

Individuals as at 01.01.2012 Richard Burton Mereille Burton Richard Lansdown Sara Feilden

61

APPENDIX B

Website: We aim to establish a website on which the Constitution, notices of meetings and Minutes will be posted and discussions can take place.

Footnote: Rationale for the Constitution of the Forum Committee. The Constitution has been drafted to ensure that control of the Forum cannot be taken over by unrepresentative groups: eg. one particular interest group.

KENTISH TOWN NEIGHBOURHOOD FORUM DRAFT STATEMENT OF GENERAL POLICIES AND OBJECTIVES 01. 01. 2012

To be put up for formal adoption at a General Meeting.

A. The Neighbourhood Plan will specify the preservation of existing heritage buildings and will identify vacant and underused sites such as areas for possible sensitive development that will, within the Local Development Framework, include affordable housing.

B. We will go into considerable detail about what we want and do not want. We will press for the preservation of land used for public purposes and services

C. Environmentally we will press for the council and others to improve the local street environment, to respect green issues, sustainability, the preservation and improvement of green open spaces and playgrounds.

D. Economically we wish the area and especially the High Street to flourish and maintain a good range of shops with the emphasis on smaller enterprises rather than branches of national or multinational firms.

E. We will support the efforts of Kentish Town Road Action in opposing change of planning use that will spoil Kentish Town Road within the Forum area and we will press for continuing environmental improvements to the High Street. We will support local groups in dealing with licensing applications.

F. We wish to maintain and generate greater employment in the area and will work with appropriate organisations to that end.

G. We wish to emphasise social benefit, community links, services for young people, reducing crime, generating neighbourliness and companionship especially for older people or housebound people.

APPENDIX 4

An MoU was signed between Kentish Town Neighbourhood Forum and Dartmouth Park Neighbourhood Forum on 27 August 2013. A copy of the signed memorandum can be seen opposite and overleaf.

MEMORANDUM OF UNDERSTANDING between Kentish Town Neighbourhood Forum and Dartmouth Park Neighbourhood Forum

Background

1. This Memorandum of Understanding is between Kentish Town Neighbourhood Forum ("KTNF") and Dartmouth Park Neighbourhood Forum ("DPNF"). Both KTNF and DPNF are set up under the provisions of the Localism Act 2011, and each is developing a Neighbourhood Plan setting out its aims in respect of the development of its Neighbourhood Area in accordance with the provisions of that Act.

Areas of mutual interest

2. We both recognise the effect that any development on or near the boundary between our Neighbourhood Areas could have on both areas. We recognise the benefits of working together to ensure that any such development area (an "area of mutual interest") meets the aims set out in both our respective Neighbourhood Plans.

3. Examples of such areas of mutual interest include the following:

- the land owned by J Murphy & Sons (the "Murphy Land");
- Kentish Town Industrial Estate (accessed through Regis Road);
- our mutual borders in Highgate Road, Ingestre Road and Acland Burghley School and any matters relating to La Swap.

Collaborative working

4. This Memorandum records our intention to work in a collaborative way in respect of any areas of mutual interest.

5. We will seek to agree how we will work with each other and other bodies in respect of each area of mutual interest.

In working collaboratively, we will:

- exchange relevant information and data;
- collaborate on research and development;
- generally pool our expertise and resources to avoid duplication;

APPENDIX 4

- consult with each other in respect of policy initiatives of mutual interest; ٠
- ٠ jointly liaise with other bodies and organisations who could be impacted by the development of an area of mutual interest (such as the Gospel Oak Business Improvement Partnership in respect of the Murphy Land); and
- ٠ communicate our collaborative work together to local government, partners and the public.

Liaison and review

7. The relationship between our organisations will evolve over time and we will keep this Memorandum under review.

8. In particular, we will periodically review and agree areas of mutual interest, by considering each organisation's strategic priorities. As other areas of mutual interest emerge over time, we will if necessary develop new collaborative programmes to address them.

Governance of this Memorandum

9. The Chair (or other relevant officer) of KTNF and DPNF will sign this Memorandum.

10. We agree that there should be a joint annual meeting of the Chairs and officers of KTNF and DPNF to discuss and review all areas of mutual interest and to monitor overall progress under this Memorandum.

11. In addition, the Chairs or other designated officers or members of KTNF and DPNF will meet and communicate as necessary to progress particular areas of mutual interest.

12. Although this Memorandum is not legally binding, both parties agree they will in good faith cooperate and collaborate as set out in this Memorandum of Understanding.

Signed by and on behalf of KTNF

Caroline Hill - Chair-K.TNF

Signed by and on behalf of DPNF

Hann

Date 27.8.13

APPENDIX 5

KENTISH TOWN NEIGHBOURHOOD FORUM WALKABOUT AND GUIDANCE CRITERIA

This note is to provide an idea of things to look out for and make note of during the walkabouts. It is not intended to be an exhaustive list or guide as we will all think of things and see things during the walkabout that we probably haven't thought about.

However it will be useful to have some consistency of approach so that we can combine the information from all the walkabouts into a record or audit of the Kentish Town Neighbourhood Forum Area. Ultimately it will also feed into our Neighbourhood Plan.

It is not intended to re-invent Conservation Area Statements or nationally Listed Buildings but complement them.

Suggested headings for things to note

Empty and derelict sites

eg tower block Section House next to the Police Station in Holmes Road

Potential development sites

eg single story garage blocks, car parks, spaces above public buildings eg above the Fire Station which are capable of being developed or having permission applied for to develop, other large spaces which may be in current commercial use but could in the future become vacant and have planning permission applied for.

- Empty shops
- Empty houses
- Disused public conveniences
- Buildings etc to be protected and considered for local listing
- · Communal or public art, including sculpture, murals, 'Banksy' style art eg sculptural group between Alpha Court and

Monmouth House, Raglan Street; 'Kentish Town' painted sign at Kentish Town Station

Historic street furniture

eg The canopy outside Kentish Town Station, Crimean war cannon street bollards between Raglan and Inkerman Streets

APPENDIX 5

Shop frontages and signs

eg Dawson & Briant, Blustons, (both already English Heritage listed) E Mono on Kentish Town Road

Historic pubs

Churches

• Notable buildings not in Conservation Areas eg Pizza Express building

• Buildings known as the home of significant people in history, science etc - suitable for a local 'Blue Plaque' scheme

• Open land/open spaces/green spaces eg parks, communal gardens, playgrounds, sports amenities

'Public Realm' issues

improvements to public space

• improvements to pavement space, eg. Holmes Road

• opportunities for increasing biodiversity, eg. street planting

Hubs

We would also like to identify possible 'hubs' which distinguish Kentish Town from elsewhere eg Arts, Industrial, Media concentrations

REPORTS ON WALKABOUTS BY PARTICIPANTS

All following four walks written by one participant: Kentish Town Walkabouts

Walk 1

Notes for this fascinating walk were compiled by the walk leader following review with the group at the end of the walk. However some additional comments are:

A beautiful walk. This was definitely the most attractive of all the walks. There is lots that has been done in this area that could offer inspiration to enhance the attractiveness of other locations. For example, blocking off of Lupton Street to create a pedestrian area. Could something like this not be

65

done with the horrid rat run of Anglers Lane? !!! This could eliminate the major arterial flow whilst allowing gentle access by residents.

Some lovely public gardens have been created at the church on Lambourn Close and in Montpelier Gardens. These gardens are attractive, mysterious/ secluded and welcoming rather than being off-putting and intimidating (compare for example the harsh metal railings, concrete and acres of tarmac at the public garden in Clarence Way. Perhaps these could also set an example for what could be done on the Raglan Estate to make that green land more inclusive, attractive and useable rather than just eradicating all green space under bucket loads of "residential units". Raised herb planters – good for the elderly. Vegetable planters – create local involvement.

This walk really emphasised the beauty of Kentish Town's heritage aspects. It was shocking to see how the oldest houses have been so badly treated (Village House and xxx, both on Fortess Road) and how much disregard is paid to our vanishing cobblestoned streets. Can we preserve them PLEASE!!!

Walk 2

Street: Grafton Road Number: 55 East Fleet House

Comment: Change of use application on street lamppost from B1 (office) to C3 (residential -9 units). App no 2012/1535/P but no date appears. Do we really want to see the loss of this historic commercial venue?

Street: Holmes/ Grafton Road

Comment: Council refuse/ repair depot is disgusting. Looks like a Stalinist block – needs attention. Is it's space used effectively? What more could be done? A prime sell-off asset? **Street:** Arctic Street

Comment: There should be a pedestrian access to Regis Road – there always used to be one and we were told it was closed by the owner of Regis Road who put up the locked gate a few years ago after a row with the council

Street: Arctic

Number: 5

Comment; A resident (Colin Keerans) voiced interest in our work/ group. He lives with his brother who has lived there 60 years, and their mother before that. He was interested in the work of the Forum – a potential participant?

Street: Holmes Road

Number: 78

Comment: A useless unused space outside this council building looks like a couple of wide steps – waste of space and ugly

Comment: Following the Magnet development there will be too high a proportion of student accommodation in this area **Comment:** Wall of garden to council flats (opposite Magnets) is horrid – a fence would enable all to enjoy a view of the gardens Comment: Spur off Holmes Road is horrid, most uninviting - it needs attention. It used to have a pedestrian access through the gate which was always open and would probably have been a right of way. As with Artic Street this was also locked by the owner of Regis Road. It should be reinstated. Street: Holmes Road Number: 41-43 Comment: The homeless hostel is not believed to be listed – should the facade not be preserved? Street: Holmes Road Number: 28 Comment: An empty council building. Alan Morris said it was sold to a private investor some 15 years ago but it seems to be empty/ unused - why? Street: Holmes Road Number: 20 and 21 **Comment:** Two very attractive residential homes which are not believed to be listed - they should be preserved Street: Raglan Number: Catholic Junior School Comment: The grass area next to their new development is not attractive – looks like it's becoming a dustbin for the street Street: Raglan Number: Raglan estate Comment: It's a good idea to make better use of the space of the garages - HOWEVER it was horrifying to hear the gleeful chorus of 'build on it' for every inch of play area or grassy spot on this estate - and to hear people wanting to 'punch a hole' through the wall to KT Road. This is a quiet and tranquil relief at present – why can we not make the green areas more inviting for all people to come and sit and be tranquil rather than just concreting and urbanising over the lot! Let brown sites be browned - but hands off our greens! Street: Raglan Number: 1, Raglan House

Comment: This building faces a conservation area. The street already has 2 tower blocks following 'slum clearance' of the east side of the street, and which are quite out of keeping with the area. Are we to have another tower on this valuable site? What can be done to save the aspect? Do we want to? **Street:** Anglers Lane

Comment: This is a disgusting, ugly, dangerous, rutted rat run. There have been endless desires to reinstate the left turn at the end of Prince of Wales

Road – 'everyone' says 'it can't be done'. Why!!!!! Camden Council say it's not their responsibility. TFL is large, faceless and disinterested. Why do we have to accept this horrid status quo? If nothing else, experiment with reversing the direction of the one way – that would enable residents and emergency services to have access whilst removing the POW/ KT Road South/ North rat running which is getting worse with the ingress of French School parents etc. A startling number of residents don't have cars and don't like their streets being rat runs **Comment:** Long drawn out but successful battling

by individual local residents has successfully stopped the loading bay being used for constant unloading by artics for some 4 years. This must NOT be allowed to restart.

Comment: The road surface is terrible following Lakeland's occupation of Raglan Estate as a depot for heavy vehicles such as scaffolding lorries which parked daily on Anglers until a few weeks ago. Lakeland appear to have done NOTHING to reinstate either the road surface, or the destroyed garden of Alpha Court

Street: Anglers Lane

Number: 1-2

Comment: This is a hideous uncared for rented blocks of flats above the Co-op loading bay. It needs to be better presented to enhance this historic lane. **Street:** Anglers Lane

Number: 26

Comment: This is a council owned site. Some years ago there was a plan to develop it as a residential plot (unbeknown to the current tenant, Health and Herbs). Presumably this becomes part of the Raglan House development site, which could conceivably be integrated even with the Raglan Estate

redevelopment as they are contiguous sites. What is to stop some unscrupulous council/ private buyer from landing a sea of disgusting concrete over the whole site?

Street: Regis Road/ Kentish Town Road

Comment: This is a horrid junction which spoils the gateway to Kentish Town. It needs improvement to make it more attractive and pedestrian friendly. What a pity that the view over Hampstead Heath cannot be seen across the bridge.

Street: Highgate Road/ Kentish Town junction **Number:** Bus stop

Comment: The bus stop outside the car wash is horrible – crowded with nowhere for people to stand while pedestrians are passing. It is not easy to see how queues can stand – must be a nightmare for elderly people waiting for a bus, especially when it's full and when it's raining and vehicles splash up water

Street: Alleyway next to Bull and Gate pub

APPENDIX 5

Comment: An evident redevelopment site. The street has much unloved cobbles – what can we do to help preserve them in the event of rebuilding? **Street:** Fortess Road/ Highgate Road **Number:** Tally Ho appartments

Comment: A complete disgrace. This unscrupulous builder has thrown up a very nasty cheap block and having no takers for his retail units, has not even finished the building which is boarded up with no lintels and cladding falling out of the ceiling line. This horror, looking like a derelict site, really spoils Kentish Town.

Road: Highgate Road

Number: Murphy's Yards

Comment: The view from Highgate Studios car park is stunning. I have never before realised the extent of these industrial lands. If put together with Regis Road, we have a site the size of a residential city. It's interesting that the proposed Forum area seems to cut across the Murphy's site. However some greedy transactor of the future may well see the potential in flogging off a job lot. Do we need to consider the future of these industrial lands as a whole?

Walk 3

All comments and ideas were efficiently collected by the walk leader who will supply Caroline H with the consolidated list.

Walk 4

Street: Prince of Wales Road

Number: Just west of entrance to flats

Comment: Appears to be a lamp post with no top part – is it suitable for removal?

Street: Clarence Way

Number: 57/ 57A

Comment: This converted pub has lost all its charm – it looks disgusting with a type of boarding at the windows. It looks like a temporary encampment. The entrance on Hartland Road (Number 57 – 1949 Bar) will, apparently house a bar – licence being applied for

Street: Clarence Way

Number: Council Estate

Comment: Many of the facilities appear to be unused and/ or not useful (eg crazy golf). There is lots of space within the estate which is already concrete or tarmac which could be built upon without destroying green space

Street: Kentish Town Road

Number: Back of old tube station

Comment: There is an ugly old roof (looks like it's made of asbestos) easily viewed from Clarence Estate. I have investigated and it appears that it is part of the Cash Converter facility used for storage of their resale/ buy back stock. This could be a prime

67

private development site of the future. **Street:** Kelly

Number: dead ending

Comment: An unattractive end to such a delightful street. Could this not be improved by planting trees along the ending?

Street: Rochester Place and Rochester Mews **Comment:** A great expanse of cobbles which are uncared for and have been badly treated by utilities digging up and replacing with tarmac/ concrete patches and strips. They need to be refurbished and preserved.

Comment: There is an unused (sign)post outside the side of 59 in Rochester Mews that should be removed

Street: Rochester Road

Number: 59

Comment: This is a very large and attractive Victorian (?) semi that has been converted into flats (bedsits?). The eastern half appears to be empty (and no lights seen on at 8pm on 24th April). The property is badly in need of repair and some of the plasterwork appears to be detaching. The property has a large back yard and with 3 garages. This would be a very large development site if the house was allowed to fall down. Is action needed to preserve/ protect it?

Street: Rochester Street

Number: West side of 56

Comment: A strip of 4 garages. Cor! What a prime development site

Street: Camden Road

Number: 79

Comment: This large council complex is on the market as a development site. It is a very large site. Can we do anything to ensure we get something in keeping with the area and its use rather than a huge faceless, scruffy blot? Is it worth listing any of the facade? Too late?

Street: Camden Road

Number: Under the bridge, west side just past station

Comment: Old water fountain is uncared for and looks derelict, filthy and off-putting. Let's have it reinstated/ cleaned or removed

Street: Bonny Street

Number: 17-19

Comment: Broken stump of old lamp post has not been removed – it's next to the new one. Let's have it out.

Comment: Someone in the group came up with idea that Camden should be made a World Heritage Site (!!!) for Railways **Street:** Castle Place

Comment: WHAT a dump!

KENTISH TOWN NEIGHBOURHOOD FORUM – WALKABOUT AREA 1 - 21.04.2012 CC

Street Name: Falkland Place

Comments: The play area is well intentioned and appreciated but the edges of this space are unresolved and the houses at the Falkland Road end are very exposed.

Street Name: Fortess Road – Gottfried Mews Comments: A block of garages up for sale and a derelict workshop at the Raveley Street end suggest possibilities. Whatever happens here a number of properties depend on the mews for access. The south end to Raveley Street is most potent.

Street Name: Lupton Street, back of flats on south side by Brecknock Road

Comments: Where the Victorian terrace was demolished to make way for the flats it has been suggested that accommodation could be built over the small parking area.

Street Name: Montpelier Gardens

Comments: This large open space is vaguely defined and can be threatening because it is not 'supervised' by buildings directly opening on to it. The situation could be helped by the new crèche but more buildings could helpfully encroach on the space. The protection to the old house windows is very hostile

Street: Leighton Crescent gardens Comments: One of the best spaces in the area – properly guarded by buildings around it.

Street: Willingham Close, Leighton Road Comments: The main space to the south side of the main block is one of the better spaces in the area, but there is a sense of wasted space at the east end with the large triangular site. Modern cars make garages less important now and this space could have another use and could certainly take more than single storey buildings. The space on the north side of the main block has been suggested as possible new accommodation with parking below.

Street: Falkland Road garage site to the rear of properties fronting Lady Margaret Road Comments: The garages are to be auctioned in early July. The planning brief is for residential accommodation and the site is suitable. Affordable housing would be valuable.

KENTISH TOWN NEIGHBOURHOOD FORUM – WALKABOUT AREA 2

Street Name: Kentish Town Road Premises: No 310 Comment:The car wash between N0 310 Kentish Town Road and the entrance to Regis Road Business Park is inappropriate. This could be developed with a tall building, a mixture of retail and accommodation (including social housing flats). This would create a more suitable view approaching Highgate Road. The exposed end wall of No 310 onto which an advertisement is possibly planned, would be obscured.

Street Name: Kentish Town Road

Premises: Entrance to Regis Road Business Park Comment: The sign listing the businesses on Regis Road Business Park is unsightly and inappropriate as an approach to the main High Street. This could be more suitably placed lower down and further into the entrance or on the existing lower wall and still be visible. Also a sign announcing Kentish Town could replace the present sign or, if the present sign remains, placed on the top of the sign.

Street Name: Leighton Road

Premises: No 18 Meeres Engineering Site Comment:Meeres Engineering has lorries parked along the wall overlooking the railway. The tops of these lorries can be seen from Kentish Town Road and look unsightly. Some form of screening would give a better view up Leighton Road from Kentish Town Road especially from the Canopy.

Walk 3 Saturday 21st April 10 – 12

a) Bartholemew Road: Post on right hand side near junction with B. Villas not used. Remove.

b) Tree in front of No 12 Daed. Couyld be removed.c) BT junction box outside 35-37 no front. Dangerous wires exposed

d) Self seeded sycamores in front gardens Nos. 50 and 52 need to be removed.

e) Bollard on top corner of B. Rd could be replaced as smashed.

f) Sandall Road entrance to railway could be reinstated. We liked the fact that there was a working phone box next to the School.

g) Paving at corner of Torriano Avenue and Camden Road needs repair.

h) Torriano Avenue is One Way. All thought this should be 2 Way.

i) Hampshire Street: keep small industrial units and repair buildings. Concern about proposal to build flats 7 storey high at No 3.

a. Corner block of Longmeadow was a rent office and could be converted to a flat.

j) We all agreed that the tree planting in the whole area was excellent.

k) Leighton Road has a wonderful Victorian post box.l) Paving is missing on the corner of Leighton Road

APPENDIX 5

and Bartholemew Road. This was a concern throughout. Tarmac instead of paving and in some places filling in patches where there had been cobbles (see (y)

m) Bartholemew Road: No 109 used to be a Community Centre (one of our walkers worked there). Now light industry but is a perfect place for a new centre/youth club etc.

n) Entrance from Busby Place to play are could be regenerated. Ugly and unused land (but may be because of possibility of anti social behaviour o Small businesses on corners of B. Road and Gaisford Street; keep as business but clear up and re-design site

p) Who owns the lock up next to the railway lines and could it be demolished? The whole of that corner could be regenerated/redisgned to provide a view of Heath and the Church, which could also do with a scrubq) Gaisford Street: The grey building belonging to the national grid is hideous. Mural? Ivy?

r) There is a prime development site in GaisfordStreet near the junction with Hammond Streets) The District Housing office at 55 is vacant

t) Hammond Street: replace the York stone; rebuild the wall along the side of the road

u) Hammond Street, on the left, between Caversham and Islip St, is a garage/garden site. Is it used or useable?

v) Is 21 Islip Street vacant? It is falling down as is its neighbour.

w) Could the route to the Station be re-opened, alongside a new regeneration/development plan for the utterly wasted area at the back of the shops in Frideswide Place.

x) Garages in Wolsey Mews look unused. Could they be demolished and site utilised for new build/other.y) Replace cobbles where tarmac used as infill.z) Shoe repair shop is very good but needs some

z) Snoe repair snop is very good but needs some repair to first floor.

WALKABOUT AREA 4

1. I applaud your brave, imaginative and successful work getting the KTF up and running, well done. I'll try to get to your next meeting, please keep me posted.

2. The walkabout I joined was well organised, well attended and useful. I was impressed by the group you had brought together - a very good mix - and the discussions we had.

3. Three points then:

A. I thought it was very good to note and consider individual buildings of some value and quality, for the various reasons we discussed. It's so important to

69

identify and record key local buildings, I think your NP will help with this, and too the Local List particularly I guess the opportunity to record local residents subjective appreciation (maybe for reasons of local history or association) in addition to more objective architectural reasons.

However I became very strongly aware walking round the Clarence Way estate, Hawley Road, and Camden Road, that actually one of the big challenges we face is the planning values (or lack of) in our public realm.

EG we noted the huge, unnecessary width of the Clarence Way road by St Silas church - as I remember 3 or 4 lanes wide in addition to parked cars either side. Justified I'm sure when Clarence Way was a main through route - but it hasn't been for I guess 50 years or more. So we've been cleaning this expanse, resurfacing it, signing it for all that time - when it's hardly used by cars at all. Surely everyone would prefer - at the very least imaginative - wider pavements and a line or two of trees, or possibly even an extension of the open space there by 4 or 5 metres.

And EG we noted the two close sets of high railings on this open space - one round the whole area, one just inside round the pitch - and the high, stark, prison-like lights. From Clarence Way and Castlehaven Road the space looks unfriendly and hostile - no wonder it's empty much of the time. Again this is an example of a space which has a designated use, and is laid out and managed functionally to deliver that use - just like the road mentioned just above - but without real thought or imagination. For me, such a large space which appears so unfriendly is not just a wasted resource, it's a negative influence. The lack of thought about what local residents and passers by may think says to me 'you don't matter' and 'we know best'.

I could go on with many other depressing examples of land use nearby, pretty much all of which can be laid at the door of the council. Illthought out car parks and the never-used crazy golf area, owned by the Housing Department are just across the road from the afore mentioned Highways territory and the Parks Department's open space.

Each of these is in a very limited way acceptable functionally each does what is expected. But the lack of concern about residents perceptions, the lack of joined up thinking (as each council silo focuses on its own narrow brief), the lack of efficient, effective use of valuable inner city space all cry out low aspiration and lack of interest in the public realm.

Apologies for this little rant ! But what I'm suggesting that in the NP you can highlight some of these shortcomings, and call for better, much better. In Clarence Way's case, there is now an estate regen plan, which may address some of this. But the points apply across the KTF area of course.

It is ironic that those in council housing - with the lowest incomes and the highest overcrowding - are surrounded by some of the least well planned and used local environments. A little thought, a little joining up of departments' property and resources, could go a very long way to making better use of council property, playing into an improved local neighbourhood.

B. While some of this can be addressed 'top down' through the new NP and LDF, and through enhanced capacity and skills in relevant council departments, some of this may I feel best be progressed and achieved by a different ethos in designing (or redesigning) such areas. I'd suggest this is something you can look at and influence in your NP.

The different ethos I'm suggesting is a 'coproduction' approach to local improvement. We identified problems like the above, and perhaps more obviously wasted space and missed development opportunities in and around many Housing department garages, car parks, storage sheds etc.

The traditional council approach might be to say surely we can get more housing in here, or more planting, or more play areas or community facilities and then to work up some designs and maybe consult a bit and then get on with it. In fact the bad use of space and the poverty of thinking suggests this was exactly the 'top down' approach which was used in the first place - had residents been asked where garages might best be placed, how much space should be tarmaced, what other uses should be included. I think we can be sure that the provision and configuration would have been more appropriate to residents' needs. And not only more appropriate, but also more useful, more appreciated, contributing more to quality of life. Unhappy places would have been happier.

So I would make a plea that in identifying opportunities in the NP for improvement or development you also consider - and I hope recommend - a more collaborative, 'co-productive' approach to agreeing what should be built where. If the residents who use the storage or the garages or the carparks are involved in developing the ideas for their replacements we all benefit from their local knowledge, from addressing what people say they want rather than some notion of what they need, and we are more likely to enhance the neighbourhood as a result.

C. Having written above about Clarence Way (tho I hope my points are of more general relevance) I have to end, as mentioned, by saying I'm not entirely

sure whether Clarence Way residents look to Kentish Town for the 'community forum' or 'neighbourhood', or whether they look more to Hawley Wharf and Camden Town. I honestly don't know the answer to this, but I guess the one caveat for my strong support for KTF is whether your area shd include Clarence Way or not.

Hope the above makes some sense. Obviously I hope your NP development sessions will look at these issues, not just the buildings we like and want to keep, important tho' that is. If useful for me to discuss I'm happy to.

WALK 4 WITH ALAN MORRIS Prince of Wales Road

Broken and disused Phone Box next to Chapel to be removed. 27 and 29 POW Rd. Neglected Council Property? **Healy Street** Needs cycle track Un-needed paint on road gate Outside 39 POW Rd Dangerous tree roots Corner of Clarence Way 'Tipping the Admiral' Good pub. Food and Beer Lewis St. Heybridge Estate To be redeveloped 5 storeys. Camden has a scheme. Residents are being consulted Corner of Hartland Rd Growing Project done by the Born Again Christian Church on the corner Harmood Grove. An example of infill. Mixed opinion as to how good it was. Harmood street Development site. Widford Estate Clarence way Imitation Gas lights. Worth the money Garages opposite park. Better use to build flats here? Many felt there would be a need to consult the Local Tenants Association. Same kind of space issues on the other side of Clarence Way and off Farrier Street. Many of the tenants' flats have so little storage space that they have to use the garages. Need to discuss which is better: garages or affordable housing? Needs to be a balance between what the residents want and what is good for the community. Could the gardens around the flats be used for a community gardening project? An idea that has been used elsewhere which engaged the unemployed youth of the community. Kelly Street 96 Traveller's Site

APPENDIX 5

- Could there be infill housing at the end of Kelly street?
- Mario's café to be put on a local activities list? Kentish Town High Street
- Sarah's Café Planning application in for 3 flats.
- Where will the rubbish bins go?
- Saint Andrew's Greek Church. Listed?

St. Pancras Way

- Opposite Old Underground Station disused toilets Dunn's Factory preserved?
- Ringley's preserved?
- Quasi Art Deco building preserved?
- Chichester Court. Is to be redeveloped. How is it going to be used?
- Dot's Music shop. Shop front to be preserved? Wilmot Place
- The Falcon. Preserved?
- (David J. suggested we had '5 Walks in Kentish
- Town' on particular themes. We all thought it a good idea).
- The garages on the Bernard Shaw Estate. Could they be used for more housing?
- 100 St Pancras Way. To be sold. Is it to be used for housing? Paul Braithwaite to find out.

Royal College Street

- Camden Road Station to be moved across the road for new high-speed railway. (None of us wanted the high-speed rail!!)
- Arch by the bridge. What is it used for?
- Should the old Pie and Mash Shop be preserved **Bonny Street?**
- The Stables owned by Network Rail 0800 830 840 What are they used for? Seem not to be in use.
- Pretty Terrace with set back door way.
- Canal backing property. Address on Camden Road. Has large car parking space. Space could be used better?
- 4 Prowse Place. Good example of redevelopment. Warren Evans.

Ivor Street.

Amy Winehouse lived here.

Jeffries Street

- The garages at the end of Ivor St. on the corner with Jeffries St.
- An ugly ending to an attractive area.

COUNCIL SITES THAT COULD BE DEVELOPED

- Garages at Alpha Court, Raglan Street
- Garages at Falkland Road
- Site within Gottfried Mews
- Garages at Willingham Close, Leighton Road
- Garages at Clarence Way, Castlehaven
- Heybridge garages, Hadley Street

RS. Reprint of man from to: aven one. Route enclosed of the walk 22 April 2012 (. Martway station area (ice labor emison mental notes.) (2) · Conservation area doesn't need enlanging. Fint gaven vary in tomaty. () Excilement & vecognize offert home in the area will many (on the corner of Fortune Walks Fortens road) vegnise protection. () Proximily of intustry and version bial property an seen oremptified in Forten grove as at the apothe works in Charles King stracet. both these areferingles of the developement of in Surthy and have over the years in Kertish Jown, (5) Zites for building: (5) Zites for building: Some falk land place how with 2 play areas and some green space. It was thought that there was forential to build some homes or this is porkshops and this should be studied further. The very early brukwork at the left of the southern enhance should be preserved carefuley. The the stew at willing have close is a garage aver the east of the sile as is being this and and could well be used, if ust told, for affondatole house p. The parking at the worth of the site is ideal for a Sevelopment of affortable flats over parking and Joer ust lend thelp to being old . ("there interned for that's the we noted the develict site at the entrance. overearpandy) Another garage tile which is the told by Canda i gottfine theirs which we could ust access, but from previous visits could be deal for affordable honing on has access from Forters ion but also 6. Curvonmental improvements opposite the Eleanor fortuner thool and avour It Benets church are

cont man fort. Environmental Develope mate.

school shewer as an example of how by avea can be produced. application. A way sown to the Railway lands and their developement would lend (7) . We were excilled by the variation as withhers pungeoning small in lustry and offices.

APPENDIX 5

Ì mode impressive. The coordination of safety, public ail and amenity with very good tealing and the children's play area related to the hursen Water at design a really pleasant than The Railway stabia avea on the other hard is in owe need of attention. The circulation to the platform's was criticused as was the look of the north facouse of the Stabian building and the appalling develiet area now occupied by a can wash company which is waiting to be developed. There is a near to either have astury done or to keep a watch on any planning themselves to a stridy. planking of plat forms was inggerted. of the open spaces in area one. It was stated that we must hang onto these yoaces taking it's accomb the continuing growth of the population and particularly children as well as an observed Taily increase of people in the area The to the The value of green space mas returned to cont,

loub. open spaces 3 by all members of the group. Such spaces as Montfellier gandens, Leighba grove, and Mand wilkes Court which it was agreed could make a wonderful ganden for ancouraging wild lip, melling beefourd butterflies ab a small collevena saving on the extensive mour The access to the ganden though be controled In some wave The group was very impressed by the gavens of Willing ham Close which should not be Seveloped and compliment a fine set of portwar buildings. (8) . It was agreed that the Form should develope good relations with the existing develope good relations with the existing organizations who have forbered planting In the various open spaces. An ownership andit should be considered. 9 The vetalisistry with Canden is concial and beads careful handling. (0.) Our group: - RICHTOR AND MREILLE BURTON gILLIAN TYNAMUL WILL UPTON · Cavoline will email LIZ HILL inculate reportete. LINDSAT PURCHALL 6 members of group. ETTANE MARKHAM OSMAN AMIN HANNAH WESTWOOD endosed :- our walk plan, RB. veport individuals with fur the supplement a copy of a stridy of affordable housing on the willingham site a munter of historical maps provided by gittion Tyndak. . copy of CNJ. 23 March is me of sea containers for affordable honoring.

KENTISH TOWN NEIGHBOURHOOD FORUM – WALKABOUT AREA 4

SATURDAY 21 APRIL 2.00 - 4.00 P.M.

Street Name	Prince of Wales
Premises Number	Junction with Anglers
Comments	Because there is no l Road, a disproportio Anglers Lane. Sugge Wales or reversing the standing issue.

Street Nar	ne	Prince of Wales
Premises N	lumber	Kentish Town West r
Comments		Opportunity to paint artwork like the "Car

Street Name	Castle Road
Premises Number	Rail arches opposite
Comments	Need to retain small arches, but there is them which could be

Street Name	Hadley Street
Premises Number	Lewis Street junction
Comments	Top deck of car park identified by Camden However, may be bet block behind, which a beyond, i.e. may not park site.

Street Name	Harmood Grove (?)
Premises Number	New development inc
Comments	We wanted to record development which is use of the site, also in front.

Street Name	Clarence Way
Premises Number	Railway bridge by pu

Lindsey's & Rosemary's Walkabout record Route 4.docx1 Author: Lindsey Purchall

APPENDIX 5

s Lane

left-turn at the end of Prince of Wales onate amount of traffic travels north up est reinstating left-turn from Prince of he one-way on Anglers- this is a long-

ail bridge

the bridge and perhaps use it for an mden Town" sign at Camden Lock.

Nos. 115 - 137

I businesses like those occupying the rail some dead space in front of one of better used.

k adjacent to block of flats already as potential development opportunity. etter to consider whole site, i.e. the lso connects to lower-rise blocks be as simple as building on the car

cluding hairdressing school

d this as an example of a good new attractively designed and makes good including a modern sculpture at the

Jb

<u>75</u>

KENTISH TOWN NEIGHBOURHOOD FORUM – WALKABOUT AREA 4

SATURDAY 21 APRIL 2.00 - 4.00 P.M.

Comments	Currently looks ugly with graffiti; could be re-painted

Street Name	Clarence Way
Premises Number	Empty space under bridge
Comments	Potential commercial use?

Street Name	Clarence Way park
Premises Number	N/A
Comments	Opportunity to make better use of space: reduce coverage of paths and paving; introduce community garden/vegetable plots; move current hard-surface play area further to one side. Currently viewed as a dangerous space so need to encourage more local people in to use it and take ownership of it.

Street Name	Clarence Way
Premises Number	Side of church opposite park
Comments	Garages below housing block and parking space in front – space could be used for housing units, and garages could be incorporated into block to form duplex apartments.

Street Name	Clarence Way
Premises Number	No. 41
Comments	7 garages with space in front – could be developed into 2-3 storey building.

Street Name	Clarence Way
Premises Number	Open space in front of Torbay Court Nos. 29 - 36
Comments	Currently occupied by a Crazy Golf play area. There is also a large green space and children's playground at the side, so suggest this central section could be used to build a 2- storey double mews-style housing development which could run all the way down to Kentish Town Road.

Street Name	Clarence Way
Premises Number	No. 1

Lindsey's & Rosemary's Walkabout record Route 4.docx2 Author: Lindsey Purchall

KENTISH TOWN NEIGHBOURHOOD FORUM – WALKABOUT AREA 4

SATURDAY 21 APRIL 2.00 - 4.00 P.M.

Street Name	Prince of Wales
Premises Number	Junction with Anglers
Comments	Because there is no Road, a disproportio Anglers Lane. Sugge Wales or reversing t standing issue.

Street Name	Prince of Wales
Premises Number	Kentish Town West r
Comments	Opportunity to paint artwork like the "Ca

Street Name	Castle Road
Premises Number	Rail arches opposite
Comments	Need to retain smal arches, but there is them which could be

Street Name	Hadley Street
Premises Number	Lewis Street junction
Comments	Top deck of car par identified by Camden However, may be be block behind, which a beyond, i.e. may not park site.

Street Name	Harmood Grove (?)
Premises Number	New development inc
Comments	We wanted to record development which is use of the site, also front.

Street Name	Clarence Way
Premises Number	Railway bridge by pu

Lindsey's & Rosemary's Walkabout record Route 4.docx1 Author: Lindsey Purchall

APPENDIX 5

's Lane

left-turn at the end of Prince of Wales ionate amount of traffic travels north up gest reinstating left-turn from Prince of the one-way on Anglers- this is a long-

rail bridge

nt the bridge and perhaps use it for an amden Town" sign at Camden Lock.

e Nos. 115 - 137

all businesses like those occupying the rail s some dead space in front of one of the better used.

n

rk adjacent to block of flats already n as potential development opportunity. etter to consider whole site, i.e. the also connects to lower-rise blocks t be as simple as building on the car

cluding hairdressing school

rd this as an example of a good new is attractively designed and makes good including a modern sculpture at the

ub

77

KENTISH TOWN NEIGHBOURHOOD FORUM – WALKABOUT AREA 4

SATURDAY 21 APRIL 2.00 - 4.00 P.M.

Street Name	Kentish Town Road
Premises Number	Southern stretch below Cash Converters (old KT South station)
Comments	This area looks scruffy and unappealing - could it be smartened up.

Street Name	Rochester Mews
Premises Number	Rochester Road junction
Comments	Empty plot with car standing could be used for development.

Street Name	Rochester Road
Premises Number	Carpet Right at Camden Road end
Comments	Large open frontage unused; could extend commercial premises down to main road.

Street Name	Camden Road	
Premises Number	Corner with St Pancras Way	
Comments	Large industrial unit up for sale by Camden - we could take the opportunity to suggest a use for it.	

Street Name	Camden Road station
Premises Number	Rail bridge
Comments	Disused half on north side – we could take the opportunity to suggest a use for it.

Street Name	Bonny Street
Premises Number	The Stables
Comments	Consider local listing for this building.

Street Name	Prowse Place
Premises Number	Warren Evans showroom and courtyard
Comments	We wanted to record this as an example of a good development which is attractively designed and makes good

Lindsey's & Rosemary's Walkabout record Route 4.docx4 Author: Lindsey Purchall

KENTISH TOWN NEIGHBOURHOOD FORUM - WALKABOUT AREA 4

SATURDAY 21 APRIL 2.00 - 4.00 P.M.

	use of the site.
Street Name	Jeffries Street
Premises Number	Junction with Prowse
Comments	Block of 6 garages w for accommodation.

APPENDIX 5

e Place

with car standing - could be developed

Lindsey's & Rosemary's Walkabout record Route 4.docx5 Author: Lindsey Purchall

79

The following are transcribed from sometimes scribbled observation sheets:

WALKABOUT AREA 1

Canopy KT Space - view - orientation 20 mph Village House 1A Leverton Place 326-328 KT Rd empty shops Bollards Major Travel 28-34 Fortess Road 5-7a Fortess Road, garagesand houses Railev Mews 6A empty back of houses interesting, to be kept. Railey Mews 17, modern building Leverton St, top 2 houses Home Zone opposite Eleanor Palmer. Gottfried Mews off Railey St for Auction. Garages, old stables at end. Countess Road balustrades on roofs pretty. York stone paving. Montpelier Garden - Transition KT group.. House for special needs. No lighting. Lutheran Church. Leighton Crescent. Key garden. Wild life centre. Needs benches Asher Fry Ct build. Charlton Kings Road. Apollo Studios – old piano factory Ugly council paint white 20-8. 99 Leighton Road empty. Willingham Close - contaminated land Maude Wilkes Close. Large field. Not allowed to be built on?

WALKABOUT AREA 1

Falkland Place Charming playground and area. Falkland Road etc Pollarded trees – council should explain activity Railey Mews 6 & 6A Planning permissionfor basement and extra floor: hoping it will fall down Fortess Rd 102 was library before library in KT Rd. Eleanor Palmer was a terminal (central) school 1880-

WALKABOUT AREA 2

Camden depo ugly!! **Raglan St** – Camden redevelopment. Use of space big garages for sale for housing, back og building. **Crown Place** – privately owned. Art work: ? Playground no seat. **KT police station** Norman Shaw. Attractive building. View of heath from canopy, sense of space. **Grafton Rd** Map Studio café **Wilkin St LHS** Shoe factory **Ryland Rd** Industrial ► Housing East Fleet House redone, engineering partnership rag trade **Holmes Rd** – French School ? Brewery Opening in bridge for road never built Lost route to **Regis Road via Arctic Rd**. not worth saving dark unsafe.

WALKABOUT AREA 2

Prince of Wales Road, Grafton Arms Local listing **Ryland St, bottom** Research into Delbanco Meyer & Co Ltd, Portland House 55 Grafton Road Waterboard Building – East Fleet House List it. next to 2 Wilkin St (primitive ex Methodist Chapel), MVF Global Web Marketing 1 1/2 years. Changes over the time. To Let Holmes Rd opposite Magnet 74A West of Simone House Green area could be used for development. Holmes Rd, 61-63 Furniture restorer. Façade needs restoring. Holmes Rd, Holmes Rd hostel 43 Local listing Holmes Rd, 28 Was Camden print shop. Empty 10 years Holmes Rd. 18-20 Local listing, 1820-30s? Small houses, only ones remaining. Holmes Rd, Section House Empty Raglan St Garages for development Raglan St Back of Monmouth House/Alpha Court Landscaping and pond need caring for. Allotments. Raglan St Day Centre Will close? And be used for what? York Mews Section House. Water tank - remove? York Mews Next to no.24. Small derelict tiny area. Regis Rd Broken pavement near entry. Water tank.

Next to Fairfax Meadow parking triangle – develop – small houses. **Kentish Town Rd** Next to bridge. Car Wash – potential Tally Ho building – empty shops **Fortess Rd** 5-7 Spring Cafe / FBB. Derelict, dangerous.

WALKABOUT AREA 2

Wilkin Street corner of Grafton Road Historic: should be non-designated Heritage Asset, ex-Waterboard building Corner of Holmes Rd and Willies Rd Arid garden – Dilip's garden (tell Transition Project) (Residents Assoc – David Jockelson). Holmes Rd 1873 College neogothic French School Listed 43 Holmes Rd Hostel For local listing Holmes Rd Original 1830? cottages For local listing

WALKABOUT AREA 2

310 Kentish Town Road

The car wash between N0 310 Kentish Town Road and the entrance to Regis Road Business Park is inappropriate. This could be developed with a tall building, a mixture of retail and accommodation (including social housing flats). This would create a more suitable view approaching Highgate Road. The exposed end wall of No 310 onto which an advertisement is possibly planned, would be obscured. **Kentish Town Road: Entrance to Regis Road Business Park**

The sign listing the businesses on Regis Road Business Park is unsightly and inappropriate as an approach to the main High Street. This could be more suitably placed lower down and further into the entrance or on the existing lower wall and still be visible. Also a sign announcing Kentish Town could replace the present sign or, if the present sign remains, placed on the top of the sign.

18 Leighton Road: Meeres Engineering Site Comment:

Meeres Engineering has lorries parked along the wall overlooking the railway. The tops of these lorries can be seen from Kentish Town Road and look unsightly. Some form of screening would give a better view up Leighton Road from Kentish Town Road especially from the Canopy.

WALKABOUT AREA 3

Bartholomew Rd Jewsons Housing, employment

80

APPENDIX 5

Hampshire St Cosprop etc

Planning appl. for residential x 7 above. Business below.

Torriano Estate

Possibility of private development for Council to make money.

Bartholomew Rd / Oseney Crescent corner

Greenwood sheltered accommodation

Need more sheltered acc.

Gaisford St / Bartholomew Rd corner

Electricity substation / Network Rail. Boarded up.

garden centre use?

Oseney Crescent / Bath Rd corner

H&H Van Hire & opposite

possibly will go. Housing?

Frideswide Place

Development opportunity

Wolseley Mews

Could be developed

WALKABOUT AREA 3

[Numbers relate to maps on pp.47-49]

1. Bartholomew Rd Jewsons

Liked employment at rear of High Street, is good use of space & employment opportunities.

0. St Andrew's Greek Orthodox Church

Beautiful building – it would be good to capitalise on the cultural heritage & open up the church to the community.

Bartholomew Health Centre

Great community asset but question [?] over opening hours

4. Bartholomew Rd - transport

Transport layout – 2 way traffic on narrow road. Good example for elsewhere.

5. Bartholomew Rd – school at end (terminating vista) Low rise building at end of street – unpleasant view & poor use of land, also out of character.

6. Network Rail fencing.

Unpleasant wall - out of character.

7. Camden Rd – garage

New building a missed opportunity – poor use & appearance – leassons to be learnt

10. Bartholomew Rd

Infill housing – lessons to be learnt e.g. balconies, rubbish.

8. Camden Road – Park / skate park

Good community asset.

9. Pandian Way - new housing development

Helped to finance skate park but is a gated

community and not in character with area.

10. Torriano Estate

Well kept & well designed buildings.

10a. Torriano Estate

Lots of car parking space & concrete. Opportunity for a community garden / green space?



Hampshire Studio – Torriano Estate

What do they do? An interesting partner? **12. Peace Passage & shop on Brecknock Road** Where does peace passage go? Is it an opportunity for linkage?

13. Brecknock Rd - shutters

The shop has solid shutters. Is this permitted? **14. Brecknock Rd - mobile plant & cycle rack** Great feature, locally produced – attractive & functional. **15. Brecknock Rd shops**

Nice selection of shops e.g. clothes & shoes – good compliment to Kentish Town High St. Opportunity for cross marketing?

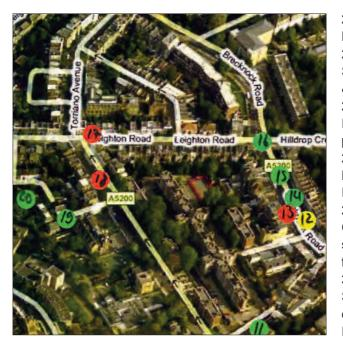
16. Island in middle of road – junction of Brecknock / Leighton Rd


Dead space, could be better utilised? Perhaps cycle parking?

17. Leighton Road – motorway barriers
Out of keepingwith area, unnecessary?
18. Torriano Avenue – building
Shop / building frontage is very poor – steel front.
Perhaps poor enforcement of conservation area requirements?
19.Torriano Cottages
Very attractive – village / rural feel.
20.Torriano Cottages
Story of residents who worked together to buy property – good neighbourhood & community spirit.
Good example of collaborative working.
21. Isip Street – estate
How to engage people who live here in the process?
22. Frideswide Place – back exit from KT Station.

Late night exit from National Rail – very dangerous late at night. Possible to exit via bridge on Leighton Rd.









APPENDIX 5

23-24. Rear of station

Needs improvement scheme – poor lighting, unattractive. **25-26. Rear of High Street**

Solutions for a back street – had a few active frontages & visible signage from Islip Street.Good lighting at night. **27 Kentish Town High Street**

Physical constraints on outside of station –is it appropriate place for vegetable stall? Better placed in square?

28. Kentish Town High Street – Square Missed opportuniy – cold, badly designed space.

Possibility to create small marketplace?

29. Kentish Town Station

Great space – garden centre working together with station staff to have flowers in station improves station feel.

30 & 31. Kentish Town High Street

Signage – not consistent & poor quality. Possibility for design guidance? Is it conservation area?

Public / private realm not consistent materials.

32. Kentish Town High Street

Cycling & traffic along High Street is unpleasant. Heavy traffic & road narrows in places which is dangerous for cyclists. Is there an alternative route for cyclists?

34-35. Back of Kentish Town Road Back street project potential.

33. Bottom of Kentish Town Road

Improvements of all types needed – poor shop frontage, some vacant. Public space available for restaurants, use for meanwhile space?

WALKABOUT AREA 3 Lower Kentish Town Rd Get rid of all the commercial and residential to let sians. Hammond St ?? also garden infill sites?? 10 Gaisford St Potential for 2 storey infill for huge unused garage. and national grid building, build here? Wolsey Mews - west side 2 story mews opportunity Frideswide Place – west side also possible 2 storey mews on garage sites. Hampshire St – east side Studios etc. Some potential for mixed use redevelopment. Torriano Estate Hampshire St frontage potential for new social housing Torriano Estate back of estate also development potential **Charlton King's Rd** also development potential Hargrave Place Foamtec building – potential for reinstating a terrace of houses Leighton Rd south side east of Torriano Avenue Very small house plot Bartholomew Rd – Jewson's builders merchant ?? housing ? employment& housing Bartholomew Rd - St Andrew's Church Hall keep in community use Bartholomew Rd - between nos.2 and 4 Gap between houses? New house site? Bartholomew Rd – Health Centre keep in community use 12 Bartholomew Rd examplar of modern development Bartholomew Rd – 9-11 gap possible small, low house. Bartholomew Rd – 17-19-gap possible house site Bartholomew Rd – Camden School for Girls could be new school building **Bartholomew Rd** ?? could you fit houses between the e-w street terraces. and railway corner sites - could you build here? and "garden sites" of Russell Motor Co. Lawford Rd – Village Store keep in retail use Junction of Sandall Rd and Bartholomew Rd concrete roof tiles - good example of why we should insist on slate. Sandall Rd railway lines - opportunity to build raft over railway

lines for housing. Bartholomew Rd - 17-19-gap possible house site Bartholomew Rd – Camden School for Girls could be new school building **Bartholomew Rd** ?? could you fit houses between the e-w street terraces. and railway corner sites - could you build here? and "garden sites" of Russell Motor Co. Lawford Rd – Village Store keep in retail use Junction of Sandall Rd and Bartholomew Rd concrete roof tiles - good example of why we should insist on slate. Sandall Rd railway lines - opportunity to build raft over railway lines for housing. **Cantelowes Gardens** continue to use and in invest in for the community. **Torriano Ave** gap between west end of estate and terrace - infill site. **Osney Crescent** – Greenwood old people's home any potential for additional old people's accommodation. **Caversham Rd** – railway lines could the railways be rafted over and new homes built to reinstate the streets. Caversham Rd could the Builders yard by railway line - site for new homes both Kingsbury and AM Proos [?] both sides of Rd. **Caversham Housing office** redevelopment opportunity Caversham Rd – Vadniebish House keep in community use WALKABOUT AREA 4

Castle Place (Farriers?) [this is probably Lorraine Court off Lewis St] decrepit garages in centre of space in housing block – possible site for 2 rows of houses. Kelly Street, end with Prince of Wales Road open space, car parking poor use of public space. Ringleys (end building) Should be a Non Designated Heritage Asset.

WALKABOUT AREA 4

Prince of Wales Back into use as cinema? Castle Rd Please keep local industry. We need to leave Buttles untouched Heybridge Estate, Hadley St Communal space / community garden and grafitti wall. Hartland Rd St Silas / Holv Trinity suggested gates to keep passing children safe – with cycle path. **Clarence Way** Gap – who owns it? **Clarence Way** – Garages retain charcter of garages for an [?] street or workshops of cafés like an artisan's street. Farrier St, Clarence Way Estate Open space is good. Please leaveit alone ... or housing! But if it's private it probably won't be affordable for people like me & if council Ican't expect to benefit. Lewis St? Lorraine Court Lock-ups at back of L Ct: I don't feel we have any idea how people feel about having housing here. Personally I feel it would become too cramped. I would rather see a community garden. **College Gardens** Needs some green fingers [?] **Bonny St** Garages - workshop space / [?] Camden Rd Public toilets Camden Bway [?] Tree-lined, market stalls **Rochester Mews next to Carpet Right** Business, low value. Functional building

WALKABOUT AREA 4

Castle Rd Buttles? Storage. Industrial Units. Heybridge space Car park and above – development for social housing **Clarence Way Playground** Possible allotment space & increase adult activity. Close off Hartland Rd by Holy Trinity. **Clarence Wav** Parking space next to church - make green & housing unit? **Clarence Way Estate** Change garages to residential + green. Full survey of all council properties to consider adding flats on top of building. **Clarence Hall** Redevelop + housing Lewis St [Lorraine Court] Lock-up + garage site. Redesign with lock-ups and housina. 24-28 Castlehaven Lock-ups in pillared area **Camden Road station** Repair water fountain under station. Jeffrey's St

APPENDIX 5

Garages – who owns them? **13-19 Bonny St** Who owns – possible development?

WALKABOUT AREA 4

189 KT Rd [actually 2 Prince of Wales Rd] Keep building with dome. Contact the Law centre to see interior of old cinema / music hall. Camden Archives. Heybridge tower unused car park. street high housing 3 story. square in centre. music space underneath imterchange. Clarence Way - next to 56 & 57 Arch - space for workshop. Clarence Way Dangerous playground. Use as school playground Back of church a school, building or playgroup **Clarence Way garages** residential buildings or workshops - close to camden Lock. Use part od road. **TRA Hall** move and develop **Castle Place** put housing with lock-ups below. Rights of way Business use in railway properties

APPENDIX 6

SPECIAL GENERAL MEETING 23 APRIL 2012 Kentish Town Community Centre, Busby Place

Those attending

See Annex A for full list of those who signed the attendance sheets. The meeting room was full.

Apologies

See Annex B for a list of those who sent apologies

1. Welcome

Caroline Hill, Chair of KTNF, opened the meeting and welcomed all those groups and individuals attending the meeting. Thanks were given to Kentish Town Community Centre for providing the venue for the meeting in their newly renovated premises in Busby Place.

2. Vote to include North Kentish Town Association in the KTNF

The Chair explained the request made by the area represented by the North Kentish Town Association to be included within the boundaries of the KTNF. Following an open public meeting of local residents within the area covered by the North Kentish Town Association on 29 February 2012 which voted unanimously in favour of joining in with KTNF, a formal request was received on 14 March 2012 to join KTNF.

The KTNF Committee were recommending to the meeting that this request be supported.

A formal vote was held involving all current members of KTNF present.

In favour: 26 votes Against: 0 votes Abstentions: 0 votes

It was therefore unanimously agreed that the North Kentish Town Association is included within the KTNF and the area covered by the KTNF included within the boundaries of the KTNF. The Chair updated everyone about our Forum application. On April 12 we delivered our official application to Camden for Designation of Kentish Town Neighbourhood Forum and for Designation of the Kentish Town Neighbourhood Area. The Area we applied was available to view at the meeting in 2 maps and included in anticipation the North Kentish Town Area. The procedure now is that Camden will consider our application, along with any other Neighbourhood Forums that have applied in Camden. After that the applications will be publicly available online over a 6 week period. Everyone will

have a chance to comment on them. Camden will take these comments into consideration and ultimately will be the final arbiter on the boundaries.

3. Co-option to the KTNF Committee

Following the inclusion of the North Kentish Town Association in the KTNF, and due to the existence of a vacancy on the KTNF Committee, it was proposed to co-opt a new Committee member from the North Kentish Town Association. Mary Cane had volunteered to stand for the Committee.

Proposer: Mark Wakefield

Seconder: Paul Seviour.

The meeting voted overwhelmingly in favour of the co-option of Mary Cane to the KTNF Committee with no votes against and one (1) abstention. Mary Cane was duly co-opted to the KTNF Committee.

4. Vote to approve the amended Constitution

The draft amended Constitution had been circulated to members prior to the meeting.

A number of small amendments to the Constitution had been proposed including:

• A guorum of 7 rather than 9 for KTNF Committee meetings (3.4)

• An option to ask a Committee member to resign if they fail without an apology and good reason to attend 2 consecutive Committee meetings (3.9)

• A revised definition of registered member of the KTNF (3.1)

 An option for minor amendments to the Constitution to be affected through notification to and consultation with all registered members rather than by calling a Special General Meeting (6.1)

• Clarity over the election of the Officers of the Committee (3.5)

A vote was taken to approve the amended Constitution. It was passed overwhelmingly with no (0) votes against and one (1) abstention.

A question was raised about the provisions of 3.12 which required Representative Local Organisations to be able to demonstrate that they are representative and have a mandate for the views of their members. The Committee are required to monitor this and advised that while it was an important issue it would be applied with a light touch to avoid creating any unnecessary burdens for the organisations.

5. Treasurer's Report

The Treasurer provided an update on the position regarding the funding of the KTNF

In November 2011 the Chair had asked Camden to support our bid to the Department for Communities and Local Government (DCLG) for up to £20,000 funding for our Neighbourhood Forum. The Treasurer was pleased to announce that the KTNF had been successful in its bid and under the fifth wave of funding had received £20,000 in funding which would be held by Camden and from which we would able to draw down. This placed us as a 'front runner'. The funding is primarily to enable us to draw up a Neighbourhood Plan with the possibility that the funding would have to pay for any local referendum that might be required.

6. Walkabouts

The Chair provided a brief update on the highly successful series of walkabouts that had been held over the weekend of 21/22 April. Around 80 people had participated.

A lot of positive feedback had been received already and many at the meeting endorsed the success and thanked the Chair and others involved in organising and leading the walks. One member described the walkabouts as "incredibly enlightening" which was generally endorsed by the meeting.

A walkabout would need to be arranged to cover

the area of the North Kentish Town Association. A • An initial open public meeting to seek views and volunteer from the area would be needed. ideas for what people wished to see to improve The possibility of running the walks on a regular Kentish Town and to include in a Neighbourhood basis was raised as was the idea of videoing the Plan. It would also include breaking up into smaller walks and placing the video on the new website. This groups to begin prioritising ideas. This would need would be considered subject to resources and other the participation of a large number of local people, members of the KTNF taking on the role of and we would be looking for at least 100 participants. organiser. • A second day would take the form of a workshop involving key stakeholders; Council officers, Councillors, business and landowner representatives The Treasurer provided an update on the plans for and a group of KTNF members. This would look at the KTNF website. Work was currently underway all the feedback from the first day and any other with a website designer on the creation of ktnf.org. It feedback gathered through community engagement. was hoped this would be up and running within 2 • The third day would involve the Prince's Trust

7. Website

weeks.

8. Map update

The Chair updated the meeting on the production of This 3 day process would take place at an agreed a detailed GIS map. A copy of a large-scale (1:250) date in July. map of the area was available on the floor for everyone to look at the end of the meeting. The This proposal was put to the meeting to consider. Chair thanked Alice Brown for her help with obtaining A vote was taken. In favour: 32 the map.

9. Neighbourhood Planning

The Chair introduced Biljana Savic, Urban Programme Manager for the Prince's Foundation for The proposal to take up the assistance of the Building Community and Angela Koch, Professional Prince's Trust was therefore carried overwhelmingly. Network Member for the Prince's Foundation for Building Community and an Advisor to the KTNF. There was no Any Other Business.

86

APPENDIX 6

Biljana and Angela made a presentation on the work of the Prince's Foundation in relation to Neighbourhood Planning. The Prince's Foundation is one of four (4) national organisations funded by DCLG to assist Neighbourhood Forums in drawing up their Neighbourhood Plans and engaging with communities. They are only working with front runners and their current funding allows them to work with Neighbourhood Forums until the end of July 2012.

Biljana provided examples of Neighbourhood Forums and Community Organisations they had worked with to date, including a case study on Bristol Old Market. She explained that their principal role was to facilitate the process of drawing up a Neighbourhood Plan and to provide a range of specialist advice including urban planners, transport planners, environmental advisers and business experts.

Angela explained the varied methods of engagement that had been used in other areas including Croydon and Haringey to involve hard-toreach groups.

The proposed offer of help from the Prince's Foundation to the KTNF would take the possible form of:

facilitators collating all the material and then presenting it in the evening to a second large open public meeting.

Against 1 Abstentions 5

87

Action points from the minutes

ACTION	BY WHOM	BY WHEN
List of Committee members to be update to include Mary Cane	Secretary KTNF	Immediately
Amended Constitution to be available on request and posted on new website when launched	Secretary KTNF	On request and once website launched
Committee to look at the request to continue a programme of walkabouts subject to a volunteer to organise	Committee KTNF	Next Committee meeting 24 May 2012
A walkabout to be arranged to cover the North Kentish Town Association area.	NKTA representative	Asap
Dates and venues to be agreed for the Prince's Foundation meetings and workshops	Chair KTNF and Prince's Trust	Asap to be run in July 2012

Annex A List of attendees from signed

attendance sheets Patsy Ainger Torriano Cottages Ass. Tom Allen KTNF Committee Osman Amin Somali Youth Organisation Marion Andrew John Banks Bartholomew Area RA Pat Banks Hilary Barnes KTNF Advisor Jonathan Bowman Councillor Paul Braithwaite Cantelowes Councillor Alice Brown KTNF Advisor Mireille Burton **Richard Burton KTNF Advisor** Alan Cane BLOC Mary Cane KTNF Committee David Cook North Kentish Town Ass. Cathy Crawford Kentish Town Community Centre Trustee Peter Cuming Friends of Talacre Town Green Dr Karen Dorn College Lane Suman Fernando BLOC Frances Fernando BLOC Isky Gordon KTNF Committee Celia Goreham KTNF Committee David Goreham Batholomew & Kentish Town CAAC John Grayson KTNF Committee John Hauxwell North Kentish

Town Association Teresa Hauxwell North Kentish **Town Association** Clare Healy KTNF Advisor Don Hibbs Inkerman Area RA Caroline Hill Chair KTNF Elizabeth Hill Kentish Town Road Action Debby Hyams Inkerman Area RA Georg Inderset Evangelist Rd RA David Johnson Vice-Chair KTNF Gill Jacobs Transition Kentish Town Angela Koch KTNF Advisor Antonia Layard Rosemary Lewin Kelly Street RA Robert Livock Rev Jon March KTNF Committee Roger Mason Wendy Munro KTNF Committee John Nicholson Secretary KTNF John Parker Chris Phillips KTNF Committee Lindsey Purchall Kentish Town Road Action Sergeant Peter Ryan Metropolitan Police, Kentish Town & Cantelowes SNT Biljana Savic Prince's Foundation Paul Seviour Treasurer KTNF **Doreen Stevens** Lisa Tickner Gillian Tindall

William Upton KTNF Advisor Belinda Wakefield Evangelist Rd RA Mark Wakefield Evangelist Rd RA John Woodcock Leighton Road Neighbourhood Ass. Jenny Wright Leighton Road Neighbourhood Ass.

Annex B

List of apologies

Councillor Meric Apak Councillor Pat Callaghan Sara Fielden Councillor Jill Fraser Kate Gordon Councillor Georgia Gould Jon Hall Rod Harper Councillor Jenny Headlam-Wells Mary Hill Derek Jarman Councillor Phil Jones Leanne Keltie **Colin Kierans** Howard Loxton Belinda Low Jehane Markham Mark McCarthy Sarah Monk **David Prout** Catherine Rubinstein Gill Walt Marlene Winfield

APPENDIX 7



KENTISH TOWN COMMUNITY PLANNING EVENT 3 -5 JULY 2012

PROGRAMME OF EVENTS

Please note, stakeholders are invited to all sessions except those highlighted in red.

and the marries was which a court

F	IRST F	UBLIC SESSION
Dat	te:	03 July 2012 (18:30 - 20:45)
Ver	nue:	St. Luke's, Oseney Crescent, NV
ID	Time	Item
1	18:30	Arrival, coffee and tea, exhibition completing interactive exercise fa Prince's Foundation
		 Aspirations – what are we we Ideas gathering – achie ving the aspirations
2	19:15	 Welcome and introduction by Kel Neighbourhood Forum (KTNF) KTNF's objectives
		 Work to date Why The Prince's Foundation help
3	19:20	Introduction by The Prince's Four • Who we are
		 Brief neighbourhood planning programme overview
		Proposed event programme
4	19:30	Q&A
5	20:00	Informal discussion and completi exercise facilitated by The Prince

late comers)

Close

20:45

6

APPENDIX 7

N52AT

Led by KTNF / The n viewing and facilitated by The Prince's Foundation

orking towards

entish Town

C Hill, KTNF

on was asked to

Indation

B Bolgar, The Prince's Foundation

g and CLG

ting interactive e's Foundation (for As above KTNF / The Prince's Foundation



Dat	e:	04 July 2012 (08:45 - 17:00)	
Ver	nue:	St. Luke's, Oseney Crescent, NW5 2AT	
D	Time	Item	Led by
1	08:45	Arrival, coffee and tea	
2	09:00	 Welcome and introduction by KTNF Objectives and issues 	C Hill, KTNF
3	09:05	 Presentation from The Prince's Foundation Process and principles Summary of public session from previous night 	B Bolgar, The Prince's Foundation
4	09:20	Technical presentations	
	tang sadap	History of the area	T Allen, Camden Archive
		 Planning – planning framework, applications, placeshaping 	J Walsh & K Christoforou, LB Camden [LBC]
		 Community Investment Programme 	M Furness, LBC
		 Transport – proposals, plans and opportunities 	J Futcher, LBC
		 Somali Youth Development Resource Centre (SYDRC) 	11336, 01010
5	10:30	Q & A	The Prince's Foundation
6	10:50	Coffee / tea break	
7	11:00	 Group workshop (themed groups) Identify strategies that can make the most impact How can strategies together contribute to collective identity of KT? Groups facilitated by The Prince's Foundation: 	As above
		Transport	J Dales
		 Employment (other than High Street) 	J Anstead
		 Housing and community facilities incl young and elderly people 	B Savic
		High Street	B Bolgar
		 Environmental sustainability / green space / public realm (other than High Street) 	C Gardner
		 Other issues / capacity to have another group for any of the issues above 	A Koch
3	12:20	Group feedback	As above
9	13:00	Lunch	10 0000

10	30.15	to a set a real to a little set of an
10	13:45	 Group workshop (themed group) Translating strategies into pr initiatives Generating spatial options Group facilitated by The Prince's above
11	14:30	Coffee / tea break
12	14:45	Group workshop continues (ther
13	16:00	Group work feedback and plena
14	16:50	Summary
Gro	up mem	
IN	TERNA oup mem	AL DESIGN WORKSHOP
IN Gro Dat	TERNA oup mem	AL DESIGN WORKSHOP
IN Gro Dat	TERNA oup mem e:	AL DESIGN WORKSHOP bers) 05 July 2012 (09:00 – 18:00)
IN Gro Dat Ver	TERNA bup mem e: nue:	AL DESIGN WORKSHOP bers) 05 July 2012 (09:00 – 18:00) St. Luke's, Oseney Crescent, NV
IN Gro Dat Ver	TERNA bup mem e: nue: Time	AL DESIGN WORKSHOP bers) 05 July 2012 (09:00 – 18:00) St. Luke's, Oseney Crescent, NV Item
IN [•] Grc Dat Ver ID	TERNA bup mem e: nue: Time 09:00	AL DESIGN WORKSHOP bers) 05 July 2012 (09:00 – 18:00) St. Luke's, Oseney Crescent, NV Item Team debrief
IN Gro Dat Ver ID 1 2	TERNA bup mem e: nue: <u>Time</u> 09:00 10:00	AL DESIGN WORKSHOP bers) 05 July 2012 (09:00 – 18:00) St. Luke's, Oseney Crescent, NV Item Team debrief Feedback collation and design s
IN Grc Dat Ver ID 1 2 3	TERNA bup mem e: nue: Time 09:00 10:00 12:30	AL DESIGN WORKSHOP bers) 05 July 2012 (09:00 – 18:00) St. Luke's, Oseney Crescent, N Item Team debrief Feedback collation and design s Lunch and review with KTNF

SE	SECOND PUBLIC SESSION			
Da	te:	05 July 2012 (18:45 - 20:30) St. Luke's, Oseney Crescent, N		
Ve	nue:			
ID	Time	Item		
1	18:45	Arrival, coffee and tea		
2	19:00	Welcome and introduction by KT		
3	19:10	Presentation from The Prince's F including Q&As		
		 Outputs of the neighbourhood process to date 		
		Next steps		
4	20:30	Close		

As above
As above As above As above
ber of KTNF Steering
Led by
Led by
John Nicholson, KTNF The Prince's



APPENDIX 08: page 92 APPENDIX 09: page 93 APPENDIX 10: page 96 APPENDIX 11: page 99 APPENDIX 12: page 103 APPENDIX 13: page 104 APPENDIX 14: page 120

APPENDIX 8

APPENDIX 9

APPLICATION FOR DESIGNATION OF KENTISH TOWN NEIGHBOURHOOD FORUM AND AREA 17.10.2012

1) The name of the proposed Neighbourhood Forum is Kentish Town Neighbourhood Forum (KTNF).

2) A map of the proposed Area of the Neighbourhood Forum is attached (Annex A).

The Area of the proposed Neighbourhood Forum encompasses the north and central area of Kentish Town councillors, where a vote in favour of joining KTNF was on the north side it runs east along the north side of Little carried by 30 to 1. This was ratified at a Special General Green Street and Ingestre Road and the Ingestre Estate Meeting of KTNF held 23 April 2012. Part of the northern KTNF boundary goes across and then it encircles Acland Burghley School. From there (omitting Tufnell Park Station) it runs south down the west Murphy's site from the railway line to the north side of side of Brecknock Road and then down the west of Carker's Lane . We share Forum boundaries here with Camden Road. It then crosses from east to west below Dartmouth Park Neighbourhood Forum (DPNF). We have discussed with DPNF and Paul Brosnahan Director of Bartholomew Road, above Rochester Road. It then runs south along the east side of Kentish Town Road down to Murphy how all of us will participate in this and we have come to an amicable agreement that we will get together the railway bridge. From there it runs north up the west side of Kentish Town Road, including all the shops and on any issues pertaining to Murphy's land and also the industrial area including Regis Road (the latter is within the buildings in that stretch including 187 Kentish Town Road. It then turns west along the centre of Castle Road. From KTNF area and includes Arctic Road because there is a lot the end of Castle Road it follows the west side of the of local interest in opening up this entry). Anything that railway line north, including Kentish Town West station, happens in these areas will affect both Neighbourhood and then it encircles Arctic Street. The boundary goes back Forums and also the Gospel Oak Partnership area: we will get together with the latter at a later date. onto the railway line and goes north until it meets the The western boundary of the Forum was formed along bridge over the First Capital Connect railway line. Before the bridge it goes east and then northeast up to the north the London Overground railway line, including West Kentish side of Carker's Lane to join the east side of Highgate Town Station. Following the Special General Meeting, representations to be included in KTNF were made by a few Road and continues north to join up at the northern corner of Little Green Street where it meets Highgate Road. residents from the area west of the London Overground

3) The Area of the proposed Neighbourhood Forum

Kentish Town is an identifiable area with a sense of community that we would like to foster. The Area has also been identified because Representative Residents Associations, Conservation Area Advisory Committees, Tenants Associations, individual local businesses, Kentish Town Community Centre, Transition Kentish Town, Kentish Town Police, local schools, GP surgeries, the Church, wellknown community groups and individuals have been consulted in creating this Neighbourhood Forum. The Forum has the support of Camden ward councillors within the Area.

In 2010 Kentish Town Road Action held a series of small public meetings to establish a local public interest in taking forward the idea of a Neighbourhood Forum. A steering committee was formed.

Changes were made to the preliminary southern boundaries of the Forum following representations from residents and councillors from two discrete areas that wished to set up their own Neighbourhood Forums. One is based around the Rochester and Jeffreys Street On 19 January 2012 an Annual General Meeting was held and was attended by 50 local residents, representatives of Conservation Areas with a proposal to link up with Camden Tenants Associations, businesses, community groups, the Broadway. The other is based around the Castlehaven area, focusing on the Hawley Wharf development. These church and ward councillors. A Neighbourhood Forum Committee of 15 was elected and a Team of Advisors was two areas are now not included in KTNF.

MURPHY J. Murphy & Sons Limited 23/10/2012 Caroline, Further to our meeting I wish to comment as follows-J. Murphy and Sons Ltd. have no plans to vacate or redevelop this site but we recognise the need to be part of evolving business and community plans. The site contains J. Murphy & Sons Ltd. corporate head office and the company sees a strategic benefit in maintaining our operational base close to central London. No planning proposals have been submitted in the recent past which relate to major development proposals in or around the site. If this site were to be redeveloped it is likely to take 10 to 15 years depending on market conditions, in the event of a development proposal on this site we acknowledge that any development will be expected to and should involve a comprehensive approach that leads to a phased delivery of a new more use development providing. employment and tetail uses commercial and hotel use 4 new residential housing including affordable . We would envisage that such a scheme would be able to support the following. the potential to significantly enhance connections to and through the site in both a north south and east west direction. In the long term here will be the potential to use these routes as cycle and walking routes. 100 Improve landscape quality Enhance the opportunity to diversify into smaller forms of use i.e. smaller employment unit/retail units .

As the initiastructure cost to provide these links would be quite significant we would expect the any development to be of sufficient scale to maximise the site opportunities to support the financing of this infrastructure.

Yours faithfully,

Horale

P. Brosnahan

Director



HMen House, Highgale Road, Josefin HWS 179, 7(1:020 7267 4365, Exe 020 7281 3075; Envil inclusioninglygeospecies Web meaninglygeospecies

A member of the Weiphy Group. Nightend Office History, Highgels Read, conduct NVS 1718 Registered in England No. 402042 -

APPENDIX 8

set up. A Constitution was voted in and a preliminary area boundary map was discussed, agreed and voted in.

Subsequent to the AGM, representations were made by residents of the area we shall call North Kentish Town to be included within KTNF. The area of North Kentish Town is from Little Green Street and Ingestre Road and the Ingestre Estate and encircling Acland Burghley School, down to the southern side of Burghley Road. These representations were followed by a public meeting in the North Kentish Town area, organized by Kentish Town ward

railway line. This prompted a debate in a popular local blog, The Kentish Towner. As a result, following the model of North Kentish Town, KTNF worked with Haverstock councillors. A public ward meeting was held in that area on 6 September 2012 and the issue was discussed. The meeting was advertised on the KTNF website, by the councillors and in The Kentish Towner. In the event only 7 local residents turned up. Three KTNF officers attended the meeting and spoke. It was agreed that there was insufficient popular support or interest in joining KTNF.

The eastern boundary follows the natural road and borough boundary of Brecknock Road. Islington is on the other side.

The southern boundaries of the Forum area end in the centre of Castle Road and in between Bartholomew Road and Rochester Road. The boundary then carries on south down to the railway bridge including all the shops and buildings and 187 Kentish Town on the west side of Kentish Town Road and up north again on the east side of Kentish Town Road. The reason for the boundary continuing down to the railway bridge is that this is traditionally considered to be the beginning, or end, of Kentish Town, as seen on the notice on the inside of the bridge. Additionally several members of the Forum are also members of Kentish Town Road Action that has for nearly a decade looked after the interests of all the buildings. shops and businesses all the way down Kentish Town Road to the railway bridge.

4) We intend to work closely with neighbouring forums and with communities that do not have a forum, in developing our Neighbourhood Plan and we will cooperate over interests of mutual interest. Indeed, we are actively working with Dartmouth Park Neighbourhood Forum and with Queen's Crescent Community Association.

5) Kentish Town Neighbourhood Forum is a relevant body capable of being designated a Neighbourhood Forum for the purposes of section 61G of the 1990 Act. a) We attach a copy of the Forum's written Constitution (Annex B)

b) Refer to 2) and 3) above

c) The contact details of the Chair, Secretary and Treasurer of Kentish Town Neighbourhood Forum are as follows:

Chair – Caroline Hill 13 Leverton Street London NW5 2PH Tel: 020 7485 2577 email: chdesign@btinternet.com Secretary – John Nicholson 6 Raglan Street London NW5 3DA Tel: 020 7482 5357 email: secretaryatktnf@yahoo.co.uk Treasurer - Paul Seviour 6 Raglan Street London NW5 3DA

Tel: 020 7482 5357 email: paulseviour@hotmail.com

d) The following statement from the written constitution of Kentish Town Neighbourhood Forum shows that the proposed Neighbourhood Forum is established for the express purpose of furthering the social, economic and environmental well-being of individuals living, or wanting to live, in an area that consist of or includes the neighbourhood area concerned:

Statement of General Policies and Objectives (extracts) iii) The Forum will enable Kentish Town Road within the

Forum Area to flourish and maintain a good range of shops. The Forum will press for continuing environmental improvements to the High Street.

v) The Forum will work with appropriate organisations to maintain and generate greater employment in the Forum Area. vi) The Forum will emphasise social benefit; community links, services for young people, the reduction of crime, the generation of neighbourliness and companionship especially for the elderly and housebound. e) The following statement from the written constitution of Kentish Town Neighbourhood Forum shows that: "Membership of The Neighbourhood Forum shall be open to all residents living in the Area and all businesses operating in the Area and all people wanting to live in the Area". f) Kentish Town Neighbourhood Forum has more than 21 members; on 14 October 2012 the Forum had 216 signed-up members who live and/or work in all parts of the Forum Area. A committee of 15 was elected at the AGM and a Team of 13 Advisors (planners, architects and other specialists) has been appointed. All 9 ward councillors from the three wards in the Forum area are honorary members of the Forum. g) Our members are drawn from different sections of the community within the Forum Area. We have consulted and had meetings with:

i) The Somali Youth organization – Family and Young People's Centre (SYDRC). This resulted in the Director Ibrahim Isse joining the Forum's team of Advisors. ii) Crossroads Women's Centre - two of the organizers at Crossroads are members of the Forum.

iii) Kennistoun & Willingham Tenants and Residents Association - one member is a member of the Forum Committee.

iv) Kentish Town Community Centre – two of the Forum's committee members are trustees of the Community Centre. v) Caversham Elder People's Organization (CEPO) - one Forum committee member is an active member of CEPO. vi) St Luke's - One Forum committee member is vicar of St Luke's. Two Advisors are members of the congregation. vii) Safer Neighbourhood Team – Sgt. Peter Ryan is a member of the Forum.

viii) Transition Kentish Town - One member of Transition Kentish Town is on the Forum Committee. One member is a Forum Advisor.

ix) The Forum set up a working group to liaise with GP surgeries.

x) The Forum has set up working group to liaise with youth groups and schools.

xi) The Forum is encouraging and working with local shops and businesses to set up their own support group.

xii) The Forum supports and is supported by the following Local Associations:

Kentish Town Road Action – KTRA

Kentish Town Business Association – KTBA

Highgate Road Residents Association

Leighton Road Neighbourhood Association - LRNA

Bartholomew Area Residents Association - BARA

Bartholomew and Kentish Town CAAC (Conservation Area Advisory Committee)

Inkerman Area Residents Association - IARA Prince of Wales Residents Association - POWRA Kelly Street Residents Association – KSRA Hadley Street Residents Association **Torriano Cottages Residents Association** Kennistoun & Willingham Tenants and Residents Association North Kentish Town Association The Forum supports these Local Associations when they are concerned about planning issues and need information and back up. Members of all these associations are supporting the Forum by signing up as a minimum. Most of the associations do far more than that in support of the

Forum, ie. members attend Forum meetings, offer the

Forum advice and help and join in with Forum activities.

6) Engaging with the local community: a) A weekend of walkabouts took place on 21 and 22 of Council (both officers and councillors), Kentish Town April 2012. Four walks were repeated four times Police, Transport for London, Transition Kentish Town, throughout the weekend. There were leaders for each walk local landowners (including the Director of Murphy's - the and all walkers had record sheets to fill in. The idea was construction company that occupies the industrial area to that anyone or everyone in the Forum Area could go on all the north of the railway) and more. On the evening of the four walks during the weekend and that, as a result of third day the Prince's Foundation reported the results of these walks, we would develop ideas for our the workshop to roughly 75 members of the public. f) The Forum is engaging with the Helen Hamlyn Creative Neighbourhood Plan. 70 people took part, including local councillors, and all the comments on the record sheets Citizens' Project. This aims to help local organizations to connect better with their communities. were collated onto the map Annex A.

A further walkabout weekend in North Kentish Town took place on 6 and 7 October 2012. One walk was repeated **Caroline Hill and John Nicholson** twice and 55 people from all over the Forum Area took Chair and Secretary of Kentish Town Neighbourhood part. The comments have been added to the map Annex A. Forum b) We began working with the Prince's Foundation in April 17 October 2012

NEIGHBOURHOOD PLANNING IN KENTISH TOWN

Notice of receipt of Applications for a Neighbourhood Forum and Neighbourhood Area

A Kentish Town community group has applied to Camden Council to be formally designated as a neighbourhood forum and set the boundary of their neighbourhood area. in accordance with the Neighbourhood Planning Regulations 2012.

The Council is consulting residents and other interested stakeholders on these applications.

How does this affect me? If the applications are agreed by the Council, the Kentish Town Neighbourhood Forum can write a 'neighbourhood plan' for the

A neighbourhood plan is a statutory planning document setting out general planning policies for the development and use of land in a neighbourhood.

To view the applications and for further information on how to respond to this consultation, please go to: www.camden.gov.uk/neighbourhoodplanning

Comments must be received by 20th December 2012

APPENDIX 9

2012. The work they are doing with the Forum is to help us to formulate a Neighbourhood Plan.

c) On 27 May 2012 the Forum had a stall at the Alma Street Fair. We talked with dozens of people; explaining what KTNF is all about, signing up people to our members' list and talking about the street engagements and workshops to come.

d) Local people ran a week's Street Engagement in Kentish Town from 27 June – 3 July 2012. Over 20 local people, including one councillor, took part and helped and we talked to hundreds of people and gathered ideas and opinions. These all fed in to:

e) the 3-day Planning Workshop that took place from 03 -05 July 2012. About 80 local people attended on the first day. The second was a Stakeholder Workshop day attended by about 40 local stakeholders, including representatives from residents' associations, local businesses and restaurants, community groups, Camden



APPENDIX 10



ii.		 Discussion with major landowners Transport and traffic 1 – Policies Transport and traffic 2 – Proposals 	J Dales A Koch (A Davis)
5	11.00	Break, coffee and tea	
6 iii.	11.15	 Group workshop session 2 facilitated by the Prince's Foundation Employment, business and economy 1 – Policies, actions Employment, business and economy 2 – Broppende for rotatil areas 	J Anstead J Dales
iv. v.		 Proposals for retail areas Community, social and culture 1 – Policies Community, social and culture 2 - Proposals Environment, green and public space 1 – 	A Close A Koch B Savic
		Policies and proposals	(A Davis)
7	12:30	Feedback and Q&A	KTNF & PFBC
8	13:15	Close of stakeholder session	
9	13.30	Lunch	
AF	TERNOO	N PUBLIC SESSION	
	TERNOO Time	Item	Led by
ID			Led by
ID 1	Time	Item	Led by C Hill
AF 1D 2 3	Time 16:15	Item Arrival, coffee and tea	
ID 1 2	Time 16:15 16:30	Item Arrival, coffee and tea Welcome Theme-based stalls arranged around the room	C Hill
ID 1 2 3 4	Time 16:15 16:30 16:35 18:30	Item Arrival, coffee and tea Welcome Theme-based stalls arranged around the room each staffed with PFBC and KTNF team members	C Hill
ID 1 2 3 4 EV	Time 16:15 16:30 16:35 18:30	Item Arrival, coffee and tea Welcome Theme-based stalls arranged around the room each staffed with PFBC and KTNF team members Close of public session	C Hill
ID 1 2 3 4	Time 16:15 16:30 16:35 18:30 ENING P	Item Arrival, coffee and tea Welcome Theme-based stalls arranged around the room each staffed with PFBC and KTNF team members Close of public session	C Hill KTNF & PFBC
ID 1 2 3 4 EV	Time 16:15 16:30 16:35 18:30 ENING P Time	Item Arrival, coffee and tea Welcome Theme-based stalls arranged around the room each staffed with PFBC and KTNF team members Close of public session UBLIC SESSION Item	C Hill KTNF & PFBC
ID 1 2 3 4 EV	Time 16:15 16:30 16:35 18:30 ENING P Time 18:45	Item Arrival, coffee and tea Welcome Theme-based stalls arranged around the room each staffed with PFBC and KTNF team members Close of public session UBLIC SESSION Item Arrival, coffee and tea	C Hill KTNF & PFBC Led by
ID 1 2 3 4 EV 1 1 2 3	Time 16:15 16:30 16:35 18:30 ENING P Time 18:45 19.00	Item Arrival, coffee and tea Welcome Theme-based stalls arranged around the room each staffed with PFBC and KTNF team members Close of public session UBLIC SESSION Item Arrival, coffee and tea Kentish Town Neighbourhood Forum AGM Summary of results of the neighbourhood planning	C Hill KTNF & PFBC Led by KTNF H Dittmar and B
ID 1 2 3 4 EVI 1 2	Time 16:15 16:30 16:35 18:30 ENING P Time 18:45 19.00 19:30	Item Arrival, coffee and tea Welcome Theme-based stalls arranged around the room each staffed with PFBC and KTNF team members Close of public session UBLIC SESSION Item Arrival, coffee and tea Kentish Town Neighbourhood Forum AGM Summary of results of the neighbourhood planning work to date	C Hill KTNF & PFBC Led by KTNF H Dittmar and B

ii.		 Discussion with major landowners Transport and traffic 1 – Policies Transport and traffic 2 – Proposals 	J Dales A Koch (A Davis)
5	11.00	Break, coffee and tea	
6 iii.	11.15	 Group workshop session 2 facilitated by the Prince's Foundation Employment, business and economy 1 – Policies, actions Employment, business and economy 2 – Proposals for retail areas 	J Anstead J Dales
iv. v.		 Community, social and culture 1 – Policies Community, social and culture 2 - Proposals Environment, green and public space 1 – 	A Close A Koch B Savic
		Policies and proposals	(A Davis)
7	12:30	Feedback and Q&A	KTNF & PFBC
8	13:15	Close of stakeholder session	
9	13.30	Lunch	
АГ	TERNOC	IN PUBLIC SESSION	
	Time	Item	Led by
ID			Led by
ID 1	Time	ltem	Led by C Hill
ID 1 2 3	Time 16:15	Item Arrival, coffee and tea	
ID 1 2	Time 16:15 16:30	Item Arrival, coffee and tea Welcome Theme-based stalls arranged around the room	C Hill
ID 1 2 3 4	Time 16:15 16:30 16:35 18:30	Item Arrival, coffee and tea Welcome Theme-based stalls arranged around the room each staffed with PFBC and KTNF team members	C Hill
ID 1 2 3 4	Time 16:15 16:30 16:35 18:30	Item Arrival, coffee and tea Welcome Theme-based stalls arranged around the room each staffed with PFBC and KTNF team members Close of public session	C Hill
ID 1 2 3 4 EV	Time 16:15 16:30 16:35 18:30 ENING P	Item Arrival, coffee and tea Welcome Theme-based stalls arranged around the room each staffed with PFBC and KTNF team members Close of public session	C Hill KTNF & PFBC
ID 1 2 3 4 EV	Time 16:15 16:30 16:35 18:30 ENING P Time	Item Arrival, coffee and tea Welcome Theme-based stalls arranged around the room each staffed with PFBC and KTNF team members Close of public session UBLIC SESSION Item	C Hill KTNF & PFBC
ID 1 2 3 4 EV	Time 16:15 16:30 16:35 18:30 ENING P Time 18:45	Item Arrival, coffee and tea Welcome Theme-based stalls arranged around the room each staffed with PFBC and KTNF team members Close of public session UBLIC SESSION Item Arrival, coffee and tea	C Hill KTNF & PFBC Led by
ID 1 2 3 4 EV	Time 16:15 16:30 16:35 18:30 ENING P Time 18:45 19.00	Item Arrival, coffee and tea Welcome Theme-based stalls arranged around the room each staffed with PFBC and KTNF team members Close of public session UBLIC SESSION Item Arrival, coffee and tea Kentish Town Neighbourhood Forum AGM Summary of results of the neighbourhood planning	C Hill KTNF & PFBC Led by KTNF H Dittmar and B
ID 1 2 3 4 EV 1 1 2 3	Time 16:15 16:30 16:35 18:30 ENING P Time 18:45 19.00 19:30	Item Arrival, coffee and tea Welcome Theme-based stalls arranged around the room each staffed with PFBC and KTNF team members Close of public session UBLIC SESSION Item Arrival, coffee and tea Kentish Town Neighbourhood Forum AGM Summary of results of the neighbourhood planning work to date	C Hill KTNF & PFBC Led by KTNF H Dittmar and B

ii.		 Discussion with major landowners Transport and traffic 1 – Policies Transport and traffic 2 – Proposals 	J Dales A Koch (A Davis)
5	11.00	Break, coffee and tea	
6 iii.	11.15	 Group workshop session 2 facilitated by the Prince's Foundation Employment, business and economy 1 – Policies, actions 	J Anstead
iv.		 Employment, business and economy 2 – Proposals for retail areas Community, social and culture 1 – Policies Community, social and culture 2 - Proposals 	J Dales A Close A Koch
v.		 Environment, green and public space 1 – Policies and proposals 	B Savic (A Davis)
7	12:30	Feedback and Q&A	KTNF & PFBC
8	13:15	Close of stakeholder session	
9	13.30	Lunch	
AF	TERNOO	N PUBLIC SESSION	
ID	Time	ltem	Led by
1	16:15	Arrival, coffee and tea	
2	16:30	Welcome	C Hill
2 3	16:30 16:35	Welcome Theme-based stalls arranged around the room each staffed with PFBC and KTNF team members	C Hill KTNF & PFBC
_		Theme-based stalls arranged around the room	
3	16:35	Theme-based stalls arranged around the room each staffed with PFBC and KTNF team members	
3	16:35 18:30	Theme-based stalls arranged around the room each staffed with PFBC and KTNF team members	
3 4 EV	16:35 18:30	Theme-based stalls arranged around the room each staffed with PFBC and KTNF team members Close of public session UBLIC SESSION	KTNF & PFBC
3	16:35 18:30	Theme-based stalls arranged around the room each staffed with PFBC and KTNF team members Close of public session UBLIC SESSION Item	
3 4 EV	16:35 18:30 ENING P Time 18:45	Theme-based stalls arranged around the room each staffed with PFBC and KTNF team members Close of public session UBLIC SESSION Item Arrival, coffee and tea	KTNF & PFBC
3 4 EV ID	16:35 18:30 ENING P Time 18:45 19.00	Theme-based stalls arranged around the room each staffed with PFBC and KTNF team members Close of public session UBLIC SESSION Item Arrival, coffee and tea Kentish Town Neighbourhood Forum AGM	KTNF & PFBC Led by KTNF
3 4 EV ID	16:35 18:30 ENING P Time 18:45	Theme-based stalls arranged around the room each staffed with PFBC and KTNF team members Close of public session UBLIC SESSION Item Arrival, coffee and tea	KTNF & PFBC
3 4 EV 1D 1 2	16:35 18:30 ENING P Time 18:45 19.00	Theme-based stalls arranged around the room each staffed with PFBC and KTNF team members Close of public session UBLIC SESSION Item Arrival, coffee and tea Kentish Town Neighbourhood Forum AGM Summary of results of the neighbourhood planning	KTNF & PFBC Led by KTNF H Dittmar and B
3 4 EV 1D 1 2 3	16:35 18:30 ENING P Time 18:45 19.00 19:30	Theme-based stalls arranged around the room each staffed with PFBC and KTNF team members Close of public session UBLIC SESSION Item Arrival, coffee and tea Kentish Town Neighbourhood Forum AGM Summary of results of the neighbourhood planning work to date	KTNF & PFBC Led by KTNF H Dittmar and B
3 4 EV 1D 1 2 3 4	16:35 18:30 ENING P Time 18:45 19.00 19:30 19:50	Theme-based stalls arranged around the room each staffed with PFBC and KTNF team members Close of public session UBLIC SESSION Item Arrival, coffee and tea Kentish Town Neighbourhood Forum AGM Summary of results of the neighbourhood planning work to date Q&A Interactive session – responses to proposed	KTNF & PFBC Led by KTNF H Dittmar and B Savic, PFBC

APPENDIX 10

Camden Strategic Planning

ACCEPTANCES BY STAKEHOLDERS 31 January 2013

Alice Brown

Christopher Cross

Carmen Bishop (Boma)

Richard Burton

Mireille Burton

Hilary Barnes

Landowners

Landlords

landlord)

Agent)

landlord)

Alan Morris

Jennifer Walsh **Camden Transport Team** Tim Long **Camden Place Plan & Investment Team** Sara Dilmamode **Camden Councillors** Cllr. Georgia Gould Cllr. Meric Apak Cllr. Phil Jones Kentish Town Safer Neighbourhoods Team Sergeant Peter K. Ryan Schools

François-Xavier Gabet (Collège Français Bilingue de Londres) Alun Rhydderch (Collège Français Bilingue de Londres Trustee) **Religious establishments** The Greek Orthodox Cathedral of

St Andrew

KTNF Forum Advisors Landowners

Paul Brosnahan, Murphy Group Transport for London Steve Kearns TFL London Overground Sam Russell LOROL **Dartmouth Park NF Kentish Town Business** David Cronin (evening) **Community Centres and Youth** Ghassan Eid (Phoenicia) Clubs Joel Czopor (The Grafton) Ibrahim Isse (evening) (Somali Jon Matthews (Assembly House) Youth Centre) Wendy Sinclair (Kentish Canteen) Anne Neale (Crossroads Women's Centre) Paul Brosnahan, J Murphy "Mayor of London – Put NW5 on the Cycle Hire map" Pieter Conradie (Fortess Road Tim Sowula MAMA Forum (venue) James Peasnell (Fortess Road Liz Large (manager) Darren Maddox (bars manager) Pieter Conradie (Fortess Road **Camden New Journal** Dan Carrier

APPENDIX 11

AGREEMENT TO ENTER INTO A ME

Background

Kentish Town Neighbourhood Forum ("KTNF") has establish itself as a neighbourhood forum. The pronumber of objections from local residents and busin boundary has thus been referred to a Cabinet hear

At the general meeting on 12 December, 2012 the set up a Neighbourhood Forum ("NF") to be known ("NCTNF"). The proposed NCTNF boundary overla Area"), and it is no longer possible to amend the KT consultation and a new KTNF submission. Neither

Purpose

The Memorandum of Understanding sets out the lor to work together on areas of mutual interest. This A Understanding (the "Agreement") sets out the short the Neighbourhood Planning meeting on 5 February subsequent note of the meeting. In summary:

- KTNF will not object to NCTNF's proposed
- southern end of Kentish Town Road NCTNF will continue to involve KTNF in are
- Memorandum of Understanding attached to
- KTNF and NCTNF will not canvass the peo
- If there are no significant objections to NCT Regeneration and Growth will make the dec

The Chair of the proposed KTNF and the Secretary out in this Agreement and have thus agreed to enter to this Agreement.

The Chair of KTNF on behalf of KTNF and the Secn into the Memorandum of Understanding prior to the NCTNF.

Agreement

It is hereby agreed that the terms of the Memorandu effective from the date of this Agreement.

Signed on behalf of KTNF

No LANILI Sunter

Signed on behalf of the NCTNF

MI IAA

Date 27 March 2013

· as this Agreement is being signed prior to the their use here denotes the recognised organisi formation.

APPENDIX 11

EMORANDUM OF UNDERSTANDING	
submitted an application to LB Camden to posed KTNF boundary received a significant nesses and the decision on whether to approve this ing, scheduled for April 10, 2013.	
North Camden Town Area voted unanimously to as North Camden Town Neighbourhood Forum aps the proposed KTNF boundary (the "Overlap TNF boundary without additional public NF wants this to happen.	
ng-term commitment and process for the two NFs Agreement to Enter into a Memorandum of I-term issue of the Boundary Overlap as agreed at y, 2013 and set out in Brian O'Donnell's	
neighbourhood boundary, which includes the	
eas of mutual interest as set out in the o this Agreement ple and businesses in the Overlap Area INF's application, then the Cabinet Member for	
cision as portfolio holder	
of the proposed NCTNF agree to the terms set or into the Memorandum of Understanding attached	
retary of NCTNF on behalf of NCTNF wish to enter formal approval by LB of Camden of KTNF and	
um of Understanding attached will become	
(110750-2)	
1 st Mark 2013	
e official formation of both KTNF and NCTNF,	
ng body both prior to and post official	

MEMORANDUM OF UNDERSTANDING between Kentish Town Neighbourhood Forum and North Camden Town Neighbourhood Forum

1. This Memorandum of Understanding is between Kentish Town Neighbourhood Forum ("KTNF") and North Camden Town Neighbourhood Forum ("NCTNF"). It is about how we will work together to ensure that any planning or licensing development that may take place on any part of our mutual boundaries meets the aims and ambitions set out in our respective Neighbourhood Plans.

2. Each body has its own distinctive aims and ambitions for its own Neighbourhood Plan Area. However, we both recognise the importance that any planning or licensing development on our mutual boundaries could have on both areas within KTNF and NCTNF, especially related to HS2 and to the businesses in Kentish Town Road. This Agreement signals our intent to work together to ensure that our respective aims and ambitions are met. We recognise the benefits of working together to achieve our common interest.

- 3. This Memorandum sets out:
- our respective roles and responsibilities;
- . the outcomes we will achieve by working together;
- the working practices we will use to achieve them.

Our roles and responsibilities

4. Our roles are defined in statute and both KTNF and NCTNF are set up under the provisions of the Localism Act. The main purpose in that Act is to produce a Neighbourhood Plan to further the social, economic and environmental well-being of individuals and organisations in our respective Neighbourhood Plan Areas.

KTNF Plan – Main Themes

- 5. Below are the six main themes of KTNF's Neighbourhood Plan:
- i. Planning and Development
- II. Housing
- iii. Community, Social and Culture
- iv. Environment, Green and public space
- v. Transport and Traffic

vi. Employment, Business and Economy

NCTNF Plan - Main Themes

8 Community

1.00

- Identifying community and neighbourhood needs by consulting and communicating broadly . with the North Camden Town community.
- each area of our neighbourhood.

Sites

- promote neighbourhood infrastructure that meets the needs of its inhabitants and improves the quality of urban life.
- Identifying vacant and underused sites that can be better utilised.
- To identify and protect North Camden Town's heritage assets whilst ensuring they remain adaptable to contemporary needs.

Streetscape

- To improve the local street environment, to respect green issues, sustainability and the preservation and improvement of green open spaces and playgrounds.

Economy

- To support shops and businesses within the Forum Area to flourish.
- Forum Area.

Collaborative programmes and working practices

7. These themes will be delivered by the working principles set out here:

We need clarity and distinctiveness of role and to establish who leads on what and how we will work with each other and other bodies. We will define our roles, establish accountabilities and agree ways of working.

We will periodically review and agree these areas, by considering each organisation's strategic priorities. As other high priority areas emerge over time, we will develop new collaborative programmes to address them.

We will liaise with other bodies and organisations where appropriate, that could be impacted by any development relating to HS2 and any area along our boundary lines where there might be a development of mutual interest.

APPENDIX 11

- Preparing sustainable planning policies for development within the context and character of

- To press for the preservation of land or facilities used for public purposes and services, and to

- To support appropriate organisations to maintain and generate greater employment in the

10.00

We will liaise and consult with Kentish Town Road Action on all matters pertaining to Kentish Town Road, or a part of it, up to the railway bridge, south of Hawley Road.

8. We will, where applicable:

- · build towards a shared evidence base by exchanging information and data;
- collaborate on research and development;
- · encourage interaction at all levels, including developing strategies and advising others on delivery;
- pool our expertise and resources when working jointly to avoid duplication;
- · share our positions in response to policy initiatives and consult each other at the earliest opportunity;
- · communicate our collaborative work together to local government, partners and the public;
- · consult each other and contribute to strategies and policies of mutual interest;
- · establish mechanisms for collaboration at local level, including:
- An annual meeting of the Chair and officers of KTNF and NCTNF;
- A guarterly meeting of the Chair and officers of KTNF and NCTNF to exchange information and review progress;
- KTNF and NCTNF will be invited to all NF meetings relating to HS2 and Kentish Town Road together with other areas of mutual interest agreed at the annual meeting and from time-totime as required

Liaison and review

9. The relationship between our organisations will evolve over time and we will keep this Memorandum under review.

Governance of this Memorandum

10. The Chair (or relevant officer) of KTNF and NCTNF will own and sign off this Memorandum. Chairs and relevant officers of KTNF and NCTNF will meet regularly to put this Memorandum into operation and monitor outcomes and the overall progress on this Memorandum as outlined in 8 above.

Signed by and on behalf of KTNF*

Date 26 Mar 2013 SECRETARY

Signed by and on behalf of NCTNF* Date 26/3/2013

* as this Agreement is being signed prior to the official formation of both KTNF and NCTNF, their use here denotes the recognised organising body prior to and post official formation.

APPENDIX 12

Decision details Kentish Town Neighbourhood Forum and Area Application (CENV/2013/08)

• Find out more about this issue

Decision maker: Cabinet Decision status: Recommendations Approved Is Key decision?: Yes Is subject to call in?: Yes **Decision:**

RESOLVED –

- (i) and 2, pursuant to Section 61G of the Town and Country Planning Act 1990; and
- (ii) pursuant to section 61F of the Town and Country Planning Act 1990.

REASONS

For the reasons set out in the report

Publication date: 11/04/2013 Date of decision: 10/04/2013 Decided at meeting: 10/04/2013 - Cabinet Effective from: 19/04/2013 Accompanying Documents:

- Item 10 Kentish Town neighbourhood forum and area application PDF 175 KB
- Item 10 Annex 1 Application PDF 43 KB
- Item 10 Annex 2 Proposed Area PDF 2 MB
- Item 10 Annex 3 Constitution PDF 25 KB
- Item 10 Annex 4 checklist PDF 17 KB

APPENDIX 12

THAT the designation of the Kentish Town Neighbourhood Area be agreed as per the application in Annex 1 THAT the designation of the Kentish Town Neighbourhood Forum be agreed as per the application in Annex 1.

KENTISH TOWN

104

POLICY/PROJECT THEME: WORKING & SHOPPING 25 sheets

9	Policy/Project Intention	Like	Don't like	Comments
	ROAD SITE IMPROVE ACCESSIBILITY	0	-	 As long as employment level stays the same of goes up. Yes, needs improvement. But we need the recycling //tp centre, doo?; want to tose that. Emphasis on monoved accessibility. Emphasis on monoved accessibility. CFBL school (Holmes Road) would be interested in developing a mixed use - community is postsibility in this zone. Especially through Nohres Road. Accessibility very important - should be interested in developing a mixed use - community in this zone. Especially through Nohres Road. Accessibility very important - should be interested in developing a mixed use - community in the score Street Regis Road link. There have been mony tailed attempts. Sepectally public open space & footbath cycle path along railway and through Murphy lane to More Street Regis Road link. There have been mony tailed attempts. Go as test as you can on this. Go as test as you can on the Hnauth from Laghton Rot/Kentish. Town Rot/Fortess for the Hampsbeed Heatt. Open broked up through way. Go as test as you can on the more city industrial area is lacking in London. Agree to the Hampsbeed Heatt. Open broked up through the screes Arctic St through the fact for the the tast. Go as test as you can on the more city industrial area is lacking in London. Agree to the through not fee attracture. Over development would deprive us of a stress of space/more converted path. I. I. I
N	MIXED USE DEVELOPMENT IN MURPHY ROAD SITE. IMPROVE ACCESSIBILITY	16		 Emphasis on improved accessibility CFBL school (Holmes Road) would be interested in developing a mixed use - community sports/letsure tadiny in mis zone. Especially public open space & footballs tycle path along railway and through Murphy land to filampatead Health open builed [7] up through way.

APPENDIX 13



POLICY/PROJECT THEME: WORKING & SHOPPING 25 sheets

			-
Comments	4. Go as fast as you can on this 5. If limited in particular the view of the Heath from Leighton Rd/Kanlieh Town Rd/Fortess should not be obstructed. Over development would deprive us of a series of space/not crowded 5. This is all sensible, valuable thinking. Preserving these spaces is essential for the preservation of KT's local character.	 May depend on JR (stat)currently being pursued? This is all sensitie, valuable thinking. Preserving these spaces is essential for the preservation of K-T s local character. It is important for local community to keep small businesses in the area. 	 Studio/workerop at affordable rent! Member renuel ser Control teta this this hubbles as they are in a your the real transmension.
Don't like			
Like		17.	15
Policy/Project Intention		RETAIN OFFICES IN USE ABOVE SHOPS - PROTECTION OF EMPLOYMENT USES	SITE POLICY for ex-launderatto 39
g		69	4

APPENDIX 13

APPENDIX 13

	 Leightion Koao. Council owned property a. This property is viscant and should stay in community use. b. Suggested use - community meeting room 	***	 Mayoe move Law Cantre into this pulcing as they are in a very big one unnecessing. Staff from the Law Centre could be moved into 93 Laighton Road. Or as studio space. This is all sensible, varuable thinking, Preserving these spaces is assumital for the preservation of K Ts local character. 	
ία.	SITE POLICY for Camden Community Law Centre, 2 Phinos of Wates Road. Council owned property a. This property is in use at the moment but may soon be vacant. b. Suggested use - (etsure / entertainment. Add residentiatioffice use to make financially viable.	14 0 x 2	 A cinema if it is not going to be proposed in former Plaza Express building. It would be ruce to have a brinema or theatre on Prince of Wales (ex Law Centre) Other solvice services could be housed hard. Move to smaller unit. Cinema is a great idea Staff could be moved into 88 Leighton Road and the building could be redeveloped 7. This is all sensible, valuable brinking, Preserving these species is essential for the preservation of K. T a local character. 	



POLICY/PROJECT THEME: WORKING & SHOPPING 25 sheets

9	Palicy/Project Intention	Like	Dan't like	Comments
ŵ	SITE POLICY for the ex-Community Health Council. 197 Kentish Town Road a This property is vacant. Who owns IP b Suggested use?	16	7*2	 Needs to be retail not council use - pienty of noom off the main street for this sort of tang The is all sensible, valuable thinking. Preserving these spaces is essential for the preservation of KT's tool character Should be retail. Should be
	SITE SPECIFIC INCREASE PROTECTION OF SHOPS BY DESIGNATING FORTESS ROAD AND BRECKNOCK ROAD AS SECONDARY SHOPPING AREAS	2		 Agree strongly Agree strongly We need more support as small businesses vs big chains and hopefully trese measures withe scheve the We need more support as small businesses vs big chains and hopefully trese measures withep scheve the This is all sensible, valuable thinking. Preserving these spaces is essentiar for the preservation of KT's local character. As long as no implication on rent for shops already there As long as no implication on rent for shops already there As long as no implication on rent for shops already there Gat ris of one way system But how to encourage shop owners in move there? Sitrongly spree. Fortess Road is on the cusp of providing strong and interesting local shopping with independent stores. This mix should be maintained and encourages) it is a community local point shopkeepers know soch other Provided Fo/FR (sic) research backs this up
το	TIGHTER CONTROLS ON CHANGE OF USE TO NON-RETAIL USE IN SECONDARY SHOPPING AREAS	ē.	EN	 Agree Agree We need more support as smell businesses vs big chains and hopefully these measures will be achieve bits This is all sensible, valuable thinking. Preserving these spaces is essential for the preservation of KT's local character. Not sure as younger person who rents in KT Vd like to see more housing available to buy m reasonable price. Very much agree Very much agree



POLICY/PROJECT THEME: WORKING & SHOPPING 25 sheets

ention Like Don't Commants	ION OF NON 23 1 1 Agree strongly ARY (e.g. no more strong) (e.g. no more strong) (e.g. no more strong) (e.g. no more agree. (e.g. no more preservation of KT's total transacter (e.g. no more (e.g. no more (e.g. no more preservation of KT's total transacter (e.g. no more preservation of KT's total transacter (e.g. no more (e.g.
Policy/Project Intention	RESTRICT CONCENTRATION OF NON RETAIL USES IN SECONDARY SHOPPING FRONTAGES (e.g. no more than 2 corsecuive betting shops)
9	05

APPENDIX 13

10 SITE SPECIFIC 24 1 Yes plase ortain local/cormer shope PRESERVE RETAIL USAGE FOR LOCAL CORNER SHOPS AND COOVENIENCE STORES 3 Kentsh Town as independent as possible LOCAL CORNER SHOPS AND COOVENIENCE STORES 3 Kentsh Town as independent as possible 3 Kep Kentsh Town as independent as possible 4 Important tole in local community 5 Especially Leverton Stores, very righ quality food	-		8. If there is a demand for betting shop allow them as money shop. No control of type of shop.
		-24	 Yes please retain idealronmer shops This is all sensible, variuable thinking Preserving these spaces is essential for the preservation of KTs local preservation Keep Kentsh Town as independent as possible Important role in local community Especially Leverton Stores, very high buality food

108

KUN HAIT TOWN

POLICY/PROJECT THEME: PLANNING & DESIGN 22 sheets

9	Policy/Project Intention	Like	Don't like	Comments
÷	LONG-TERM PROPOSAL FOR HOUSING AND DECKING OVER PARTS OF RAILWAY LAND FROM KENTISH TOWN STATION TO CAMDEN ROAD	9	2	 Beems like a good klea for more social housing. Creat idea though ixely to be expensive and take time Undepoted – would like to seet more detailed proposals Impractical axpensive engineering project Massivs, interactical and expensive But keep as can here - wood more pedeshian and safe cycling routes and green space Fantastic idea! This is great but how realistic?
2	KENTISH TOWN SOUARE AND PUBLIC REALM AND PEDESTRIAN IMPROVEMENTS TO THE HIGH STREET	7x 7 7 x 1	4	 Appears to make the junction even smaller for coad traffic. Traffic already extremely congested and consecuently pollution extremely tad in Kentisth Town Road Eluary padestrian high street. Could also the better for cyclists Eluary padestrian high street. Could also the better for cyclists Generations as this space meeds improving in order to bring life into KT High Street. Concompleted that current tain with not resolve congestion. Would be groot to increasestreadilm more land over railway tracks in order to have more strenged that current tain with not resolve congestion. Would be groot to increasestreadilm more land over railway tracks in order to have more area. That way one could also envisage a cycle tane on KT Iligh Street. Lake to knew or track in completion with Bracknock/Tomano area. That way one could also envisage a cycle tane on KT Iligh Street. Lake to knew or track flexibility of uset. Inview of public service traffic (Files Brgade, Ambuances, Police, 4 hus routes) the tai impractics. If will nevely serve to cause more delayspolution in Kentish Town Road Inview of public service traffic (Files Brgade, Ambuances, Police, 4 hus routes) the tai impractics. If will nevely serve to cause more delayspolution in Kentish Town Road Inview of public service traffic (Files Brgade, Ambuances, Police, 4 hus routes) the tai impractics. If will nevely serve to cause and any raitery Yes but - and impractical. KT Road is a major artiery Yes but - and impractical. KT Road is a major artiery Yes but - and impractical. KT Road is a major artiery Yes but - and impractical. KT Road is a major artiery Yes but - and impractical. KT Road is a major artiery Yes but - and impractical. KT Road is a major artiery Yes but - and impractical. KT Road is a major artiery Yes but - and impractical. KT Road is a ma

SEM 15th YOWM

POLICY/PROJECT THEME: PLANNING & DESIGN 22 sheets

Comments	1. Any North South Street ag. Lagy Margaret as green park! 2. Who funds 12
Don't tike	57 17
Like	ŵ
Policy/Project Intention	Project KENTISH TOWN SQUARE A FUNDING PRIORITY PROJECT KTNF will actively promote line creation of a new Kentish Town Square by working with Network Rail, TIL, LB Camden, seek to Funding opportundles, run design competitions etc.
9	Project A

APPENDIX 13

DRAFT PLANNING & DESIGN POLICIES FEEDBACK 07.12.13

APPENDIX 13

 Could have a detimental effection existing shops in KT Rd which already has several 	vacant shope 2. Planty of work/ive occupation already. How dots such a policy sit with A3 restaurants and dates? 3. NOT WORK LIVE at ground level (it could become a front for residemial use at ground level) 4. Who makes this policy?	 But isn't this already being done by Camden Council and local Neighbourhood associations? Agree strongly, Important to keep new developments in scale with existing neighbourhood Save anything working 	 Consideration required during planning stage to ensure quality standards are maintained through construction Some orgine of uniformity for the area
1	r-	7	12
SITE POLICY FOR FRIDESWIDE	PLACE AND WOLSEY MEWS	POLICY ON BUILDINGS OF ARCHITECTURAL MERIT AND DESIGN: REQUIREMENTS FOR DEVELOPMENT	DESIGN PRINCIPLES FOR NEW DEVELOPMENT
E.		14	2

110

POLICY/PROJECT THEME: PLANNING & DESIGN 22 sheets

8	Policy/Project Intention	LIke	Don't like	Comments
\$	-	10	m	 Leave Regis as industrial Some uniformity. Not more shreds!
	AND THE MURPHY'S SITE)			 Peocession and cyclist fourte should be provided from K. Tupe bisuon to reach thru Murphy's site.
	16.3 the long term aspiration of the KTNF is for a comprehensive redevelopment of the sites with the following objectives.			4. Not clear arough or detailed arough description for me to judge! Is green space included? It should be – a green comdor. And 16.3b) is not firm arough – bridging or rating over the railway me should be a positive policy, not just "welcomed".
	a) the new development should form an integrated part of the townscade, fully			5. I don't understand this with to redevolop Regis Road. Decar't it already provide joins?
	permeable and raked in to the existing surrounding areas with stretts adopted by the London Borough of Cambon			 Safe bike/sedestrian route to Anctic St. Green space?
	b) a co-ordinated redevelopment of the Reoris Road and Murchwis side would be			8. Master plan shown ce pleostea
	welconned in particular if that included the bridging or reiting over of the netway line that			These proposals are very well thought out with details remaining to be filled in. If is hard to be specifications what exactly I support. But the principles are sound. Well prime.
	divides them; c) any redevelopment should preserve ine same amount of industrial flooreoare as induv			 Would be a good place for more SOCIAL rented housing. There also was a public footpath from Woodyard Close to Regis Rd which has been blocked off by Murphy's!
	but in principle the radiavalopment should be mixed use with industrial, office, residential			
	and other uses to form a suster-table new part of Kentsh Town It will be enportant for			
	conditions to be attached to allow light industrial use to continue once new residential			
	accommonation is occupied. d) any application for redevelopment should			
	be accompanied by proposes for coucational and other securities in the with Campon's			
	Borough wide policies:			
	not exceed that of the surrounding area. The			
_	height of the police section house in Holmes Road will not be taken as a necestant in terms			
	of height			
	1) the design of any new development another be of the method surface and should be another be of the method surface and should be another be an another surface and should be another be an another surface and should be another be an			
	reviewed by a distinguished design panel.			
-	Architecture and the Built Environment			
	Representatives of the KLNF should be			



POLICY/PROJECT THEME: PLANNING & DESIGN 22 sheets

	Policy/Project Intention	Like	Like Don't like	Comments
	invited to any such design review. g) an element of planning gen front any redevelopment of these sites should contribute towards environmental improvement projects on Kenitan Town Road and in particular proposals for Kenitah Town Square			
4	DESIGN PRINCIPLES FOR EXTENSIONS AND MODIFICATIONS IN RESIDENTIAL AREAS	£.		 The street art rollers are fantastic. No more kebab or betting shops. Agree strongy with 17.1–17.2 - fine but needs to be sensitive to neighbourhood. Sustainable design should be encouraged. Isonit rule already the case?
	17.1 applications will be welcomed where a) they respect the overall character and appearance of the area and take in to account the existing arriently of neighbouring properties:			4. Focused on high quality rather than prescriptive approach 5. Fneae proposals are very well thought out with defets remaining to be filled in. It is hard to be specific soout what exectly I support. But the principles are sound. Well done.

	 b) there will be no unacceptable impacts on the character or appearance of the area or the amenity of neighbours; c) they are of high architectural quality; d) they have the support of immediate neighbours. 17.2 modem design will be acceptable in principle. 		
₽. 	DESIGN PRINCIPLES FOR SHOPPING STREETS. Applications for acutarisament consamt and other applications will be welformed where: a state agents boards will always be removed after a maximum period of 14 days after a sale is completed b) ofstato agents boards will be removed after a newritum period of 8 works even if no sale is completed c) shop front advertisements are at fascia level d) shop front advertisements are at fascia level	\$ e	 Court go halogen lic lights KT Road needs more visually appealing facates. No tacty signage Restriction strouth only appy to design without "off putting" and altensing certain types of strocs KT s II needs to retain its diversity. Risk = attract only post strops? Could they go further to be more visionary for the street? A quaint colour scheme or etyle of strops frantage? Tridying up street furniture ~ redundant posts/signs to make II strarter would help. Improve shop fascies, frontages

9	Policy/Project Intention	Like	Don't like	Comments
	the glass of the shopfroot f) security blinds are integrated in to the shop front and are designed to allow views in to the shop front at nght,			9. These proposals are very well thought out with details remaining to be filled in it is hard to be specific about what exactly I support. But the principles are sound. Well done 10. I don't know it due to be pleasanter for this, built bink the ambience of K Town Bd needs reduced improvement just to be pleasanter.
5	DESIGN PRINCIPLES FOR INFILL DEVELOPMENT	¥.		 Be readistic Don't rush. Don't infil too introh. MAKE IT AFFORDABLE. Priority for those who rent in NW5. Yes, provided infil does not result in something too dense, egil changing a "suburban" aribierce to an "urban" one. We need to be very careful not to make avery inch built on. Not entirely in agreement - need to be very careful not to make avery inch built on. Not entirely in agreement - need to be very careful not to make avery inch built on. Focused on righ quality rather them prescriptive approach These proposals are very well throught out with details remaining to be filled in. It is hard to be specific about what every well throught out with details remaining to be filled in. It is hard to be specific about what every vell throught out with details remaining to be filled in. It is hard to
50	DESIGN PRINCIPLES FOR MODERN DESIGN	12 1 × 2		 Not too high Should have some respect for the area and Victorian development Focused on high quality rather than prescriptive approach Focused on high quality rather than prescriptive approach Focused on high quality rather than prescriptive approach These proposals are very well throught out with details remaining to be filled in. It is hard to be specific about whell exactly I support. But the principles are sound. Well done.

DRAFT HOUSING POLICIES FEEDBACK 07.12.13

DRAFT HOUSING POLICY 21 Site policy for future development of the Veolia site, HolmesRoad / Spring Place Like: 24 Don't like: 0 Comments •Social housing and facilities like nursery, health centre
•Should definitely be used for housing BUT does this area include the Council depot as well? •Affordable housing
 Keep as much affordable and social as possible Yes to key worker housing or affordable rental but not to include sale outside area.
 Good idea for social housing Mixture of housing / affordable workshop space. Live / work? Vital
 If it became available for housing CFBL might be interested in a sport/multifunction facility in basement. So long as it is keeping with the area – not flimsy If site was available OK. But it's vitally useful to have a recycling centre here, we need it
DRAFT HOUSING POLICY 22 Site policy for future development at Frideswide Place / Kentish Town Library Like: 20 Don't like: 0
Comments Social housing or workshops As much affordable and social housing as possible Potential for mixed use with GL business/commercial and housing above. Consider live-work and creative indy start ups. Vital
•Library is a vital resource. Where would it go?
DRAFT HOUSING POLICY 23 Site policy for future development of York Mews / Section House / Police Station land Like: 21 Don't like: 1 Comments
•Social housing •Affordable housing
 As much affordable and social housing as possible Potential for major re-development here. High density. Need to be accompanied by suitable urban-design and public realm. No need to demolish building. Keep and re-use for

mixture of housing and workshop space.

Vital

•This is outrageous that it's empty. So many homeless people who need homes. V shocked. •Need more info

DRAFT HOUSING POLICY 24

Site policy for future development of the Fire Station, Highgate Road

APPENDIX 13

Like: 17 Don't like: 4

Comments

•Social housing on top but good sound insulation

•If this is proceeded with the whole triangle including the hire company and 2/3 shops must be taken as one site even if compulsory purchase required.

•Already development at Piano yard

Pocket park and keep it

•This is strange

•Keep Fire Station in any development

•Area already getting v dense eg piano development and Greenwood Place. Do not want high rise and dense. Need some green space.

•Keep low rise. Provide workshop and studio space •Vital

•Must keep Fire Station

•So long as Fire Station stays – there is space for some development.

•OK to develop some, but keep some space for firemen to exercise outdoors

DRAFT HOUSING POLICIES

general / overall / other comments

•Prefer social housing, the need is immense in Camden •Generally, do we simply support all of Camden's policies regarding proportion of private/social housing?

•Gottfried Mews already earmarked for development

•We need current planning zones B1 etc

•We need future employment land before ? uses equitably

 $\ensuremath{\bullet}\ensuremath{\mathsf{We}}$ need future housing numbers needs before ? uses

•We need to retain some employment and services in the area. Too much housing development without an

expansion of services would overload the area. •Need more affordable housing as average 1 bed flat on KT is £308k. Affordable housing shouldn't be the same as social nor should they always be together. •Don't want to over build though no high rises.

•Re-develop or knock down and rebuild in sympathetic style to Victorian buildings in the area. •Use for private accommodation not office space apply to all these buildings. No more social housing or student accommodation.

•All these things are vital!

•General comment on all these areas. Let's not lose the character that makes it a pleasant place to live. KT cannot afford to infill every spare space with housing especially high rise because it is fairly open and spacious with large green areas such as Hampstead Heath and Highgate Woods adjacent. The last thing we would want to do is make the density too 'inner city' and lose the character that makes it open, tree-lined and spacious in feeling. Eg building above the fire station would not fit the general lowrise nature of the main road up to the Heath.

DRAFT GETTING AROUND POLICIES FEEDBACK 07.12.13

GETTING AROUND POLICY 29

Ensure any development in the Kentish Town Industry Area (Regis Road) is conditional on improving the environment of the area. In particular re-instating eastwest and north-south access for pedestrians and cyclists into and through the area.

Like: 35 Don't Like: 1

Comments

•Yes yes yes yes yes!

•There was a public footpath from the Woodyard Close estate to Regis Road which has been (several years ago) blocked by Murphys

•With 2 schools in Holmes Road and 1 police station it is important to improve east-west routes for bikes and pedestrians

•I agree with all of this

•Regis Rd is already orderly and well laid out. Access as suggested is good

Cycle link Regis Road – Holmes Road cutting out KT High St
But a long longstanding issue re access from Spring Place
/ Arctic St. Is the power of private ownership so intractable?
There are policies relating to Regis Rd in several parts of the plan (eg design). It might be an idea to combine them.
As a pedestrian the postal depot & recycling schemes are a long way to walk! If there is a shorter route in I'd fully support it
Blue cycle route from Highgate to Central London
Including cycle paths for safe cycling (also for kids) would be great

Camden Cycling Campaign are v interested
Not everyone can cycle – 1. age 2. infirmity 3.luggage, not a lot of thought by cyclists for those who don't.
Gated link between Spring Place and Regis Road Estate should be reopened

GETTING AROUND POLICY 30

Any new development to consider incorporating stations for bicycle hire Like: 22 Don't Like: 5 Comments •Should not 'crowd out' public space •? Encourage residents to hire their own bikes & include bike stores with their homes

Station canopy area?

•And more ordinary bike stands would be good •Too many bikes! This is London not Amsterdam

GETTING AROUND POLICY 31

Accessibility of transport hubs at KT West & KT stations. Any development plans at these 2 venues should directly address the issue of creating step-free access. Like:30 Don't Like: 0 Comments

•Steps at KT station are really steep and need resurfacing

•Also make new exit from KT station rail into Leighton Rd and plus get Midland Mainline to stop and allow passengers at KT Rd access

Very important. Mothers and pushchairs and the ageing population cannot access Overground at W K/Town or First Capital Connect at KT due to staircase access only.
Lifts needed at KT First Capital Connect station
Lift from KT station to railway lines urgently needed.
Must be inclusive

•Lifts for Capital First are overdue and there is plenty of space

GETTING AROUND POLICY 32

Ensure the footbridge over the railway line at Ingestre Rd/Churchill Rd is maintained /improved as an important pedestrian link in conjunction with any development in the vicinity around Ingestre Estate or Little Green St/College Lane.

Like: 30 Don't Like: 0

Comments

•The bridge is a nightmare for families with children in pushchairs, age and it is a very dark and scary space. Yet

as a shortcut to tube stations it is invaluable. Some

redevelopment will be very welcome.

•Potential for ramped access for bicycles and prams etc

Lighting should be improved too

•Should be improved anyway threatening to walk

•Could include a bike ramp

•Camden Cycling Campaign v interested

•Would be good to include facility to transport bicycles over the footbridge more easily

The footbridge is in a bad state and poorly lit at night. Any development of Ingestre Road is welcome (I am a resident) but the Conservation Volunteers were not supported by locals, nor endeavours to grow vegetables on the estate.
Definitely needs to be better lit.

GETTING AROUND POLICY 33

Introduce significant traffic calming measures or introduce revised routing to known 'rat-runs' at Angler's Lane and Sandall Road.

Like: 23 Don't Like: 4

Comments

•Camden Cycling Campaign are very interested in this •Get rid of one way systems in Leighton Rd etc and no entry to roads leading off KT Rd

•Contra flow bike lane Angler's Lane

•Angler's Lane has already traffic calming measure but yes (like) Sandall Road

•Will require Police/Camden co-operation re enforcement •So long as the solution doesn't become another road's problem

•There are too many speed bumps around already Anglers Lane no Sandall Road yes

DRAFT GREEN & OPEN SPACES POLICIES / PROJECTS FEEDBACK 07.12.13

9	Policy /Project Intention	Likes	Dislikes	Comments
34	Protect the four public open spaces within the KTNF area from encroachment by neighbouring. development.	50	ø	Montpeller Gardens could do with (illegible) ramping Falkiand Place needs regular attention to discourage use as a toilet, drug den, gathering point for foul mouthed aggressive leenagers. This is very important. Development is a huge threat to our green spaces. We must not allow them to be lost or reduced. One person made 6 "like" checkmarks; another made 2
\$	Protect, enhance and develop biodiverse habitats.	25	D	Could the council be persuaded to be less brutal when pruning trees eg in Lady Margarel Road?

KENTISH TOWN

			_	Stop the council cutting down trees in residential streets because of insurance companies and not replacing these. One person made 2 "like" checkmarks
36	Develop network of green pockets within the KTNF area.	26	0	Atthough how are they funded Including gardens developed by residents in Raglan Street and homes (vs?) promote planting under street trees.
8	Promote public-orivate collaboration to provide new initiatives which help make Kentish Town more sustainable	24	ø	Ban plastic bags? Local reward scheme? Have you spoken to Transition Kentish Town? Make it an essential part of planning processes. Adopt-a-tree in a planter on Kentish Town Rd eg silever birch/lemon/strawberry/anything then children on the way to school and shoppers could water them.

116

POLICY AND PROJECT THEME: Green and Open Spaces

9	Policy /Project Intention	Likes	Dislikes	Comments
æ	Kentish Town Road Green Gateways.	24	ø	The whole of KT Rd needs improving just to be more salubrious, less scrufty. Full of character still but more pleasant! Great to have more trees in ILTHR Footpath to Heath via RR track and Murphy
0	Promote better use of open green space to benefit more people.	24	ø	How about covering over the main (illegible) in the Gaisford Road area and turning It into a park. Ensure maintenance. TAs + res. Assns. Involved? Ensure maintenance. TAs + res. Assns. Involved? Some estates have large areas of mowin grass. Why not use some/most of the spaces as allotments for residents and wild flowers etc for bees and other insects for birds. Plant more trees on roadsides, encourage planting under trees. Stop the council coming up with proposals to build a green spaces eg Willington Estate and now selling off the garages for four storey blocks of flats. Transition wants people to plant hops to make Kentish Town Brew.
	Enhance Kelly Street / Prince of Wales junction.	11	0	
ш	Review layout and planning of existing public open spaces	2	0	
u.	Maintain Highgate Road green frontage.	13	ġ	Would like to see more green space in that area Very important. Tally Ho new building has already made this area more urban. Wrong development of fire station or



POLICY AND PROJECT THEME: Community, Social, Culture

9	Policy /Project Intention	Likes	Likes Dislikes	Comments
8	Statement of Community Involvement. Applications for major development or proposals are required to be accompanied by a Statement of	25	Ø	Good ideal Important that developers don't just highjack an area at sole profit considerations. They should be held to consider existing community as well as adding green spaces or other type of space where one can congregate and have
	Community Involvement			less anonymous neighbourhood.
				Kentish Town is a very special area and should be preserved from development!
				Build a database of organisations able to be constructively involved
				What short meenving community assale such as whe

APPENDIX 13

What about preserving community assets such as pubs and prevent them from being transferred to housing stock? Essential to promote inclusive communities and resist ghettolzetion. All essential in generating and sustaining community All essential in generating and sustaining community Very necessary-(illegible) or "lip service" Very important! Good! Yes a 27 Developments will be favoured that retain public access Retaining public access 38



POLICY AND PROJECT THEME: Community, Social, Culture

9	Policy /Project Intention	Likes	Dislikes	Comments
40	Protect small scale workshops, light industrial premises and local independent enterprise	58	Q	Yes Local businesses mean less travelling to work. Refuse planning permission to convert industrial units to residential Yes Al affordable rents! Al affordable rents! Badly need to retrain mixed planning use, not overdevelopment of private residential. Demolition of small scate workshops in order for developers to raise rents and make money is anti-social and discourages individual enterprise. All essential in generating and sustaining community
41 and project G	Provide facilities for community use for recreation and meeting facilities at affordable rates	26	0	Yes Community facilities are vital to the well being of the community Very important All essential in generating and sustaining community
42 and project H	Retain and identify existing areas, providing informal social space.	52	a	Not quite clear what you mean. I support keeping these areas interactive. Yes. Important for well-being And expand. v. nice All essential in generating and sustaining community



POLICY AND PROJECT THEME: Community, Social, Culture

	Policy /Project Intention	Likes	Dislikes	Comments
μ.	Reinstate public Iollets	56	0	Toilet (illegible) such as seen in Paris that are self cleaning. As the residents get older they have a greater need of
_				public tollets Or have them developed in to bar/café/gallery.
_				Not sure
_				Yes please the "closed" toilet is a bit of a wasted facility
_				Yes please
				Or replace with more appropriate facilities such as pop up facilities.
_				Should be reinstated. I miss them,
				A CONTRACT OF A CO

This theme should be much stronger. Might include: community ownership of assets of community value: new and enhanced community facilities: development of hubel to host activities including sports, leteure, educational, and faith activities, improve links with voluntary and community sector outside the area. In fact there should be a section in the plan on encouraging Cannen to have Cit. policies and setting out our proposed use of Cit. We should link tress policies to planting gainfoormunity lawy funds. Don't forget a proportion of any Cit. raised comes to NP area. The side streets off Kentish Town Rd are used as public toilets (eg against walls) need (illegible) All these proposels are assential to preserve the unique lacal character of Kentleh Lown from enonymiang development by well-funded corporate interests. One respondent wrote two check marks 불 You need a separate temployment' theme to address a support existing and new businesses. (respondent only left his email address, maybe to add to our mailing liet?) Paul Walt: Should we have a policy to preserve the Regis Rd recycling facility? I like the approach of all these points! Strongly agree We reed a dinemal! Keep recycling centre Respondents: 30 Other Comments

KTNF Neighbourhood Plan public meeting Q&A discussion notes 07.12.2013

HH 'Spot' Notes, Q & A Session, KTNF Public Meeting, 7th December 2013

(Note; These are not minutes, only HH personal notes taken on the spot.)

Q. How long KTNF?

A. Forum approved 6 months ago, but working for 18 months. Can now draft policies. Neighbourhood plan has statutory powers.

Q. What is Process?

A. Forum can now produce a plan. Draft to go to Council for comment and approval. Must go to independent examiner - 6 weeks. Then Referendum. Caroline explains history of public meetings and street engagements.

Q. Who writes plan?

A. Separate groups worked on the six main topics now after today's comments these all brought together.

Q. Will affordable housing cause job loss at Regis Rd.? A. Don't want job loss – can put mixed housing above employment use.

Q. Policy wishes rather than definite plan? A. Plan has life of 15 years, can be amended after 5 years. Can see policies as 'What if'? - meaning what if sites become available for redevelopment, then this is what the community wants to see in new development.

Q. Status of plans?

A. At least 15 to go through referendum. Complicated locally as Camden still in process of revising their Plan, and KT Neighbourhood Plan must comply with Camden's and The National Planning Policy Framework. Camden set down requirement for 50% affordable housing for any large residential scheme.

Q. Can small infill sites be put on a map? A. Yes.

Q. Working / Shopping group lacks locations for more future employment?

A. Limited opportunity, except for Murphy & Regis Rd. sites. KT has both large and small employers want to retain this mix. Also want mixed development Ends.

unlike ex Jewish Free School site which only has housing. (Actually it includes sports/leisure). National policy for change of use from office to residential mentioned.

Q. What about more schools and GP services? A. Council wide policies cover this.

Q. Can South Kentish Town Tube Station be reopened?

A. TfL say too expensive, but new development suggests this would be worth fighting for.

Q. Can plan be more pro-active on traffic and transport?

A. Role of plan is primarily used for assessing response to planning applications.

Q. How are policies paid for?

A. CIL money. Forum will be consulted on priority for spending 25% of money received after planning consent granted for new development. eg. This could pay for pedestrian improvements. Also potential cash from Community Assets.

Q. What about Public toilets in High Street and cycle ways?

A. Conversations on going with Camden re: funding

Q. Can forum make representations higher than the local Council on matters such as air and noise pollution. A. The process is as described before.

Q Any contact with neighbouring forums, eg Dartmouth Park. A. Yes with all. Memoranda of Understanding signed.

Q. Are Plans actual or aspirational? A. Planning system works on basis of approving applications that are submitted.

Q. How does Plan respond to change? A. Plan lasts for 15 years, but Forum can renew it. However Forum survives for 5 years then must reapply to council for consent to continue. Neighbourhood Councils can be democratically elected by local communities; powers are within the Localism Act.

APPENDIX 14 Online comments on Kentish Town Online Neighbourhood Plan

(N.B. Spelling, grammar etc. not altered.)

FIVE SEPARATE ROOMS

1: IDEAS FOR SITE SPECIFIC PROJECTS FOR KENTISH TOWN

Slide 1: Ideas for site specific projects

Do you use these places? Do you have ideas of how they could be improved? Click on the map to find out more about each one and leave your feedback.

3 comments

Nell Godwin perhaps and independent cinema or theatre

Nell Godwin we need more affordable housing

because people will be forced to move away

Iola kenworthy (Eleanor Palmer Primary) i think that maybe working on one project at a time would be easier as you would be fixated on that one building.

Slide 2: Frideswide Place

Frideswide Place is behind Kentish Town station, just off Islip St. It is owned by the council and one day will be developed. What would you like to see here?

Which other Mews would you prefer Frideswide Place to look like?

What scale do you think the development should be? 2 storeys? 3 storeys? 5 storeys?

8 comments

Maria Iturri

I think there should be access to the station from here. I would have trees, vertical planting, roof gardens with a mixture of shops and cafes

Roly W It would be better to h

APPENDIX 14

Nell Godwin very run down we need to spruce it up Daniel Gould 3 storeys with a mixture of housing, private units helping to pay for affordable ones. Liz S 2 storeys with high ceilings and plenty	pedestrian traffic go through the middle and keep them away from the road, apart from the crossings of course. Perhaps a fence along the side of the road with space for small pop up stalls along it. I'd also like to see the units be appointed to businesses on some kind of rotation or voting system where they get a 6 month lease but we can choose who they are.
of space with roof terraces for better quality of life	Robert Goldsmith Sadly this is such a busy intersection I
Gregory Munson This should be developed as high density private housing according to the NPPF because the country needs housing. Let inventive architects	cant see this working unless the cars are put in a tunnel or the whole square as some raised area. Better to floor over
innovate.	Roly W I agree with this.
Harriet Atkinson Housing which fronts on to that street, to make it feel safer (especially at night) would be good. However, it should be modest in scale so it	Lucy Foster (Eleanor Palmer Primary) It would look nice to have more greenery as well as cafe's under the shelter
doesn't encroach on Kentish Town School play spaces	Anneke Elwes more stalls and greenery
Robert Goldsmith given the fabulous transport links of kentish town I think density in development should be allowed whenever reasonable - such a her. So 3 storeys. with at least one affordable	Maria Iturri I love the idea of the square, it can be done, KT needs space without traffic. Traffic is awful, here, dangerous and so frustrating for anyone living here, it needs to be tackled.
housing. Anneke Elwes Ideally 2 storeys to keep them mews- style. Some well designed social housing would be good and maybe	Daniel Gould It's a busy and necessary intersection that can be tweaked but made into a Square? That's just not realistic.
also a few inderpendent shops to run parallell with the high street	Liz S Encourage the traffic to go down Archway Road instead?
Slide 3: Kentish Town Square What would you like to see in Kentish Town Square?	Liz S It would make a good focal point for the area. Need to regulate traffic for it
11 comments	to work
Roly W It would be better to have the	Gregory Munson Any "square" should be beside rather

than at the road intersection which is an important route into and out of London. So by all means deck over the platforms but do not impair road traffic. This goes for other such sites around London.

Harriet Atkinson

This is a great idea but because it is a really crucial traffic junction in four directions I can't see how there could be a much greater level of pedestrianisation without the traffic flow being impaired and enormous tail-backs happening up and down those routes. Would be great to see more regular stalls under the market place in addition to The Last Bean and Natasha's flowers

Slide 4: Shops on Fortess Road and west Brecknock Road

Do you use the shops on Fortess Road and west side of Brecknock Road? There is a risk that they could become non-retail, e.g., betting shops or estate agents.

Do you think that the shops in Fortess Road and the west side of Brecknock Road need help? And if so, how?

6 comments

sam turpin (Eleanor Palmer Primary) the shops on fortess road were pretty feeble but now the standards are really going up we have a good quality ice cream place that is very popular (ruby violet) . also we have a nice butchers and fish shop, and stingray. but the flats look so messy we need to fix that

Daniel Gould

The western, lower end of Fortess Road is a dead space, commercially. Turn it residential, thus helping with the housing shortage and consolidating the popularity and importance of centres of commercial activity along Kentish Town road and further up Fortess Road nearer Tufnell Park tube.

John Hauxwell "Friends of Fortess Road" is a local

group that has lobbied these shops and is providing support. We are concerned that their rentsrates are increasing unsustainably and we want to encourage food shops like the new meat and fish shops.

Liz S

this needs encouraging as there are many promising new shops and cafes which improve the area (though need to keep some local shops for the mobility impaired to still do their shopping). Need to ensure rents not allowed to get out of control

Gregory Munson

Shopping should be consolidated in Kentish Town Road. Tertiary shops should be converted to residential. The country needs housing. People increasingly shop online. The centre of London is not far away. Supporting Kentish Town Road makes it more viable as a retail centre.

Charlie Beckett

There is a growth in green grocers, ice cream, butchers as well as cafes so I think the mix is quite healthy

Slide 5: Camden Community Law Centre

This magnificent large building has potential for lots of uses in the future (e.g. theatre). What would you like to see it become?

What groups do you think could use it?

Would you like to see additional use as: a. Housing? b. Offices

8 comments

Maria Iturri Theatre or independent cinema would be fantastic.

Daniel Gould

It should be sold for private housing, ensuring the council get a good price for it and a decent redevelopment is carried out.

Liz S offices, performance space, some live-work units. the road is quite busy so not ideal for housing. Camden to keep hold of it, ideally

Gregory Munson

If it is owned by the Council and underused or superfluous it should be sold for redevelopment on the open market which will determine the most needed use.

Liz S

the market doesn't always determine the most needed use, rather the most profitable. They are often different.

Harriet Atkinson

It would be great if it could be either affordable housing or offices for a community-focused organisation.

robert goldsmith affordable housing would be fine

Anneke Elwes

Always good to have performance spaces such as theatre or cinema (but hopefully we'll be getting that at old Pizza Express building. Above would make good flats.

Slide 6: Kentish Town Industrial Area

Our proposal for the future of the Regis Road site and Murphy site, if they are ever to be redeveloped, is mixed use development - housing and industry/business.

i) Regis Road Site: Do you agree that the same amount of workshops and industrial use should be retained today at ground level with affordable housing above?

ii) Murphy Site: Do you agree that this should be a mixed development incorporating residential and industrial use with a degree of landscaping? iii) What do you think about greater/better access from Arctic Road into the Regis Road site? If this was opened for cycling and pedestrians would you use it?

6 comments

Maria Iturri Access from Artic Road into Regis St would be so useful, I definitely would support it

Liz S

I would like to see more workspaces than residential as this will benefit the neighbourhood more allowing small businesses to locate a develop here. So workshop spaces that would be suitable for useful local businesses eg mechanics, carpentry, musical instrument manufacture and repair, artisan food.

Above I would like to see artists' studios with controlled rents and some exhibition spaces. then finally some affordable housing, including units large enough for families, and of course some landscaping

Emmy Doye

I would definitely use a 'cut through' to Regis Rd. Anywhere that you can find room to build social houseing should be encouraged. Affordable in Camden is a misnomer

Gregory Munson

If there is a need for employment use this is a good site for it but the open market will determine the best use for it. Currently it is a commercial site and I forsee this continuing but I see no reason why other uses could not accommodate the airspace above as a lot of it is single storey which is a wasteful use of land especially in central London.

robert aoldsmith

Maybe. But given the potential noise from the industrial units and such a large site why not just have a new affordable housing estate separated from the industry.

Anneke Elwes

Mixed use would be good and good opportunity for housing

Slide 7: Greening of Kentish Town station platforms

We are keen to encourage the greening of Kentish Town station. Would you be happy to see the disused large planters on Kentish Town station platforms re-established with planting like the example in the picture here?

could benefit from similar planting?

9 comments

sam turpin

this is an amazing example of what we can achieve in kentish town not many stations have nice good looking plants in them if we get more of this in kentish town it will give kentish town a nicer look so people want to come that means more jobs more money therefore a nicer place

Nell Godwin i agree there should be more plants and nicer benches so people are drawn to it and more people volunteer for jobs and people can enjoy there

Anneke Elwes This would be excellent

wait for their train

Maria Iturri there are so many places that would benefit from this sort of planting in KT, particularly along some corners in Islip St/Caversham/Garisford roads

Liz S

how about highgate road south of the railway bridge by GP practice

Gregory Munson Lovely idea and to be encouraged to make Kentish Town more attractive to those who use the station but a guerrilla gardener or sponsor must do it. The country is broke and I don't want my taxes spent on it thank you.

Harriet Atkinson Agree - think this would be excellent (perhaps sharing skills or knowledge, etc, with other Capital Growth spaces around Kentish Town).

Olivia B

a year ago commented on a slide This is an excellent idea and something which should be able to be

APPENDIX 14

Can you think of other areas that

accomplished at relatively low cost (and could even be sponsored by local businesses

robert goldsmith

a year ago commented on a slide Are there tube trains above ground? Everywhere possible should be planted

Slide 8: Green Gateways on Kentish Town road junctions

We have a proposal to enhance the junctions at Islip Street, Caversham Road, Gaisford Street and Patshull Road with additional trees, planting, seating and bicycle parking to provide breathing spaces for people shopping and working on Kentish Town Road. Space could be increased by closing one or two parking bays at each road end and providing business parking further along the roads.

How would you use these green gateways? Is it worth closing one or two parking bays to create these new garden areas close to Kentish Town Road?

Can you think of other areas that could benefit from a similar scheme?

8 comments

Anneke Elwes

a year ago commented on a slide Yes I like this idea - more flowers, benches and greenery on Kentish Town road would enhance the street.

Maria Iturri Kentish town needs more green, communal fruit trees, with raised beds and... less cars

Nell Godwin i agree lol

Gregory Munson a year ago commented on a slide I think this will clutter junctions and encourage dog fouling, drunks and litter so should be resisted.

Harriet Atkinson Yes - like this idea a lot and more bike parking would be useful.

123

Olivia B

Agree this would be excellent. It would make the immediate area so much more attractive that it could offer a positive way for local businesses to invest in the neighbourhood or could be maintained by local residents or schools.

robert goldsmith

earth takeaway's are very yummy so nice to be able to eat them somewhere

helen chapman

yes more green spaces off the high street would be great and hopefully deter the fly tipping that we have to struggle with living off patshul road

Slide 9: Lupton Street: Creating a community space

We are considering how the space by the school on Lupton Street might be enhanced by removing the bollards and adding green elements.

What suggestions do you have for enhancing the road?

Are there other roads/spaces in Kentish Town that could also benefit from a similar scheme?

4 comments

rahi quayeem (Eleanor Palmer primary) kids play in the home zone like football

sam turpin (Eleanor Palmer primary) its good out there more trees an plants should be added but not directly outside of the school because kids like to play football and different games out there

Lucy Foster (Eleanor Palmer primary) The homezone is great, but no one comes to do the weeds

Paul Knight

Around Acland Burghley is in desperate need of this sort of enhancement....some bright spark there has just decided on easyJet orange as the new colour for their wall. A low quality airline colour is an odd choice considering the school is looking to improve among other things it's image.

Slide 10: Kelly Street

Would you use this seating area? Where Kelly Street meets Prince of Wales Road there is an existing public seat in an unusual circular form, with one mature and one new tree. We propose to enhance this space with raised beds and further seating and potentially closing some of the parking spaces to develop the area.

Would you support reducing the parking spaces to increase the size of the area?

5 comments

Daniel Gould

You could improve the area with more seating and raised beds without reducing the parking available. I don't think the latter is necessary at all.

Liz S

how about a small cafe? this would encourage people to use the space and prevent vandalism. landscaped public seating area

robert goldsmith

A very sunny spot. why not enlarge it as much as possible and remove all the parking at the end of kelly street. maybe some gym equipment courtesy of BETTER

Liz S good idea

Gregory Munson

This should be used for much needed housing. It attracts derelicts and litter and is frequently vandalised. Larger and more enjoyable open spaces are nearby eg. Castlehaven.

Slide 11: Falkland Place

We are suggesting that it might be possible to improve the appearance of the railings around the Falkland Place play space to make it more attractive and inviting. What are your views on the current appearance of the play

space, and how would you suggest it could be improved?

9 comments

Anneke Elwes Traditional low black railings like the other side would be a definite improvement

Nell Godwin

there needs to be some kind of sign or notice to not drop litter and the parks should be spruced up because the parks look very run down

Florence (Eleanor Palmer Primary Schoo)I

The council should make the park and street cleaner and more child friendly the big iron bars aren't very attractive which means some children may not want to go there. here should be more bins for rubbish due to the fact that there is lots of rubbish is on the floor.

Lucy Foster (Eleanor Palmer Primary Schoo)I RUBBISH ON THE FLOOR

Mary Dickins Need to make this area feel safer

Gregory Munson

The railings are there and perform a function. Money should be better spent on more important things. Repaint them fine but the country is broke... Get it?

Harriet Atkinson

No need for such big railings - would be good if they matched other side, which are high enough to keep small children inside.

Olivia B

For very local residents (Leverton St., Leverton Place, Falkland Place) the higher railings are essential because they make it harder for late night drinkers to climb over and use the playground. However, planters on the playground side of the railings, planted with creepers to hide the worst of the railings, and painting the

railings green/black would improve the appearance. If funds available, an update of both playgrounds with more wooden play furniture / planted spaces / green bouncy tarmac instead of concrete would improve the look of the whole area.

robert goldsmith

Paint them black and dig a planter bed for creepers.

Slide 12: Ingestre Road and Churchill Road bridge

Have you any ideas of how this footbridge could be made more accessible and safer to use?

5 comments

Liz S

ramp for bike and wheelchairs (not sure how this would work with existing bridge though)

Nell Godwin

i agree on many bridges or stairways there are easily accesible ways to get a wheelchair or bike safely and easily across the bridge

sam turpin (Eleanor Palmer Primary School)

this NEEEDS to be changed it is a week bridge covered in graffiti imagine if this were to collapse when a train was going by that would not end well!

Lucy Foster(Eleanor Palmer Primary School) Covered with graffiti NOT GOOD!!!!!!!!!!!!

John Hauxwell This bridge is a disgrace. What can be done with it?

Slide 13: Decking over the railway lines

Decking over the railway lines from Gospel Oak over the Industrial Estate to Highgate Road and from Kentish Town Station to Camden Road housing and green route.

What do you think of the idea of

decking over these railway lines with housing and a green route above?

9 comments

Roly W Great idea

Graeme Durham I strongly object to this idea. There is a beautiful open view to Hampstead Heath which will be blocked by oversized modern development. The scale of this development is massive. This will spoil the character of Kentish Town. This scheme was put forward by the KNF committee who invited a property developer's engineer to sell this idea, and is not as result of public consultation.

Maria Iturri

Please, please. The space is screaming for it. It is such an obvious use of the space, it would link KT with the heath, it would create cycling alternative routes to Hampstead and NW, It would reduce congestion and KT would be so much more pleasant to live in.

Mary Dickins Seems an innovative ides

John Hav Love this idea

Gregory Munson Airspace over railway lines should be shared with other uses. The country needs housing. Railtrack should sell the air space on the open market to developers to deck over and use to suit local needs.

robert goldsmith Yes - spend the money on this and not some repaying of the Leighton Road / Kentish Town Road intersection. Dog litter baskets and bags please.Would be fab if the bike route extended to the top of Camley Street to extend that fabulous quiet route and/or this new cycle way should have an exit to the east of Camden Road

APPENDIX 14

Charlie Beckett great idea - especially if it creates a cycleway

Anneke Elwes Love it! Like the New York High Line? Could there be a cycle path to the Heath?

2. DESIGN PRINCIPLES FOR **KENTISH TOWN**

Slide 1: Favourite building? Do you have a favourite building outside the Conservation Areas (purple areas on the map) that you'd like to see protected? Please mark it on the map and leave a comment about why it interests you.

2 comments

Aleyna Yildiz (Eleanor Palmer Primary) I really like the way Kentish town is set up, it has changed now, and it has a bakery, butchers and other townly, welcoming shops. This has proved that some changes are actually really good.

Iola kenworthy (Eleanor Palmer Primary) i also agree with you aleyna. there are great bakerys and shops as sainsburys, waitrose, morrisons.

Slide 2: Small and infill sites

These sites are big enough for a house or more than one house - do you know anywhere similar? Please click on the picture to mark it on the map and comment.

No comments.

Slide 3: Shop windows in Kentish Town

Where do you think there are 'ugly' shopfronts, ones that you feel could be more attractive or shops obscured by advertisements so you can't see inside.

Please click on the picture to mark them on the map and leave a comment on how you think these could be improved?

6 comments

clio whittaker

Tesco's frontage is a depressing and ugly prospect

Leo (Eleanor Palmer Primary) Blustons has had the same dress for about 3 years.

Lucy Foster (Eleanor Palmer Primary) The pound stretcher needs to have a better design and colour. :)

Izzy (Eleanor Palmer Primary) The pound stretcher needs a better design and colour. :)

Lucy Foster (Eleanor Palmer Primary) some shops are guite tacky! to improve this redesign them with a more modern look and kind of make them inviting because at the moment some shops are uninviting and just look TACKY!!!!!!!

Liz S

Need to work with the shopkeeper to help them design shop fronts that look good and are suitable for the business. ideally use more natural materials and less plastic. More interesting fonts. i think the problem is that people are "visually illiterate" and don't have an understanding of how to make the shop look good, which is why they need help and some ideas. Need a system for working with them which avoids forcing designs on them / being patronising and encourages them to be more imaginative. some iust don't care of course! compare shops in Leyton which were redone fro the olympics. this has had a lasting positive effect

Slide 4: Modern building design

Which of these modern buildings do you prefer?

KTNF would like to encourage modern design where appropriate and in particular where immediate neighbours support it. KTNF supports high quality modern design. Modern design will therefore be welcome where the height and massing of the new development or extension is in keeping with the surrounding area

and the design is of the highest architectural quality.

5 comments

Mary Dickins I feel that the Talacre building is an example of the kind of unaffordable and intrusive development that should be discouraged

Mary Dickins I prefer this type of design as it blends with existing buildings

Liz S

all look good, though talacre trying to squeeze too much in to the space. I like natural materials, exiting new designs, not too dense, good quality building materials and attention to detail

Anneke Elwes Islip St School and James Wigg practice

Angela Koch we like a lot.

Slide 5: Buildings unsympathetic to zoom in and out. the area's character

What do you think of buildings that are unsympathetic to the character of the area they are in?

Can you think of any other examples? How do you think they could be improved?

2 comments

Mina Pandi

There should be guidance for signage production before installed on store fascias. Regarding buildings that are "unsympathetic" usually a paint job is the most cost effective.

Joe (Eleanor Palmer Primary) It is too scruffy and the cashino sould be swaped out for something else

Slide 6: Retaining offices

Do you want offices of a mix of sizes to be retained, and not all converted to housing in Kentish Town?

At present government proposal

means that lots of offices are being converted into houses, and not being replaced, for example, Linton House on Highgate Road recently lost several offices to residential. We think that Kentish Town needs a mix of offices of different sizesproviding employment for both local people and those from further afield.

2 comments

Daniel Gould

Linton House hasn't yet lost any offices to residential though another application is in the works.

Liz S

keep the offices. no more housing. maybe some more workshop spaces and services (eg the dance school and nursery). more cafes, maybe some independent retail

Slide 7: Map of Kentish Town

Click on a location on the map to add a comment or leave a suggestion. Use the magnifying glass icon to

2 comments

Angela Koch

Here is space for large property possibly even with space for local employment opportunities. (Southern corner of Bartholomew Road.)

Angela Koch Here is space for a home. (Eastern end of Lawford Road.)

3: PRIORITIES FOR HOUSING

There is a limited amount of land available in Kentish town. If any does come available, which type of housing do you think should be prioritised? a) affordable housing b) elders accommodation c) key workers (teachers, nurses etc) d) student accommodation e) rented accommodation

11 comments

JunFam Chong (Eleanor Palmer) I think that some of the housings should be more affordable and I also think that they should make more simple buildings.

Iola kenworthy (Eleanor Palmer Primary School)

i think that people should create more priorities if they need it. like if there was a building breaking down i would say they would need something. :)

Nina (Eleanor Palmer Primary School) Personally I think that it could be a good idea to extend this building, making more affordable homes. But it does depend on the costs and whether these houses can actually be bought by regular citizens who can't buy 1,000,000 pound houses.

izzy (Eleanor Palmer Primary School) true though they would have to keep it cheap

Laura Suarez Garcia Affordable and sustainable housing for both buying/renting

Mary Dickins

Housing should be truly affordable for those currently being squeezed out of the area. The word 'affordable' is often used to describe prices and rents that are out of reach for many people

Daniel Gould

Is private housing not even an option in your list? Says it all really.

John Hay Affordable housing feels crucial given current prices

Liz S

1.good quality elders housing given the changing demographic in UK 2. affordable family housing 3. key worker housing including for families

Anneke Elwes affordable & key workers

Public Visitor

Affordable, elders and key workers in that order. I very much hope that Kentish Town can remain a mixed community and fear that the rising house prices means its character changing so that only the very rich can afford to live here.

4: IDEAS FOR HOW TO IMPROVE FACILITIES IN KENTISH TOWN

Slide 1: Out of hours use of school facilities

Would you use school facilities out of hours if they were available to you (e.g. meeting spaces, sports facilities, playground)?

3 comments

lola kenworthy (Eleanor Palmer) yes. after school there is a play centre and i go there and it is really enjoyable as we play in the play ground but not in the classes.

Liz S evening classes for art, ceramics etc kayak rolling in school swimming pool

(as in highbury)

Maria Iturri I agree, evening classes, weekend markets?

Slide 2: Public Toilets

Do you think there should be accessible public toilets? Where do you think they should go? Click on the picture to mark on a map where you think these could go?

7 comments

JunFam Chong (Eleanor Palmer) I think that there should be toilets in the tube/railway.

Mary Dickins Currently no facility in KT Should be one somewhere or local business access scheme should be resurrected

Daniel Gould Weren't they all shut down because they are too expensive to maintain?

APPENDIX 14

There used to be a scheme whereby local cafés allowed passers by to use their facilities. Seemed like a good solution.

Hilary Barnes

Great addition to KT and I don't mind where they go as long as they are central, accessible and don't have those horrible automatic doors that close you in.

Liz S how about in the tube or rail station?

Liz S

maybe for people leaving the forum / pubs, so near there. how about in front of the church next to the forum as this space underused. could agree with the church. need to be open 24 hours

Public Visitor

Yes - public toilets needed near Kentish Town tube station: at corner of Highgate Road/Fortess Road OR corner of Regis Road/Kentish Town Road opposite the tube station.

Slide 3: Bicycle scheme

If the bicycle scheme were to be extended were would be a good place to put them? Please click on the picture to mark on the map places you think these should go.

11 comments after Slide 4.

Slide 4: Map of Kentish Town Click on the map to make a comment or add a suggestion

11 comments

Lucy Foster (Eleanor Palmer Primary) I think that the bike that people use for this location are NOT useful because people can just buy bikes from the bike shop in kentish town

izzy E.P (Eleanor Palmer Primary if they had to go somewhere here but to be honest there not used alot

Lucy Foster (Eleanor Palmer Primary) maybe



Maria Iturri Near the station **KTNF** Comms Kentish Town West station would be a good place to have bicycles quick and small can go to convenience stores.

Daniel Gould Yes

KTNF Comms

Could we have bicycles outside the sports centre on Grafton Road just off Prince of Wales road?

Daniel Gould

Yes, thought when they were doing up the sports centre this would be a great place for them.

Anneke Elwes Agree with suggestions below also maybe on Kentish Town road in one of the parking/loading bays?

KTNF Comms

Could we put bicycles outside the old pizza express? - 187 kentish town rd, corner of Kentish town rd and prince of wales road

KTNF Comms

Frideswide Place would be a good place for the bicycles? It is just behind Kentish Town station which would be handy.

5: NEIGHBOURHOOD NODES

Slide 1: Corner shops & convenience stores

What's your favourite local corner shop or convenience store? Why? Click on the picture to mark it on the map, and let us know it's name and address? Do you think these shops should be protected and, if so, why?

What outdoor spaces do you (or your neighbours) use as impromptu meeting spaces? Why are these places important? What could make them better?

Click on the picture to mark on the map the places where you regularly bump into neighbours and stop for a chat (or have noticed that others do)?

1 comment lola kenworthy (Eleanor Palmer) i like costcutters but only to buy small stuff. people who need something

Slide 2: What's your favourite local

corner shop or convenience store? What outdoor spaces do you (or your neighbours) use as impromptu meeting spaces? Why are these places important?

Click on the location on the map to add one. Let us know it's name and address and why it is of value to you.

4 comments

clio whittaker St Benet's Garden is a small but much-used beautiful green space that is greatly appreciated by local people of all ages. The care of the garden is shared between Camden Council and the Friends group

John Langan

Kentish Town City Farm. A fantastic community project for everyone, no matter their age or ability.. It's free and open every day

james beggs

This small area is a pedestrian cross road of high urban and social value with even greater potential. Neglect followed by vandalism has left this small area precariously at the top of a slippery slope, and requires a comprehensive plan to halt the decay and to develop the areas' full potential as a fantastic breathing space.

james beggs

Little Green street and the continuing space at the east of college lane is a natural pedestrian meeting place. Recently, the single bench seat was vandalised by material from the near by dilapidated tree enclosure, and removed. LBC have long neglected to maintain this small area of high urban and social potential.

Slide 3: Falkland Store 57 Falkland Road

No comments

Slide 4: The Village Store 62 Lawford Rd

No comments

Slide 5: Savers Mini Market Corner of Bartholomew Rd and Islip St

No comments

Slide 6: Leverton Stores 50 Leverton St

1 comment

clio whittaker Mehmet's shop is a great local asset

Slide 7: Leighton Food Centre 91 Leighton Rd

1 comment

Mary Dickins All of these local businesses should be supported

Comment added at the end of all

the 5 rooms: lola kenworthy says: i personally think that number 3 and 5 really work well as people need priorities if there house is run down.



APPENDIX 15 Statutory Consultation comments on the Draft Kentish Town Neighbourhood Plan

LIST OF STATUTORY BODIES AND LOCAL ORGANISATIONS NOTIFIED ABOUT THE DRAFT NEIGHBOURHOOD PLAN

ADDRESSES FROM CAMDEN Philip.Wells@london.gov.uk Barry Smith (bsmith@westminster.gov.uk) Lisa O'Donnell (lodonel1@westminster.gov.uk erik.nilsen@haringey.gov.uk NECSU.enquiries@nhs.net Jennifer.Peters@london.gov.uk AndrewDorrian@tfl.gov.uk Richardcarr@tfl.gov.uk brian.odonnell@camden.gov.uk forward.planning@barnet.gov.uk ldf@brent.gov.uk nick.lynch@barnet.gov.uk neighbourhoodplanning@westminster .gov.uk tkimber@westminster.gov.uk, bsmith@westmister.gov.uk, lodonel1@westminster.gov.uk plans@cityoflondon.gov.uk ldf@islington.gov.uk sakiba.gurda@islington.gov.uk planningconsultation@coal.gov.uk mail@homesandcommunities.co.uk

consultations@naturalengland.org.uk northlondonplanning@environmentagency.gov.uk londonplanningpolicy@english-

heritage.org.uk townplanningse@networkrail.co.uk ha_info@highways.gsi.gov.uk admin@ispa.org.uk gary.wingrove@bt.com info@ukmoa.org barry.kelly@islington.gov.uk NECSU.enquiries@nhs.net William.roberts@camdenccg.nhs.uk damien.holdstock@entecuk.co.uk customerservice@britishgas.co.uk townplanningpolicy@thameswater.co.uk

KTNF CONTACTS CHURCHES Our Lady Help of Christians:

TENANTS' ASSOCIATIONS John Webb (Kennistoun & Willingham Close TRA): JohnLondon@hotmail.co.uk Greenwood Tenants Association: jstephhall60@yahoo.co.uk Ingestre Road Tenants Association: ingestreta@hotmail.com Peckwater Estate Tenants Association: manly.hastings@hotmail.co.uk ORGANISATIONS Somali Youth Development Resource Centre: Ibrahim.isse@sydrc.org Citizens Advice Bureau: judy.whalley@camdencabservice.org.uk Camden Carers Service: info@camdencs.org.uk Camden Community Law Centre: admin@cclc.org.uk Caversham Elder People's Organisation: cepo.info@gmail.com Elfrida Rathbone Camden Family and Advocacy Services: lyn@elfridacamden.org.uk Camden Society: admin@thecamdensociety.co.uk Transition Kentish Town: info@transitionkentishtown.org.uk Voluntary Action Camden: vac@vac.org.uk Crossroads Women: contact@crossroadswomen.net CAB: www.camdencabservice.org.uk Homestart: info@homestartcamden.org Volunteer Centre: info@volunteercentrecamden.org.uk Voluntary Action Camden: vac@vac.org.uk Kentish Town Cluster: hello@kentishcluster.com Campaign for Real Ale North London: john.cryne2@googlemail.com African Families Association: africansfamilies@yahoo.co.uk British Somali Community: khadija@britishsomali.org Camden Cypriot Womens Centre:

kentishtown@rcdow.org.uk St Luke's: Jon March jon@slkt.org.uk St Benet & All Saints: peterbanthony@hotmail.com Kentish Town Congregational Church: ktcong@easynet.co.uk Hope Chapel – Church of Christ: info@churchofchrist.org.uk Luther Tyndale: church@luthertyndale.org.uk Christ Apostolic Church: cacuk@btopenworld.com St Andrew's Greek Orthodox Cathedral: apostolosandreas@live.co.uk **RESIDENTS' GROUPS** Bartholomew Road Residents Association, Isky Gordon: i.gordon@ucl.ac.uk Inkerman Area Residents Association: inkermanara@hotmail.com Kelly Street Residents Association:Rosemary Lewin lewinr@gmail.com Dartmouth Park Neighbourhood Forum, Kay Hughes: kay.lavington@gmail.com North Camden Town Neighbourhood Forum, Kate McLaren: kate@kmclarendesign.com **Evangelist Road Residents** Association, Belinda Wakefield; belindawakefield@hotmail.com Torriano Cottages Association, Patsy Ainger: patsy.newey@googlemail.com Leighton Road Neighbourhood Association, Joy Townsend: joy.townsend@lshtm.ac.uk Bartholomew Estate and Kentish Town Conservation Area Advisory Committee, Celia Goreham: Celia@nice06.fsnet.co.uk College Lane and Little Green Street Residents Association: a.marsh@psi.org.uk Hadley Street Residents Association, Judy Love: hadleystreetadmin@me.com

Koula@ccwo.org.uk Clean Break: general@cleanbreak.org.uk

HEALTH CENTRES

Kentish Town Health Centre: jameswiggpractice@nhs.net Peckwater Health Centre: pss@camdenpct.nhs.uk Caversham.practice@nhs.net

COMMUNITY CENTRES Somali Youth Centre: Ibrahim.isse@sydrc.org Kentish Town Community Centre: bookings@ktcc.org.uk Ingestre Community Centre, Jessie Ellis: ingestrecc@yahoo.com

BUSINESS

Car Wash Hexagon Modern Stephen Potter, Paul Michaels: stephen@hexagon.uk.net Murphy Group: paulbrosnahan@murphygroup.co.uk Regis Road: peterregis@asphaltic.com Shane McCarthy <shane@asphaltic.com>

POLICE www.met.police.uk/camden Camden Police Safer Neighbourhoods Team Kentish Town Ward: KentishTown.SNT@met.police.uk Community Wardens: communitysafety@camden.gov.uk

COUNCILLORS

Cllr Richard Cotton: richard.cotton@camden.gov.uk Cllr Patricia Callaghan: patricia.callaghan@camden.gov.uk Cllr. Lazzaro Pietragnoli: Lazzaro.Pietragnoli@camden.gov.uk Cllr Jenny Headlam-Wells: jenny.headlam-wells@camden.gov.uk Cllr Meric Apak: meric.apak@camden.gov.uk Cllr Georgia Gould: georgia.gould@camden.gov.uk Cllr Angela Mason: angela.mason@camden.gov.uk Cllr Danny Beales: danny.beales@camden.gov.uk Cllr Phil Jones: phil.jones@camden.gov.uk

SCHOOLS

Torriano Infants School: admin@torrianoinf.camden.sch.uk Kentish Town Church of England Primary School: admin@kentishtown.camden.sch.uk Acland Burghley School: genadmin@aclandburghley.camden. sch.uk Eleanor Palmer Primary School, Sarah Ewins: admin@eleanorpalmer.camden. sch.uk St Patricks Catholic Primary School: admin@stpatricks.camden.sch.uk Torriano Junior School: admin@torrianojun.camden. sch.uk Camden School for Girls:

csg@camdengirls.camden.sch.uk Collège Français Bilingue de Londres: info@cfbl.org.uk

DRAFT ANALYSIS OF STATUTORY CONSULTATION

EXPLANATORY NOTES

The following lable seeks to summarise the main points raised in the 96 representations that have been made on the KTNP. If is necessarily synoptic and reference should be made to and checked with the original submissions for clarification of the notes included in the table. It does not seek to include every point that has been raised. Some points raised by those who responded are more complex or extensive than has been possible to express in a summary.

There have also been substantial submissions from statutory bodies which have been the subject of separate discussion and are marked in **purple** and are not summarised here

The four columns seek to split the representations that have been made into categories

- (i) Those which are supportive are marked green where there is no specific point
- (ii) Those which are seen as supportive or not in conflict with the KTNP and where clarification or additions to the plan would be consistent
- (iii) Those which raise an issue which directly or indirectly may lead to an objection to the plan and in some cases marked red to highlight them
- (iv) Those which raise issues which are not planning matters or represent aspirations not appropriate to the policies in the plan but may be treated as recommendations (or pursued separately by the KTNPF)

Those submissions which are not commenting on the plan or are merely procedural are shown in grey

	SUPPORT	MODIFY) CLARIFY
1	Station access Views	
2 3	1.3	
3		
4		1
5		Adverts.
6	-	and the second se
7		Parking Bus Lanes
8		
9		And and a second se
10	1	York Mews
11		Contraction of the second
12		Fortess Road
13		Regis Road Timescale
14		
15		
16		Safety
17		A sea and a sea and
18		KT Square Access No of betting shops
19		Access Cariton School
20	1	
21	Core retail KT Square Retting of Railway Duat Use of Schools	Police Station site Prince of Wales Ragian Si open space Public Toilers
22	- Anna	Public Realm Regis Rd / KT Junction
23	KI Square	Circulation
24	Vision	KT Square circulation Strengthen Greening
25		
26		
27		
28		Define Green Route Change from A1 shops Non listed properties
29		
30	Vision	Pedestrian movement
31		- accounter a
32		

DBJECTION / CONCERN	ASPIRATIONS / NON- PLANNING
	Shop type Cinema
	Gindina
	100000
Parking Restrictions	No of Pubs
School policy	
Series policy	
	-
oss of Pubs	
	Sirens
	T
	Rat runs
Car Wash retain	No of restaurants
the stream terry	
	Singing Teacher
Cycle danger	origing reserve
Averall 1	+ I
- aux unitrientiss	
POINT A	

33	Everything			
34	KT Square	Traffic (& speeds) Open space (Leighton Grove) Street Irees		
35		KT Square enlarge Parking (?)	Survey of small sites	
36				
37	Artic St Link Cycle provision Green space	City Farm		Small outflts Litter bins
38	Listed Building			
39				
40		100 B 2 C 2 C		
41		Walking route	Number	Pulliday strends
42 43		Mannan	Physing Passy	Building cleaning
	Links are all	More trees	-	Building cleaning
44	Help small business Listing of pubs Protect views Aretic St Stap free access to Station			
45	Station			
45	Help small			
10	business Listing of pubs Protect views Arctic St Step-free access to Station			
47		More listed premises Other map changes (?) CA & L Building		
48		Signage Redevelopment of KT Road & Elsfield Bicycle Scheme Discourage Takeaways New Road Proposal		Walking the Fleet
49		New business accommodation	Finger Flored Siles	
50	Station access Arctic Street / Spring Place	Falkland Place	Need to prioritise Cycleway pie in sky Traffic Circulation Car wash retain	
51	Viewing Corridor	Better enforcement		Estate agents boards Christmas lighting
52		Sec. 20	Keep car wash	and the state of the state
53		Tree safeguarding		

54		inc private gardens Affordable housing / self build Comm Land Trust Replacement site for CAB/CLC
65	Business use, retail, restaurant or other on North or South Wolsey Mews, or residences	Adjust contra flow Wolsey Mews safety Pedestrianisation, or openings, Tree planting
56	ENGLISH HERITAGE	Add to Policy local character should also be reflected and enhanced in the choice of materials for public realm works. Statement on blocks Prepare Design Guidance
57		1.0.000
58	1000	Add Leighton Arms to the list of protected Pubs
58	THAMES WATER	ADD NEW POLICY
60		Clarify policy SW2/SW3 Support for extensions Pre-app requirements Add open space off Leighton Road Add Bartholomew Road to small sites policy
61	CIL	Supplement Basement policy
62	Opening from Regis Rd lo Arolio Street	
63	6	Access to Tufnell St and Hampstead Heath
64		
65		Lift in Station needed
66		Lift in Station needed

Discrimination against cheap shops	
	Anti-social behaviour Encourage start up businesses
Policy D4 make an action point	Include the proposed non-designated heritage assets to the local list and to analyse those elements that positively contribute to local character.
	Plans for 257A KT Road
Disagree with view about role of pubs etc in Policy CC4	Apply design review Particularly for: POLICY D2 /SSP2/ SSP3/ SSP4/ SSP8
	Pitch Hire costs
about role of pubs	review Particularly for: POLICY D2 /SSP2/ SSP3/ SSP4/ SSP8

67		More rented houses		Lighting Raglan -
1.1				Inkerman Road Passage
68		Better station access (buggies)		
69		In the second se		Move Bus Stop at Car Wash
70		Lift in Station needed		
71				Pavement design(?)
72		Lift in Station needed		
73		Lift in Station needed		A service of the
74				After School Centre
75		Lift in Station needed Link between Kelly St & P of Wales Improvements to Falkland Place		
76		Better Station access Youth centre		
77A	1	1230 23000		Gospel Oak Liaison
778		Relationship to Gospei Oax Regeneration Area (GORA) & KTNP Industrial sites Inc. Vacila Site Site for New Mosque	(It is not clear whether they are against the level for intensification that the KTNP seeks)	
78	KT Square Theatre proposal			Protect number of small shops Shop Design advice
79		OLA	RESPONSE	andp besign advice
80	KT Square	Decking implications for alfordable housing Regis Road Site design	Highgato Road not given sufficient attention	Strengthen policy for supporting small shops
81		Increase number of council houses Protect public spaces	Create public spaces from former industrial land	Traffic free Sundays
82		Open space proposal College Lane / Gospel Oak Barking		
83		Clarify approach to Monitoring & Review Add sustainability goal Consultation with Community on proposals	Create woodland as part of Regis Rd / Murphy site policy Add new Cycle route proposals	Sustainable Building standards Collaboration with adjoining NPF

84	Open space projects	Clarify Policy SWI Add Tapping the Admiral pub Support for KT Cluster of IT firms		Shop front design Street cleaning etc.
85				Concern for Impact of change on Fortess Road
86		Safeguard business space (relationship to Gospel Oak)		
87			Kelly Street Open Space	Need to coordinate with Kelly Street initiative
88		Need to clarify the proposals for the KT Square et al (to make sure that they are deliverable)		
89		1000 0001 000 0010	line on the	NOT READABLE
30			RAL ENGLAND	
91			DROUGH COUNCIL	
32			ACT ASSESSMENT	
95			NE LEASE	20005-00
94		Priority to Green and Open Space policy Wolsey Mews traffic management & calming' Concern for loss of law centre & CAB Specify Disabled access	Sanoonen polaren y ko-	Clarify Role of NP Clarify funding of additional school facilitie:
95	Overall and especially to green network proposals in the NP			Offer of help in designing projects
96	25252	535	222	(not sure what is being asked for).

STATUTORY CONSULTATION COMMENTS	
STAT	

KENTISH TOWN NEIGHBOURHOOD PLAN - CONSULTATION COMMENTS 16 MARCH - 19 MARCH 2015

136

KENTISH TOWN NEIGHBOURHOOD PLAN - PRE-CONSULTATION COMMENTS 16 MARCH - 19 MARCH 2015

Email or Box Name and Address

Date

Comment and Number

Reason for Non-Action

Relevant Policies, Action Taken

NN	NIA	NIA
Thanked and added to KTNF membership 17/03/15	Thanked and added to KTNF membership 17/03/15	Thanked and added to KTNF membership 17/03/15
Nick Wharton	Tom Berliner	James Davies
Email	Email	Email
16/03/15	16/03/15	16/03/15
 Please can you add me to the membership of KTNF? Thank you! 	3. Please add me to the KTNF community!	4. Please can you add me to the membership of KTNF?

APPENDIX 15

David Turner Estate Agent boards Thank you email sent 17/03/15 Thank you email sent 17/03/15 to KTNF, but it is the sort of matter that Kentish Town Road Action (KTHA) can take up, and will do.	Sarah Ncholl Thanked and added to KTNF N/A membership 17/03/15
Email	Email
16,03/15	16/03/15
5. Estate agent boards and signage: I have had a quick scan through the plan - I didn't notice anything about signage. If you look up or down the High Street the view and the appearance of all the buildings is ruined by old estate agent boards and the signage of shops. Could you include the aspiration that estate agents boards are voluntarily withdrawn and removed (it is in the estate agents interest to improve the look of the area after all? Also that shop signage should be uniform and standardised as per Regent Street, Gloucester Road.	6. I'd like to join the KT Neighbourhood Forum

APPENDIX 15

137

16/03/15 Email Gary Bennett		Date	Email or Box	Name and Address	Relevant Policies, Action Taken	Reason for Non-Action
Are these two issues (traffic and parking) addressed in the plan? If not, then this presents a great opportunity to get these issues on the table and hopefulty legislate for an improvement that will benefit the community.	이 같다. 이 같은 것이 이 가지 않는 것이 같이 있다. 것이 있는 것이 없는 것이 있는 것이 없는 것이 없는 것이 있는 것이 없는 것이 없이 않이 없 않이	6.03/15	Email	Gary Bennett	Traffic and parking Thanked for email 17/03/15	Traffic and parking are not relevant to the main purpose of the Plan which is development. Public transport links in Kentish Town are extremely good - trains, the underground and buses.

	ŀ
10	ł
-	ł
9 MARCH 201	l
ę,	ľ
т	l
C	
ñ.	
₹.	ł
3	i
~	l
S	ł
-	l
	L
T	ŀ
0	ŀ
ž	l
*	i
\geq	L
2	ľ
9	ł
-	Ī
PRE-CONSULTATION COMMENTS 16 MARCH	l
F	ſ
z	l
ш	l
5	ſ
₹.	ŀ
S.	ł
×	l
0	t
z	ŀ
ō	Ŀ
ž	ŀ
5	ľ
2	l
5	ł
1	l
S	1
z	ŀ
ō	ŀ
õ	ŀ
Τ.	ľ
ш.	ŀ
Ω.	ŀ
α.	ŀ
1	l
7	ŀ
2	Ŀ
1	ſ
ā	l
30URHOOD PLAN	
5	ŀ
S.	F
00H	l
T	ŀ
ц,	l
2	l
0	l
8	l
т	l
(5	l
×	ł
щ.	l
2	
z	I
2	Ł
5	
Ĕ	
5	ŀ
T	l
00	
F	ľ
z	ł
ш	
¥	ĺ
	í

Comment and Number	Date	Emeil or Box	Name and Address	Relevant Policies, Action Taken	Reason for Non-Action
8. Tom Allen at Transition Town Kentish Town has suggested I contact you. I'm moving into the Kentish Town area and my enthusiasm is for urban food- growing. I've been involved in some successful projects in Manchester. While I will probably get involved in existing projects in the area. I'm keen to initiate and grow new ones. So I'm starting by looking into a mapping exercise of the greens spaces and bils of unused land. Tom said KTNF may have some maps, but certainly will have the knowledge of what's where. Any advice would be great.	16/03/15	Email	Julia Whitehead	Referred to Alice Brown of Transition Kentish Town and a KTNF Advisor 17/03/15	Not a direct comment on the Plan
9. I just came back from work to find the flyer on our house on Castle Road. The plan looks good, it's great to see there has been a positive interest. I'm a landscape architect and urban designer, working for a small practice in the city, I've been meaning to drop KTNF a line for some time. As a KT resident, I would be interested in getting involved in some way and offer some spare time to the project if my expertise would be of assistance? My job consists of preparing local strategies and reports, with design of housing and public realm. Is there a regular evening meeting I could perhaps attend? Having lived in kentish town for nearly 7 years, I've often fett the change to the area is positive, but could be better guided by Camden and the city, so it's good to see KTNF come to huition.	16/03/15	Tin Hard	Marcus Shields	Emailed to ask if he'd like to join the committee 17/03/15 Accepted	NIA
10. I'd like a little more information to clarify accessing to the housing being mentioned on York Mews on the allotment area. This is actually classified as Regis Road as the mews itself is a small drive way accessing the backs of the shops of Kentish Town Rd and some of the flats above. Blocked by a brick wall from this land. Will this housing be accessed from the Mews, demolishing the brick wall? Or will this housing be accessed from Regis Rd?	16/03/15	Elait	London Bead Company	Thanks sent 17/03/15 Query forwarded to Paul Seviour re. Policy SSP4.	This matter discussed with Paul Seviour. We concluded that, when development happens on this site, the surrounding area will be reconfigured and planning applications will be applied for.

Δ	P	ク	F	n	X	1	5
•	11	L					\mathcal{I}

Comment and Number	Date	Email or Box	Name and Address	Relevant Policies, Action Taken	Reason for Non-Action
11. Can you pls send me a copy?	16/03/15	Email	Martin Plaut	Email sent explaining why not 17/03/15	Only a few copies printed – too expensive to print more. Plan can be seen on the website and hard copy in Library etc.
 Thank you for all of the great work you are doing for Kentish Town. I wanted to bring these buildings to your attention. 5 & 7 Fortess road. The buildings are dilapidated and look dangerous as their structural integrity has been compromised. Above all, they are an eye sore in the area and have been this way & unoccupied for a very long time. I can send pictures if that will be of any interest to you. 	16/03/15	Email	Baha The Bikehouse	SW2; Housing Thanked and photos requested 17/03/15 Dilapidated buildings: Will take it up with Kentish Town Road Action. Not relevant to the Plan.	
 As a new business in kentish town industrial estate on regis road I am concerned that I will be "redeveloped". Please could you tell me: what plans are in place for Regis Road? What is the time scale for any works? 	16/03/15	Email	Martin Ashton	SSP2-1a Thanked and asked for address 17/03/15	It's not for KTNF to get involved in planning matters relating to individual businesses.
14. I live on Holmes Road near St. Patricks school and I believe that we need more parking bays as the whole street is limited and on a Thursday we have to share parking bays with Camden while Vans for some reason. There are too many yellow lines and not enough bays to accommodate drivers. Also is there a reason refuse collector decide to collect rubbish at 8.30am in the morning at the same time as rush hour for people going to work and dropping children to school?! Wouldn 1 it be more convenient for them to collect earlier or later than that time. Especially as they insist on stopping in the middle of the road instead of parking to allow other drivers to pass.	16/03/15	Email	Naomi Davidson	Traffic; Waste; CC3 Thanked 17/03/15	Traffic, parking and refuse collection are not relevant to the main purpose of the Plan which is development,

H - 19 MARCH 2015	ł
-	
0	İ
2	l
-	ł
~	1
2	l
щ	İ
<	l
5	ļ
-	
9	
-	l
. I.	
т	l
\overline{O}	l
ž	I
-	ł
\geq	I
2	l
60	l
÷	Ì
10	I
~	l
5	Į
1	ļ
=	
VSULTATION COMMENTS 16 MARCH - 19	ļ
2	
õ	ļ
×	l
0	1
z	l
ō	l
¥.	
E	
~	l
5	1
=	İ
1	ł
PRE-CONSI	ļ
PRE-CON	l
0	
0	ļ
	ļ
	l
<u><u></u></u>	ļ
ш.	l
1	I
-	1
5	l
٩,	i
_	ł
-	
ō.	
D P	
Id OC	
Id doc	
IOOD PI	
HOOD PI	
RHOOD PI	Contraction (Contraction)
URHOOD PI	
OURHOOD PI	
30URHOOD PLAN	
HBOURHOOD PI	
REOURHOOD PI	
IGHBOURHOOD PI	
EIGHBOURHOOD PI	
NEIGHBOURHOOD PI	
I NEIGHBOURHOOD PI	
'N NEIGHBOURHOOD PI	
WN NEIGHBOURHOOD PI	
DWN NEIGHBOURHOOD PI	
TOWN NEIGHBOURHOOD PI	
TOWN NEIGHBOURHOOD PI	
H TOWN NEIGHBOURHOOD PI	
SH TOWN NEIGHBOURHOOD PI	
TISH TOWN NEIGHBOURHOOD PI	
VTISH TOWN NEIGHBOURHOOD PI	
ENTISH TOWN NEIGHBOURHOOD PI	
KENTISH TOWN NEIGHBOURHOOD PI	
KENTISH TOWN NEIGHBOURHOOD PI	

		APPENDIX 15
Heason tor Non-Action N/A	VN	MA
Helevant Policies, Action Taken	SSP2-1a; Community & Culture Project 2 Emailed and thanked 18/03/15 SSP2: Arctic Street has now been given more of a focus in the Plan. Community & Culture Project 2 – Table of State Schools has now been deleted.	Thanked and added to KTNF membership 18/03/15
Name and Address Hilda Mathews	Rosemary Nicholson	Richard Kirkland
Box in KT Library	Box in KT Library	Email
16- 18/03/15	16- 18/03/15	17/03/15
Lomment and number 15. Congratulations on a very well-presented and researched body of work. Much appreciated!	16. I'm afraid I have only had a quick scan at the draft document due to shortage of time. SSP2: Kentish Town Industrial Area b) The gate at Arctic Street is opened – this is very important and I think deserves more of a focus. It is important because if this was opened it could be used by a lot of families with children of Primary school age who live around Fortess Road/Llady Margaret Road Area but need to get their children to school at Carthon School. This is not the first choice of school for most of the families that live in this area – mainly because of the distance. Although the school may be close as the crow flies it is not easy to access as a pedestrian. Opening up this gate would provide a 'short cut' for these families via Holmes Road. These families via Holmes Road. This is untrue and would be unsult states in the Actand Burghley and Furthest Child Offered Place column that there is a 'Preference for Canden Residents'. This is untrue and would be untawful due to an admissions ruing made years ago.	17. I would like to join the forum please.

Ite Regarding the proposal for a Kentush Town (Mity supports in the meantume, since this policy (Mity supports in the meantume, since this policy (Mity supports in the meantume, since this policy the wastly improved by. Itemated 18.003/15 Mon 1.1. Molicy the mean subble out house the wastly improved by. Support to SSPET Town Square policy wastly improved by. Support to SSPET Town Square policy where Sappersions will be considered where Sappersions will be considered where Sappersions will be considered to wastly improved by. Monetle Research Support into action: Mon 1. Molicy the mean set at introval them as an at includ and proper policity areas (on the chains) who are a nuisence to the policy areas (on the chains) who are a nuisence to the policy areas (on the chains) who are a nuisence to the policy areas (on the chains) who are a nuisence to the policy areas (on the chains) who are a nuisence to the policy nuised areas (on the chains) who are a nuisence to the policy internation areas (on the chains attrine). Support to CS Sigp free policy nuised areas (on the chains attrine). Monetle Research areas (on the chains attrine). 2. Encouraging busing areas current and and areas (and the chains attrine). Support to CS Sign free policy areas (on the chains attrine). Support to CS Sign free policy nuised areas (on the chains attrine). Monetle Research areas (on the chains attrine). 2. Encouraging busing areas attrine incoment areas attrine incoment areas attrine incoment areas attrine incomentary attrine attrine. Support to CS Sign free policy areas (on the chains attrine). Monetle Research areas (on the chains attrine).	Comment and Number	Date	Emeil or Box	Name and Address	Relevant Policies, Action Taken	Reason for Non-Action
	g the proposal for a Kentish Town s an excellent idea which our household . In the meantime, since this project sars to complete, the canopy area could roved by:	17/03/15	Email	Michelle Rosswick	Thanked 18/03/15 Support for SSP1 Town Square policy noted. Suggestions will be considered when policy put into action.	NIA
port making access to Kentish Town free (we have a baby and I am unable to a and tube because of lack of step free e and my buggy). port reducing the number of betting shops atreet. Further work needs to be done to ar restaurants, coffee shops and retailers he nigh street. Retailors that are never usions) should be closed down and better oursged to enter the market. Also in should be given to zoning for a larger instead of the mark small grocery and off is that all self the same things.	removes an anomore and summer representation of the public, mercurs alcoholics who hang out in this chairs) who are a mulsance to the public, littler and set a terrible example for young hol should be banned and proper policing place to ensure this is adhered to. I would age removal of the chairs since no-one om the drunks makes use of them. Ing busking and/or other musical is or art installations age bins, cigarette butt disposal, age bins, cigarette butt disposal, acycling and regular cleaning				Support for GA Step free policy noted and for secondary shopping areas SW2; SW3.	
port reducing the number of betting shops atreet. Further work needs to be done to er restaurants, coffee shops and retailers the nigh street. Retailors that are never dustons) should be closed down and better ouraged to enter the market. Also in should be given to zoning for a larger i instead of the merry and off is that all sell the same things.	We also support making access to Kentish Town Station step free (we have a baby and I am unable to take the train and tube because of lack of step free access for me and my buggy).					
	We also support reducing the number of betting shops on the high street. Further work needs to be done to support better restaurants, coffee shops and retailers opening on the high street. Retailers that are never open (e.g. Blustons) should be closed down and better retailers encouraged to enter the market. Also consideration should be given to zoning for a larger supermarket instead of the mery small grobery and off licence stores that all sell the same things.					

	ŀ
10	Į
19 MARCH 2015	I
-	
0	ł
N	l
т.	L
1	ľ
9	L
CC 1	ł
-	ł
-	L
5	1
-	t
5	ł
~	L
7	ŀ
	l
	ŀ
т	l
-	l
0	L
ΩC.	L
-	t
-	Ľ
5	L
-	L
0	L
=	ł
-	l
n	ſ
"	Į.
	ſ
z	í
III	ſ
=	f
≥	í
=	ŀ
2	L
\overline{a}	i
0	l
0	l
~	L
~	Ł
-	L
0	ŀ
-	l
-	L
•	ŀ
2	ŀ
	Ł
ц.	ł
Ξ	İ
Ľ,	
Ins.	
NSULTATION COMMENTS 16 MARCH	
UNSUL:	
ONSUL.	
CONSUL:	
-CONSUL-	
E-CONSUL	
RE-CONSUL	
RE-CONSUL	
PRE-CONSUL	
PRE-CO	
PRE-CO	
- PRE-CO	
- PRE-CO	
- PRE-CO	
- PRE-CO	
- PRE-CO	
- PRE-CO	
- PRE-CO	
- PRE-CO	
- PRE-CO	
- PRE-CO	
- PRE-CO	l
- PRE-CO	l
HOOD PLAN - PRE-COI	l
HOOD PLAN - PRE-COI	ŀ
HOOD PLAN - PRE-COI	l
HOOD PLAN - PRE-COI	
HOOD PLAN - PRE-COI	
HOOD PLAN - PRE-COI	
- PRE-CO	
HOOD PLAN - PRE-COI	and the second se
HOOD PLAN - PRE-COI	and the second se
HOOD PLAN - PRE-COI	
HOOD PLAN - PRE-COI	
HOOD PLAN - PRE-COI	
HOOD PLAN - PRE-COI	
HOOD PLAN - PRE-COI	
HOOD PLAN - PRE-COI	
HOOD PLAN - PRE-COI	
HOOD PLAN - PRE-COI	
HOOD PLAN - PRE-COI	
HOOD PLAN - PRE-COI	
HOOD PLAN - PRE-COI	
HOOD PLAN - PRE-COI	
HOOD PLAN - PRE-COI	
HOOD PLAN - PRE-COI	

Comment and Number	Date	Emeil or Box	Name and Address	Relevant Policies, Action Taken	Reason for Non-Action
19. Thanks for the leafiet you put through our door a couple of days ago. In your draft plan you propose opening the link at Arctic Street, and other foopaths and cycleways in that area. I am a parent governor at Carlton School and live on Burghley Road. Some of the parents who live on this side of the railway but go to Carlton have discussed how beneficial opening the Arctic Street route up would be, and the school supports this. It is (I think) part of the school transport policy, and the with little or no response. Obviously it is a matter of safety, as well as time and convenience, for us. Clearly, we should co-operate on this issue.	18/03/15	Email	Tim Carew	Thanks 18/03/15 SSP2: Arctic Street has now been given more of a focus in the Plan.	M/M
 Could you add me to your list of members please? If possible I would prefer email-only information though as I think hard copy is probably unnecessary. 	18/03/15	Email	Andy Kacen	Thanked and added to KTNF membership 19/03/15	MA



Comment and Number	Date	Emeil or Box	Name and Address	Relevant Policies, Action Taken	Reason for Non-Action
21. Much gratitude is owed to the dratters of the plan for all their hard work. Most content cannot be contentious	18/03/15	Email	Robert A Livock	Thanked and will be considered 19/03/15	N/A
and the goal of achieving ta balanced and vibram neighbourhood 1 must win universal support. 1 consolidate core retail by suppressing the N and especially the S retail margins thereby separating KT				CC2; CC3; GO2; SW2; SW3; D2; SSP1; SSP2-1a; SSP4; SSP5; SSP6; SSP7; Community & Cutture Project 1	
2 creation of KT square and improved station access would give a focal point and enhance core retail (SSP1) assisted by the proposed shop fronts policy 3 rating over railway lines (D2) would offer exciting development occorturities as would the intensification of				There is a good deal of support here for all these policies except for SW2 and SW3 secondary shopping frontages policies. It's an opposite point of view which could be	
uses on the Regis Road estate, especially for new and relocated employment. Should not be afraid of height to house business and people in our CBD (SSP2 1a)				considered. There is strong local opinion in favour of the policies.	
4 The vacant police section house is a disgrade. Would not like to lose the police station but better use must be made of this large site (SCPA) and Council current land					
and buildings surplus or underused should be sold for development it not help a primary function of local					
government to act as such. Any development should					
nor be immed to anordable nousing (3 and 7i). The SSP5 and 6 aspirations can only be of benefit too					
5 have not entered 2 PoIW road but a replacement building should not be usload as it could provide the					
asset of a quality theatre and cinema on its lower floors with new flats above (SSP7)					
6 agree better use should be made of schools outside					
feaching hours. Too valuable resources to waste (CC2) 7 Loss of public houses (CC3) should not prevent the					
conversion of underused upper parts to residential, thus making half use of built thorepage (CC3)					
8 Iving in Ragian Street am nervous about the future of					
its open space. Support principle of retention and improvement as amenity land but not "cultivation" if this					
implies unsightly allotments,etc, which may become a pulsance and detrimental to the area (GO2D)					
9 having lost two public lavatories there definitely is a					
ritera la une ana nu statuar la a sensure rocatori anu ru shaukh he frae to use					

	I
s al	I
=	I
2	l
ς I	I
-	ł
-	l
0	l
0	l
7	ł
2	ł
2	I
-	l
ç,	1
-	I
H - 19 MARCH 201	the second
÷.,	ł
т	l
0	l
ž	i
L	ł
٩.	l
5	I
-	I
9	l
-	ĺ
10	l
LTATION COMMENTS 16 MARCH	
-	l
z	l
ш	l
=	ļ
2	ļ
5	l
~	l
0	l
0	ł
_	I
z	I
0	l
≚	I
E	l
<	ł
F	ł
ы.	ł
-	l
3	ł
22	l
z	l
0	l
2	
Ş	Approximation of the second se
00	
SE-CO	l
RE-CO	l
PRE-CO	l
- PRE-CO	l
- PRE-CO	l
N - PRE-CONSULTATIC	l
AN - PRE-CO	l
AN - PRE-CO	
LAN - PRE-CO	l
PLAN - PRE-CO	l
D PLAN - PRE-CO	l
D PLAN - PRE-CO	l
OD PLAN - PRE-CO	l
DOD PLAN - PRE-CO	l
100D PLAN - PRE-CO	l
HOOD PLAN - PRE-CO	l
RHOOD PLAN - PRE-CO	l
URHOOD PLAN - PRE-CO	l
DURHOOD PLAN - PRE-CO	l
IOURHOOD PLAN - PRE-CO	l
BOURHOOD PLAN - PRE-CO	
HBOURHOOD PLAN - PRE-CO	
3HBOURHOOD PLAN - PRE-CO	
IGHBOURHOOD PLAN - PRE-CO	
EIGHBOURHOOD PLAN - PRE-CO	
VEIGHBOURHOOD PLAN - PRE-CO	
NEIGHBOURHOOD PLAN - PRE-CO	
N NEIGHBOURHOOD PLAN - PRE-CO	
VN NEIGHBOURHOOD PLAN - PRE-CO	
WN NEIGHBOURHOOD PLAN - PRE-CO	
OWN NEIGHBOURHOOD PLAN - PRE-CO	
TOWN NEIGHBOURHOOD PLAN - PRE-CO	
TOWN NEIGHBOURHOOD PLAN - PRE-CO	
H TOWN NEIGHBOURHOOD PLAN - PRE-CO	
SH TOWN NEIGHBOURHOOD PLAN - PRE-CO	
ISH TOWN NEIGHBOURHOOD PLAN - PRE-CO	
TISH TOWN NEIGHBOURHOOD PLAN - PRE-CO	
NTISH TOWN NEIGHBOURHOOD PLAN - PRE-CO	
ENTISH TOWN NEIGHBOURHOOD PLAN - PRE-CO	
KENTISH TOWN NEIGHBOURHOOD PLAN - PRE-CO	
KENTISH TOWN NEIGHBOURHOOD PLAN - PRE-CO	
KENTISH TOWN NEIGHBOURHOOD PLAN - PRE-CO	

Comment and Number	Date	Emeil or Box	Emeil or Box Name and Address	Relevant Policies, Action Taken	Reason for Non-Action
22. The encroachment on to pedestrian pavements by business is making it very unpleasant to walk in Kentish Town. The worst offenders are – Kentish Canteen and the Fruit Bowl. We are now forced to walk in the gutter. The use by police, ambulances and fire engines of excessively loud sirens means it is practically impossible to go to the shops without being deafened and stressed – as they can never get through this routo without being stuck in traffic. The Regis Road / Kentish Town junction is dangerous for pedestrians and cars – not a good place for a square – Prince of Wales / Kentish Town junction – less windy – less traffic conflict.	16- 18/03/15	Box in KT Comm Centre	Comm Comm Centre	19/03/15 SSP1 Town Square: a different location has been considered but Prince of Wales junction is too far away from the central hub of Kentish Town. We consider the proposed site is well situated close to the station and bus stop.	VN
23. Kentish Town Square is a great idea! Baffled by the representation: p.35 of brochure. The area around the tube station is too crowded, the area broad to do for the station is too crowded.	16- 18/03/15	Box in KT Comm Centre	Cheryl McLennan	19/03/15 SSP1: Town Square map has been	NA

Getting Around Project 1: we have included Anglers Lane as a project because we hope that L B Camden will be encouraged to do something about the rat run problem. redrawn and improved, following th remarks. railings hem people in, and the fruit bowl is at times difficult to pass, especially during busier times, and in reality the street is becoming busier. Page 50: Anglers Lane is heavily used by traffic because there is no lett turn at the lights into Kentish Town Road. Considering Leverton St is within the Conservation Area, it is used as a rat run – traffic from Falkland Hd, Ascham St, Leighton Hd, Countess Rd etc. Lady Margaret Road is double the width of Leverton st SI. Some other plan needs to be considered top alleviate this problem. Leverton SI is very narrow.

APPENDIX 15

145

un.
Ξ
2
-
T
õ
щ
5
2
9
ARCH - 26 MARCH 2015
1
I
ö
Ē
A
2
-
X
10
Ë
5
Ē
5
E.
5
×
0
z
0
E
A
E
=
2
5
2
Y
LLL
E.
۵.
HBOURHOOD PLAN - PRE-CONSULTATION COMMENTS 20 MARCH - 2
7
2
1
ā
0
H
×
ē
1
Щщ,
2
Ö
E.
Q
Ξ
z
7
5
NM
0
F
I
3
F
z
Ē
×

Comment and Number	Date	Email or Box	Name and Address	Relevant Policies. Action Takene	Reason for Non-Action
24. We greatly applaud the very considerable efforts that have gore into the Neighbourhood Plan - the clear, navigable website and the detailed consideration given to so many aspects of the Kentish Town environment as a physical and accial space. We particularly endorse the points about a diverse but balanced population, affordable housing for young people, a variety of shops including independents (please, no more estate agents), the local 'listing' of pubs and other buildings of architectural character, pocket parks' (more trees of acchitectural character, pocket parks' (more trees of acchitectural character, pocket parks' (more trees of acchitectural character, pocket parks' (more trees of a chinectural character, pocket parks' (more trees of a chinectural character, pocket parks' (more trees of a chinectural character), expansion of high-quality local state schoolens – and so on. We have not gathered from the world reading interplation to the stroet-scape including retail tacades – and so on. We have not gathered from the web been parity successful in reclaiming the canopy for all to use (it has aways been about sharing, as the local alcochics also need to startly successful in reclaiming the tarkey work? In any case, yes, keepting the view from hare to the grown of Paritament Hill is essential. Could it even be enhanced, by lowering the back mean parity successful in the some parapet on the northern side and having protection of the some warks to be one have been been to the gate of the some work? In any case, yes, keepting the view from there (Dough moving the true stop is a good dee). The guys do a decern job and they add to the Kantish Tow distributions. We strongly support the point (CC4) about the work to be fourthered another estimating? We strongly support the point (CC4) about the world teck around the subset with bubbs of the current buildings. But we don't need another estimating (30322) and 'pocket parks' the core mean alone another each weed of the foure the some weak to the fourtheres and a	N	Email	Mr Sandy Naime and Professor Lisa Tickner	Thank you email 22/03/15 SW2: SW3: CC3: CC4: D1: D3: D4; G03: D1: G4: SSP1: SSP3; G03: D1: G4: SSP1: SSP3; Green & Open Spaces Project; School Expansions Project Comments about all policies noted. SSP1 Town Square has now been rewritten and divided into a policy and a project, following comments from the consultation. The new maps help to clarify the policy and project.	 SSP3 Car Wash – the owner of the site wishes to develop it. GO3 Blodiverse Habitats are very specific areas and there are only two in Kentish Town. Little micropiols (guerdia gardens) would not qualify for this specification. Fire Station pots – The woman who plants them has been asked if she would like to be credited. She has very definitely said no.
Station. They've been a real contribution to the neighbourhood for several years. All the work is done by one woman and she's occasionally thanked by passers-by, but it would be nice to give her a credit.					

10	
T	
2	
¢.	
T	
O	
õ	
2	
2	
2	
9	
26 MARCH 201	
1	
-	
六	
Sec.	
щ.	
≤	
2	
0	
ñ	
in	
Ľ	
2	
in	
=	
=	
ş	
PRE-CONSULTATION COMMENTS 20 MARCH	
0	
7	
ñ	
¥	
E	
2	
5	
5	
ŝ	
z	
0	
õ	
.7.	
2	
*	
-	
z	
4	
-	
٥.	
30URHOOD PLAN - F	
ō	
õ	
¥	
*	
-	
ž	
2	
Ŧ	
0	
ω.	
z	
-	
€	
5	
0	
F	
T	
ŝ	
Ë	
5	
in	
5	
-	

Comment and Number	Date	Emeil or Box	Name and Address	Relevant Policies, Action Takene	Reason for Non-Action
25. Please add me to your mailing list	22/03/15	Email	John Dickle	Thanked and added to KTNF membership 23/03/15	N/A
26. Dear Sir/Madam, my name's Alessia Piermarini,I just moved to this beautiful area, Kontish town: I'm a singer, songwriter, planist and singing teacher. I'm looking to find new students, I'm giving vocal lessons at my place but I can easily move. I happened to check your web site and was wondering if you'd be interested in building up a sort of "local vocal ensemble" or maybe you have a wall where I could post my ad. Please let me know and I'm available for piano lessons for singers and italian lessons as well. I can send you my bio, if you wish to know more about my musical experience.	22/03/15	E	Alessia Piermarini	Thanked and explained why not 23/03/15	Comment is not relevant to the Plan.
27. DANGEROUS often cyclists ride the pavements & seem to often come from Anglers Lane area.	22/03/15	Box KT Library	No name	No contact address	Comment is not relevant to any policy

Comment and Number	Date	Email or Box	Name and Address	Relevant Policies, Action Takene	Reason for Non-Action
28. Policy D2 Kentish Town needs a green route to Hampstead Heath, for pedestrians and possibly cyclists. KNTP should explicitly express this in the plan. Currently pedestrians share busy roads with heavy traffic	22/03/15	Box KT Library	Judith Cook	SW2; SW3; D2; D4; CC4; SSP2; Traffic; Pollution.	D2: green route to Gospel Oak is specifically mentioned in the Plan. CC4: in policies SW2 and SW3 retail will have a
causing noise and air pollution when making their way from Kentish Town to Gospel Oak or Paliament Hill! The railway line is the obvious route for a green route to be developed.					greater protection than at present. In the core area of Kentish Town Road there is already good protection for retail. Planning law does
CC4 Community & Culture Policy – Convenience Stores to be protected from change from A1 use. This protection should also apply to non-chain cales and restaurants and food stores and other commercial					not permit specific protection of non-chain carlés or shops.
use such as the bead shop and the hardware shop and independent Coffee Shop.					London building is protected by an Article 4
Non-listed buildings such as the former Polytechnic of London building on the corner of Prince of Wales Road and Kentish Town Road, Kentish Town Baths, should be protected					direction. Kentish Town Baths is listed. The environment - the
ENVIRONMENT I note there is a Getting Around Project 1 SHOULD THERE NOT BE AN OVERALL POLICY ON THE ENVIRONMENT: Kentish Town Road, Prince of Wales Road, Leighton Road, Highgate Road, Fortess Road. All suffer severe noise and sir pollution (latter due in particular to the number of buses, taxis & commercial vehicles & emergency vehicles using these routes. There are research results showing the health impact of air pollution and noise pollution. Kentish Town Road in particular is very air and noise polluted during busy times of the day. Can KTNP address this in any way?					Neighbourhood Plan development and land use. Pollution is not strictly relevant to the Plan.

LO I	
-	
0	
N	
т	
O	
ñ	
2	
2	
~	
9	
3	
1	
-	
*	
0	
<u> </u>	
٩	
Σ	
-	
2	
S	
E	
2	
ш	
S	
5	
5	
×	
Q	
z	
õ	
¥	
5	
5	
5	
=	
10	
~	
Z	
NO	
CON	
E-CON	
RE-CON	
PRE-CON	
PRE-CONSULTATION COMMENTS 20 MARCH - 26 MARCH 2015	
1	
1	
1	
1	
1	
1	
1	
1	
1	
1	
1	
1	
1	
30URHOOD PLAN - PRE-CON	
1	
1	
1	
1	
1	
1	
1	
1	
1	
1	
1	
1	
1	
1	
1	
1	
1	
1	

Comment and Number	Date	Email or Box	Email or Box Name and Address	Relevant Policies, Action Takene	Reason for Non-Action
29. Hello! Please could my husband and I join the forum? Many thanks	24/03/15	Email	Hannah & Alex Gatt	Thanked and added to KTNF membership 25/03/15	N/A
 30. Well done to the volunteers who have worked on this plan and to the public who participated. I adhere to the vision. More cycling facilities, nicer looking shops, preservation of our best pubs, a square to increase the community feeling. All extremely important in making Kentish Town a better place. The chairs in the covered area outside the station is unfortunately used by drunks and drug addicts. A 	24/03/15	Email	Sophie Echeverria Dupre	D2; D3; CC3; SSP1; SSP2; SSP6; Shopping & Working Project: Design of shop windows; Getting Around Project 2: Bicycle parking racks. Green route; crossing on Leighton Road / Bartholomew Road; cycling facilities. Thanked and comments taken into consideration 25,03/15	Pedestrian crossing: This has been discussed and has not been added to the Plan because there is a pedestrian crossing a little further west by the Caversham Clinic. SSP2: a green route to Gospel Oak is specified in
square would probably change this for the belter. There should be a pedestrian crossing on Leighton				Support for polices noted.	the Plan.



Comment and Number	Dete	Emeil or Box	Name and Address	Relevant Policies, Action Taken	Reason for Non-Action
32. Please add me to your mailing list. Many thanks Brigitte	28/03/15	Email	Brigitte Ascher	Thanked and added to KTNF membership	NA
33. higreat planI agree with all of it, regards,	28/03/15	Email	Helen Staniforth	Thanked	N/A

KENTISH TOWN NEIGHBOURHOOD PLAN - PRE-CONSULTATION COMMENTS 27 MARCH - 31 MARCH 2015

Reason for Non-Action	Traffic in Leighton Road: If we had received a number of comments about traffic in Leighton Road we might have added another project on that subject. But this is the only comment on Leighton Road traffic so not enough support. There has been a lot of support for the Anglers Lane Project.
Relevant Policies, Action Taken	Thanked and offer of help noted. GO1: Leighton Crescent Gardens (by Leighton Grove) is designated in the Plan as a Local Green Space. This means that the gardens will be protected from development and, hopefully, L B Camden will lock into better design of the space. Street trees: we have had an offer of street trees from a local landowner. When the referendum is over we will lock into taking up his offer. The Green & Open Spaces Project offers greening projects for the high street. Support for SSP1 Town Square noted.
Email or Box Name and Address	Seth Rosenteld
Email or Box	Enail
Date	27/03/15
Comment and Number	34. Hope all is well. My name is Seth Rosenfeld. I would like to some comments on the Draft Neighborhood Plan. 1) I would like to see more attention paid to efforts to reduce traffic on primarily residential roads throughout Kentish Towin. Leighton Road is a nearly entirely residential road flanked by conservation areas. While the road has signs noting it is for local traffic only and that heavy trucks are not permitted, this appears to be entirely unerforced by local police. 2) In addition to elevated traffic levels, many cars routinely pass the 20mips appear very ineffective. Most speed bumps along the road, they appear very ineffective. Most pass the 20mips are very low, and as a result most cars do not not road. I have never a round them. While I befleve there is a serious speeding problem on our road. I have never seen a traffic officer present. The Draft Neighbourhood Plan highlights Anglers Lane as a target to prevent cut-through traffic. I believe Leighton Road also described by ander to ensure protechian safety. 3) The small park on Leighton Road to be ensure protechian safety.

APPENDIX 15



5	
Ś	
Ξ	
ñ	
A	
Σ	
33	
I	
꿍	
R	
¥	
N)	
12S	
z	
ž	
N	
8	ļ
ž	
<u>o</u>	
AT	
5	
2	
ŝ	
2	
2	l
Ë	
Ē	
AN	
ď	
0	
8	
Ĭ	
Ë	
ō	
뿌	
G	
Ę	l
2	l
N	l
0	l
Ŧ	l
S	l
F	l
Ē	l
¥	l

152

Comment and Number	Date	Email or Box	Name and Address	Relevant Policies, Action Taken	Reason for Non-Action
35. Generally: It was good to have a hard copy; having studied the online copy I realised that I was not really uncderstanding the method. The result is most impressive as printed. Comments: Comments: SSP1 The Square: I propose the site should be slightly enlarged to the east so that the physical alignment between LEVERTON STREET and FRIDESWIDE PLACE can be achieved. This could produce the opportunity of pedestrian and cycle access and bring them off Kentish Town Road. It would re-establish the historic route north south cut by the 19th century railway works.	29/03/15	Library Plan and comment posted my door my door	Richard Burton	GO2; SSP1; SSP2; SSP9; Site Specific studies. Thanked and comments noted. SSP1: Following these comments, the site has been enlarged to include exits and entrances from Leverton Street and Endeswide Place. GO2: Following comments to the Consultation, Maude Wilkes Estate has been added to the policy.	SSP2: Any development in the Industry Area will be car-free and parking in the Area will only be permitted for essential users such as blue-badge holders. SSP9: We have looked at all possible sites for infill development. Those in the Plan are the only suitable sites we could find. Site Specific: We have not found any more suitable sites.
SSP2: Parking in the area needs to be examined in view of the proposed changes.					
SSP9: A suvey of further small sites suitable for housing, workplaces or other should be carried out including ownership.					
Site specific studies should be increased. Existing buildings should, if unused, be assessed and new uses suggested.					
GO2: An important green space on the Maud Wilkes Estate needs to be added to the illustration.					
36. I think this is a well thought through plan and congratulate the NF.	26- 30/03/15	Library Box	Patricia Pank	Thanked	N/A

KENTISH TOWN NEIGHBOURHOOD PLAN - PRE-CONSULTATION COMMENTS 27 MARCH - 31 MARCH 2015

Comment and Number	Date	Email or Box	Name and Address	Relevant Policies, Action Taken	Reason for Non-Action
 37. Excellent. Yes to Arctic Street link! More cycle racks aiready not enough 	26- 30/03/15	Library Box	Julietta Cochrane	Rubbish; Workspaces; CC3; SSP2; Getting Around Project 2: Bicycle parking racks; Green & Open Spaces Project Thanked and explained that City Farm	ACV suggestions: these are not sufficiently supported to be ACVS. City Farm outside KTNF
Green & Open Spaces - develop along permaculture lines, native truit and nut trees - less lawns, less upkeep				outside KTNF Area. Support for SSP2 and Getting Around Project 2 noted	Area.
 prioritise more litter bins, more cigarette bins and chewing gum 				Green & Open Spaces Project Ideas noted	
uns, more recycling ours • less street sweeping, esp outside stations which happened with Silverlink.				Subsidised workspaces: when the Industry Area is developed there could	
 close scrutiny given to more café licence applications by chains. 				businesses SSP2.	
Maybe other small outlets should be made assets of community value as small shops e.g. Bartlett Glass, Gratton Road Chinese Restaurant, Holmes Rd/Spring Place Andy's Cafe, Gratton Road/Wilkin Place Mario's, Kelly St Mario's, Kelly St etc. etc. I'm sure there are more.					
Also where does Kentish Town City Farm fit into this scheme?					
 Can there be subsidised workspaces for operations such as vegbox which operates in Kentsih Town. 					
38. Developers have applied to considerably after this listed building (2015/1289/P). I know this is the time of your larger consultation, but can South Kentish Town offer our comments on the proposal for discussion? Please email reply Good wishes	31/03/15	Email	Mark McCarthy	Comment ackowledged. Planning application is for Watter Jennings building, 259-263 Kentish Town Road.	Decision had been made previously by KTRA and KTNF not to oppose planning application. Mark McCarthy notified 01.04.15

APPENDIX 15

153

Comment and Number	Date	Emeil or Box	Name and Address	Relevant Policies, Action Taken	Reason for Non-Action
39. Although I do not live in the KTNF catchment area, it is my local town and I do visit at least four times a week - I would like to be able to have a say and vote on the Neighbourhood Plan.	31/03/15	Email	Angela Dougall	Thanked but explained that those living outside the KTNF Area cannot vote in the referendum.	NA
Luse the Lloyds, Cooperative Bank, Oxtam/Owl book shops, library, tube, bus stops, Post Office, Earth, Franchi's, James Wigg, Costa, new artisan cate, BOMA, Deutsche Motors, Police Station, Morgan's, the Recycling Centre, organic fish and meat shop, haberdashers, chinese hardware shop, bring my visitors to admire Blustons, collect my Evening Standard, pound the pavements, watch out for birds, admire gardens and enjoy my favourite trees.					
Is that possible please?					

KENTISH TOWN NEIGHBOURHOOD PLAN - PRE-CONSULTATION COMMENTS 03 APRIL - 09 APRIL 2015

			APPENDIX 15
Reason for Non-Action	N/A	D2: green route to Gospel Oak is specifically mentioned in the Plan	Parking is not relevant to the main purpose of the Plan which is development and land use.
Relevant Policies, Action Taken	SSP1? Sent KTNF web address 07/04/15	SSP2 Thanked 07/04/15	Parking
Name and Address	Geoffrey Riley	Jessica Morrison	Nick Mavrides Ace Sports
Email or Box	Email	Email	Email
Date	01/04/15	01/04/15	02/04/15
Comment and Number	40. Will you please send me Map and details of proposed re-development of Kentish Town Centre.	41. I really support the idea of the kentish town neighbourhood forum and many of the ideas pul forward in the plan. I think it's a shame that the area doesn't also include gospel oak as we are very near - kentish town is our nearest high street. Aside from that, I feel some consideration should be given to linking kentish town and hampstead heath better. There are large industrial estates (Regis road, Murphy) and pedestrian access from kentish town high street to the heath encourages use of our famastic green spaces. Perhaps a waiking route along the railway line (either side) could be introduced to allow some integration through these large areas of land?	42. I write to you as the chairman of the Kentish Town Business association, and a high street retailer in Kentish Town for over 28 years. I have witnessed the decline of a once vibrant and mixed retail high street, to a moss of betting shops coffee bars and many other non retail units, the slow decline started in November 1999 with the introduction of the dracorian parking restrictions scheme. Twenty three independent businesses have been forcod to close due to these restrictions unless the parking scheme is totally reviewed the decline will continue. Other London boroughs have such as Barnet and many others have introduced a half hour free parking policy to all shoppers and parking permit holders within there Borough to stem the decline, perhaps The Kentish Town Neighbourhood Plan can consider this proposal ??

APPENDIX 15

KENTISH TOWN NEIGHBOURHOOD PLAN - PRE-CONSULTATION COMMENTS 27 MARCH - 31 MARCH 2015

Comment and Number	Date	Email or Box	Name and Address	Relevant Policies, Action Taken	Reason for Non-Action
43A. The Neighbourhood plan is great. Hope it gets rid of the overbearing advertising in that area. What about more trees to enhance the area. If the council wort pay maybe a contribution by each street. The streets look very bare Many houses have been cleaned but could not there be a more comprehensive cleaning of each street paid for by the street itself or by the council but organised centrally by KTNF	02/04/15	Email	E Shamash	Thanked 07/04/15 Street trees: we have had an ofter of street trees from a local landowner. When the referendum is over we will look into taking up his ofter. The Green & Open Spaces Project offers greening projects for the high street.	Cleaning of houses is not relevant to the Plan which is primarily about development and land use.
[2nd email, same person]: (2nd email, same person]: 43B. I visit my daughter in Kentish Town frequently and would like to make two points Why are there not more trees in the streets expriminental and aesthetic plusses there is also the enhancing of the value of the area Lots of houses have had their exterior brick-the houses look cleaner and brighter as a result but it all seems rather haphazard. Would it not be possible to arrange a comprehensive cleaning of a street-the costs being reduced this way either by the council or by private cleaners. The whole area would look so much brighter asnd bring colour to the streets. Meanewhile I am so delighted with the reginbourhood plan for the K Town Underground area. I do hope getting rid of the adverts is part of the plan	02/04/15	Email	E Shamash	Support for SSP1 noted	
44. I agree with- Help for small businesses to stay in Kentish town Opening up gate at artic street- I definitely agree that this needs to happen Listing of pubs in the KTNF area as 'assets of community value' Protection of view of Parliament hill as seen from Kentish town station Step-free access for Kentish town raitway especially and also for the tube Preservation of oreen soaces etc	06/04/15	Email	Cass	SW1; D1; GA; GO1; GO2; CC3; SSP2. Thanked 07/04/15 Support for all these policies noted	NA

	I
10	I
2	ļ
ö	
\sim	I
	I
_	l
=	l
ц.	ĺ
α.	l
٠	l
-	
6	l
0	l
	l
	I
_	I
=	l
ų,	I
۵.	
٩.	I
-	I
3	I
0	l
10	I
~	l
-	
4	l
ш	l
5	l
=	l
2	l
0	l
~	l
0	l
-	
-	l
0	l
-	l
5	I
~	I
5	I
=	I
	l
S	l
NSI	
ISNC	
SNO	
CONSI	
E-CONSI	
R-CONSI	
RE-CONSI	
PRE-CONSI	
- PRE-CONSI	
I - PRE-CONSI	
N - PRE-CONSI	
AN - PRE-CONSI	
-AN - PRE-CONSI	
PLAN - PRE-CONSI	
PLAN - PRE-CONSI	
D PLAN - PRE-CONSI	
DD PLAN - PRE-CONSI	
OD PLAN - PRE-CONSI	
OOD PLAN – PRE-CONSI	
HOOD PLAN - PRE-CONSI	
3HOOD PLAN - PRE-CONSI	
JRHOOD PLAN - PRE-CONSI	
URHOOD PLAN - PRE-CONSI	
OURHOOD PLAN - PRE-CONSI	
URHOOD PLAN	
EIGHBOURHOOD PLAN	
URHOOD PLAN	
EIGHBOURHOOD PLAN	
EIGHBOURHOOD PLAN	
IN NEIGHBOURHOOD PLAN	
WN NEIGHBOURHOOD PLAN	
OWN NEIGHBOURHOOD PLAN	
WN NEIGHBOURHOOD PLAN	
OWN NEIGHBOURHOOD PLAN	
TOWN NEIGHBOURHOOD PLAN	
TOWN NEIGHBOURHOOD PLAN	
TISH TOWN NEIGHBOURHOOD PLAN	
TOWN NEIGHBOURHOOD PLAN	
TISH TOWN NEIGHBOURHOOD PLAN	
ENTISH TOWN NEIGHBOURHOOD PLAN	
TISH TOWN NEIGHBOURHOOD PLAN	

Comment and Number	Date	Email or Box	Name and Address	Relevant Policies, Action Taken	Reason for Non-Action
45. I would like to join the KTNF, Live locally, two children passing through our school system, happy with things in Kentish Town but would like them better	06/04/15	Email	Hamish Dobbe	Thanked and added to KTNF membership 07/04/15	VIN
46. I agree with- Help for small businesses Opening up of artic street Listing of pubs as "assets of community value" Protection of view of partiament hill Step free access of railway and underground Preservation of green spaces	06/04/15	Email	Jessie Mond Wedd	SW1; D1; GA; GO1; GO2; CC3; SSP2. Thanked 07/04/15 Support for all these policos noted	VIN
47. [continued on next 2 pages] I am pleased to provide consultation from South Kentish Town CAAC. I have recommended fuller attention to Local Listing of premises along the south of Kentish Town Road forming the "parihandle" of the Forum boundary.	07/04/15	Email	Mark McCarthy	KTNF Boundary Area (NCTNF Area is not designated); SW2; SW3; D4. Thanked 07/04/15 Support for policies SW2 and SW3	Local Listing suggestions: these have been discussed but at the present time there is not a majority in favour of



	noted.
responsible for this aspect within Camden Planning Department. We welcome the opportunity for input to the Draft Neightbourhood Plan, taking into account the Strategic Environmental Statement. South Kentish Town CAAC was established in 2003 after the creation of Rochester CA and extension of Jefferys CA. From 2011, South Kentish Town CAAC has contributed to North Camden Town Neighbourhood Forum, with this proposed boundary area. Fig. 1. NCTNF proposed boundaries (2014) The south of Kentish Town Road overlaps Fig. 2. Kentish Town Road overlaps Fig. 2. Kentish Town and Camden Town are designated "centres" in Camden's Cantren Town are designated "centres" in Camden's Cantres – LB Camden Draft Local Plan (2015) p. 224 North Camden Town NF is proposed to serve the area west-east from Camden Market to Agar Grove (including the canal, the railway and St Pancras Way). The CAAC agrees with the NP statement "The retail function of the secondary stropping areas, at the northern and southern encis of Kentish Town Road, is not sufficiently	recorded to the this period within Company Distriction

Comment and Number	Date	Email or Box	Name and Address	Relevant Policies, Action Taken	Reason for Non-Action
protected by the Council*, and wishes to suggest local listing as a means for enhancement.			Mark McCarthy continued		
Conservation and Local Listing The Neighbourhood Plan (Plan) and its Strakegic Environmential Assessment (SEA) describe the four conservation areas within the Plan. The Plan recognises that Camden also has Local Listing, which gives provides protection of equivalent status to the conservation areas. (It would be welcome for the final Plan to have a map showing all features – conservation areas, English Heritage Dosignated, current Local Listing sites (as in the Local List document) and further proposals. The SEA provides a map which includes the English Heritage Designated buildings, but fiscks reference to the Camden Local List – a tailure of quality in the SEA work? The lower west side of Kentish Town Road is shown in King's Panorama, which has views of around 1800, and commentary provided around 1850. "Providence Place, known as the antrance to the village, where also with Brick fronts. The vacent frontage is now tiled by small Shops. continuing to a Splendid Gin Palace erected in lieu of the Old Castle Taven". C:OcoumentsandSettings/Mark/LocalSettings/Temporaryl internetFiles/Content Word/20150407_115311, jpg					
Kentish Town Neighbourhood Forum has a 'panhandle' extension south from Castle Road to include the inheteenth century buildings. It is important that the Forum proposes full protection of the buildings for their history as well as their current retail purposes. The only Plan new proposal for Local Listing in the south sector is for 87 Kentish Town Poad, where Dame Lillian Barker resided Social interest of a building may not be sufficient criterion for Listing. However, the row from Quinn's pub 83 to 81 deserves listing on architectural and historic grounds as a group of early ninefeenth century housing along the road to Kentish Town, with the Fleet river at the rear. The more northerly parts of the row are less well preserved individually, but also retain low rodine and some sash windows. Camden's Draft List of Nominators (October 2013) included nomination of 'Building of Group of Buildings 99-					

KENTISH TOWN NEIGHBOURHOOD PLAN - PRE-CONSULTATION COMMENTS 03 APRIL - 09 APRIL 2015

147 Kenten Town Road, and to 5 Castle Road". The reason given for rejection was: "This normation was made before them Meed to look at these individually will them Needed to look at these individually will them Needed to look at these individually will them Needed to look at these individually will them Needed to look at these individually will them Needed to look at these individually will the individual of devolution at the Castle to Avvidual of devolution at the Castle to Avvidual to the buildings 19-131 vere subsequently taken to its fait 379, as well as the Castle. Marking the Flaet? Mark McCarthy continued Mark McCastle public to the Ust, Fel 379, as well as the Castle. Wasking the Flaet? Mark McCastle avvidual public to the Ust, Fel 379, as well as the Castle. Mark McCastle public to the Ust, Fel 379, as well as the Castle. Mark McCastle avvidual public to the Ust. Fel 379, as well as the Castle. Mark McCastle public to the Ust. Fail 379, as well as the Castle. Mark McCastle avvidual public to the Ust. Fail 379, as well as the Castle. Mark McCastle public to the Ust. Fail 379, as well as the Castle. Mark McCastle avvidual public to the Ust. Fail 379, as well as the Castle. Mark Mark Lam. Where to me Mark Lam. Where to the Nature to the Nature to the taken boundary of the KTMFP a souther handle. and is a small service read at the Ust. Obcomments and Setting Mark Lam. Park 170 bit to thooding the relater france from the Mark Picture (11) bit public thermet Flaes/Canterk Mord/Mere Picture (11) bit public	Comment and Number	Date	Email or Box	Email or Box Name and Address	Relevant Policies, Action Taken	Reason for Non-Action
relating the Fleet? Intibulary to the Fleet River from Highgate passes down the Rest side of Kentish Town Road – from Spring Place, past ngler's Lane to Water Lane, where it joins the Hampstead anch, (The river is shown in Camden's Local Plan (2015) In flooding.) The river forms the western boundary of the TNF's southern handle, and is a small service road at the ack of No 89 Kentish Town Road at Farrier Street: C:Documents and SettingsMarkLocalSettingsTemporary termst FlassContent.WordNew Ficture (11) bmp	47 Kentish Town Road, and to 5 Castle Road". The reason wen for rejection was "Need to lock at these individually with iem Needs more work." This nomination was made before e proposal for development of the Castle pub. An application in development of no 123, and subsequently for the full row 19-127 Kentish Town Road London, were both rejected in 012/2013, and the buildings 19-131 were subsequently taken to the List. Ref 379, as well as the Castle.			Mark McCarthy continued		
	Isliking the Fleet? Inibulary to the Fleet River from Highgate passes down the test side of Kentish Town Road – from Spring Place, past rogfer's Lane to Water Lane, where it joins the Hampstoad anch, (The river is shown in Camden's Local Plan (2015) r flooding.) The river forms the western boundary of the TNP's southern handle, and is a small service road at the ack of No 99 Kentish Town Road at Farrier Street: C:Documents and Settings/MarkLocalSettings/Temporary ternet: Flass/Content, Word/New Picture (11) brup					

APPENDIX 15

KENTISH TOWN NEIGHBOURHOOD PLAN - PRE-CONSULTATION COMMENTS 03 APRIL - 09 APRIL 2015



KENTISH TOWN NEIGHBOURHOOD PLAN – PRE-CONSULTATION COMMENTS 03 APRIL – 09 APRIL 2015	
NTISH TOWN NEIGHBOURHOOD PLAN – PRE-CONSULTATION COMMENTS 03 APRIL – 09 APRIL	12
NTISH TOWN NEIGHBOURHOOD PLAN – PRE-CONSULTATION COMMENTS 03 APRIL – 09 APRIL	2
NTISH TOWN NEIGHBOURHOOD PLAN – PRE-CONSULTATION COMMENTS 03 APRIL – 09 A	5
NTISH TOWN NEIGHBOURHOOD PLAN – PRE-CONSULTATION COMMENTS 03 APRIL – 09 A	2
NTISH TOWN NEIGHBOURHOOD PLAN - PRE-CONSULTATION COMMENTS 03 APRIL - 09 /	Р
NTISH TOWN NEIGHBOURHOOD PLAN – PRE-CONSULTATION COMMENTS 03 APRIL –	_
NTISH TOWN NEIGHBOURHOOD PLAN - PRE-CONSULTATION COMMENTS 03 APR	ö
NTISH TOWN NEIGHBOURHOOD PLAN - PRE-CONSULTATION COMMENTS 03 APR	1
NTISH TOWN NEIGHBOURHOOD PLAN - PRE-CONSULTATION COMMENTS 03 A	≓
NTISH TOWN NEIGHBOURHOOD PLAN - PRE-CONSULTATION COMMENTS 03 A	H
NTISH TOWN NEIGHBOURHOOD PLAN - PRE-CONSULTATION COMMENTS	
NTISH TOWN NEIGHBOURHOOD PLAN - PRE-CONSULTATION COMMENTS	33
NTISH TOWN NEIGHBOURHOOD PLAN – PRE-	õ
NTISH TOWN NEIGHBOURHOOD PLAN – PRE-	Ë
NTISH TOWN NEIGHBOURHOOD PLAN – PRE-	ш
NTISH TOWN NEIGHBOURHOOD PLAN – PRE-	Σ
NTISH TOWN NEIGHBOURHOOD PLAN – PRE-	N
NTISH TOWN NEIGHBOURHOOD PLAN – PRE-	8
NTISH TOWN NEIGHBOURHOOD PLAN – PRE-	ž
NTISH TOWN NEIGHBOURHOOD PLAN – PRE-	ō
NTISH TOWN NEIGHBOURHOOD PLAN - PRE-	E
NTISH TOWN NEIGHBOURHOOD PLAN - PRE-	¥.
NTISH TOWN NEIGHBOURHOOD PLAN - PRE-	H
NTISH TOWN NEIGHBOURHOOD PLAN - PRE-	ธ
NTISH TOWN NEIGHBOURHOOD PLAN - PRE-	z
NTISH TOWN NEIGHBOURHOOD PLAN - PRE-	ы
NTISH TOWN NEIGHBOURHOOD PLAN - PR	
NTISH TOWN NEIGHBOURHOOD PLAN -	œ
NTISH TOWN NEIGHBOURHOOD PLAN	-
NTISH TOWN NEIGHBOURHOOD PL	
NTISH TOWN NEIGHBOURHOOD PL	A
NTISH TOWN NEIGHBOURHOO	2
NTISH TOWN NEIGHBOURHOO	0
NTISH TOWN NEIGI	0
NTISH TOWN NEIGI	Q
NTISH TOWN NEIGI	문
NTISH TOWN NEIGI	5
NTISH TOWN NEIGI	õ
NTISH TOWN NEIGI	뿌
NTISH TOV	5
NTISH TOV	ш
NTISH TOV	z
NTISH TOV	Š
NTISH T(2
	Ĕ
	Т
	ŝ
	Ξ
×	
	x

Ę	or be e e e e e e e e e e e e e e e e e e
Reason for Non-Action	Shopping & Working Project: the neon signs atc are historic and now would not be permitted by L B Camden. As for redeveloping the whole area – that is a problem because no developer has come along with a planning application and a redevelopment here would put a lot of people out of work. Fire Station and Elsfield: redevelopment here is not suitable for the Plan. Take-away shops: these are not relevant to the Plan. but Kentish Town Road Action keeps a close eye on them. D2: green route to Gospel Oak is specifically mentioned in the Plan. This will not be for cars but for walkers and cyclists.
Relevant Policies, Action Taken	SW3; D2; SSP3; Shopping & Working Project: Design of Shop Windows. Thanked 08/04/15 Bicycle Hire Scheme: following this suggestion, this is now included in the Projects section of the Plan.
Name and Address	Alessandro Moro
Email or Box	Email
Date	08/04/15
Comment and Number	 43. [continued on next page] 43. [continued on next page] Ihave read with interest the master plan that you have proposed for Kentish Town. There are some very interesting points. Iwould add just a few lines where I think we could have space to manoeuver: Iwould add just a few lines where I think we could have space to manoeuver. Iheges 16 and in particular to the shopping and Working Project" about the shopping froms. There should be nules to prevent flashing lights, multiple neon signs and multiple signage (picture attached). Some of their signs are also in the near pavament. 2) The whole area 381-385 Kentish Town Road should be releveloped together with the Garage nearby, as you rightly point out in your Master Plan. The buildings have different styles. Freights and shapes and the shops, with horrible signage space to an out in your Master Plan. The buildings have different styles. Areights and shapes and the shops. 2) The whole area 381-385 Kentish Town Road should be redeveloped together with the Garage nearby, as you rightly point out in your Master Plan. The buildings have different styles. Areights and shapes and the shops, with horrible signage space in our in your master Plan. The buildings have different styles. Areights and shapes and the shops. 2) The whole area 381-385 Kentish Town Road should be redeveloped together. The building have different styles. Areights and shapes and the shops. With horrible signage, are mainly take-away shops. 3) The public state of a state state of a states state state state state state states state states states states state states states states states states statestate

ы FOC 2

Comment and Number	Date	Email or Box	Email or Box Name and Address	Relevant Policies, Action Taken	Reason for Non-Action
This would remove most of the traffic from Highgate Road and Kentish Town Road and redirect it to an area currently without residents.	08/04/15	Emai	Alessandro Moro continued		
Please let me know if I can be of any help. All the best for your hard work,					
[continued on next page]					

APPENDIX 15



Comment and Number	Date	Email or Box	Name and Address	Relevant Policies, Action Taken	Reason for Non-Action
111	08/04/15	Email	Alessandro Moro continued		NIA
Link to photo of Elsfield:					
http://modernarchitecturelondon.com/buildings/elsfield. php					

KENTISH TOWN NEIGHBOURHOOD PLAN – PRE-CONSULTATION COMMENTS 03 APRIL – 09 APRIL 2015

Comment and Number	Date	Email or Box	Email or Box Name and Address	Relevant Policies, Action Taken	Reason for Non-Action
49. [continued on next two pages	09/04/15	Email	Tom Young	SSP2 Thanked 11.04.15	N/A
London's Industrial Land: cause for concern?					
Jessica Ferm				SP2 Regis Road Site: KTNF, L B	
Edward Jones				Camden and the GLA are fully aware	
UCL Planning, February 2015				of the potential pitfalls of mixed use	
				development on the Regis Road Site.	
The quotes are intended as commentary on the risks,				The policy has been written, and	
and potential naivety, of believing mixed use on the				rewritten, with that in mind. It has now	
Regis Rd site will amount to anything unconventional.				been approved by Camden and the	
				GLA. There follows a section of the	
In Camden, a local authority covering central and inner				rewritten policy text:	
London, studies conducted in 2008 and 2011 (Roger				"A mixed use approach will be taken to	
Tym & Partners, 2008:2011a) showed a shortfall of				the development of the site, which will	
supply of industrial land relative to demand. In 2011,				result in some residential buildings	
the study revealed a very low vacancy rate of around				incorporating active commercial uses at	
2.3%, whereas a balanced healthy market would				ground level, where appropriate. This	
expect vacancy rates between 5-10%. Sites that were				will intensify the use of the site and will	
unoccupied could be characterised as those which				ensure the continuing viability of	

APPENDIX 15

uses. Any new development will minimise impacts on the existing occupants. The operation of the existing occupants. The operation of the existing uses will not be impaired by the Introduction of incompatible uses. Appropriate noise mitigation measures will be made in accordance with Camden policy DP28 and Camden UDP Appendix 1. The site is currently occupied by mainly single or double-storey sheds, open-air yards, car parks and the access road. Therefore future buildings must reflect the density and scale of an inner London location. New proposals will be supported that ensure that the amount of industrial and other employment rtial commercial and light industrial uses. The imposition of conditions will be considered to allow industrial uses to continue to operate alongside residenti were 'compromised' by proximity to residential uses (fear of complaints around noise created deliveries and production provisos and smells) and those which were being marketed were being so at inflated rents because of the 'hope value' of redevelopment for housing. There was evidence in both studies of planned reductions in supply (through existing planning permissions) and predictions of continuing loss due to a shift from low to high value uses, whereas demand was not predicted to drop significantly over the next 10-15years. Thus, despite these pressures and evidence of continued demand for industrial locations, sites are lost through The Camden employment land review 2008 found that the cost of industrial locations in Camden is high, redevelopment for other uses: even though Carrden is identified in the London Plan as a borough where 'restricted' transfer of industrial land should take. The problem is acknowledged by the local authority in its Core Strategy:

Comment and Number	Date	Email or Box	Name and Address	Relevant Policies, Action Taken	Reason for Non-Action
indicating that supply does not meet demand. However, there has been pressure to redevelop the borough's stock of tand used for employment purposes, particularly manufacturing and industry, for higher value uses, principally housing. Once employment land in the borough has been developed	09/04/15	Email	Tom Young	floorspace on the site is maintained and increased." We are all aware of the desperate need for housing and we cannot ignore the fact that the Regis Road Site is an area	
returned to industrial use. There has been virtually no new provision of such premises in the borough for many years.				industrial uses. There is a changing definition of industrial uses – industrial activities once 'dirty' are now	
 an often-overlooked role for industrial land, particularly in a high value city with overheated property prices such as Londonis that industrial land through its separation from higher value land uses. 				between 'industrial' and 'office' use has between 'industrial' and 'office' use has become blurred. Most, if not all, of the industrial uses on the Regis Road Site are 'clean' and these can be combined	
such as housing - is naturally more affordable. Couple with the flexibility of many industrial premises, which can be easily adapted, this has meant that a whole				with housing on a well-designed site.	
range of businesses and activities are occupying industrial premises, because they cannot be easily accommodated elsewhere. These include artists and					
creative industries, faith uses, diverse businesses that require hybrid office/industrial premises, chanties, education and community providers. Many worksnare					
providers are. In fact, capitalising on demand from such diverse group of occupiers, and this is					
tundamental to their business model, which relies on acquiring premises or land for development in industrial areas.					
industrial areas in London are often surrounded by areas of lower-value housing, naturally more affordable to people on low and middle incomes Redevelopment of industrial land will have a knock-on					
impact on surrounding land values, creating the ingger for regeneration in many areas of London that have been hitherto cushioned from its impacts. REsidents in					
areas due to be affected by major redevelopment of industrial land are concerned about (a) the impact on land values over time and that existing residents (and					

	L
10	ſ
-	Ľ
-	ſ
0	ſ
~	
CA .	Ľ
	Ľ
_	ſ
-	Ľ
00	۴
	ſ
0	Ł
-	Ľ
<	Ł
_	
0	Ŀ
~	ŧ.
0	Ŀ
	Ľ
	Ľ
	Ľ
_	Ŀ
=	Ŀ
07	Ľ
	Ľ
0	L
-	Ŀ
 	Ł
-	Ŀ
00	Ŀ
~	Ł
0	Ŀ
_	Ŀ
cn.	Ŀ
93	ŧ.
-	L
-	Ľ
z	Ŀ
111	Ł
•	Ľ
-	Ł
2	Ŀ
-	Ŀ
2	L
-	E
0	E
11	Ľ
C	ſ.
-	Ľ
-	į.
4	ſ
0	ſ
0	ſ
-	ſ
	f
-	Ľ
4	ſ.
1	ſ
-	f
_	F
-	ſ
_	F
10	ſ
0,	Ľ
¥	l
ž	l
NC	
NO	
SONS	
CONS	
-CONS	
E-CONS	
RE-CONS	
RE-CONS	
PRE-CONS	
PRE-CONS	
- PRE-CONS	
- PRE-CONS	
I - PRE-CONS	
N - PRE-CONS	
AN - PRE-CONS	
AN - PRE-CONS	
LAN - PRE-CONS	
PLAN - PRE-CONS	
PLAN - PRE-CONS	
PLAN - PRE-CONS	
D PLAN - PRE-CONS	
D PLAN - PRE-CONS	
OD PLAN - PRE-CONS	
OD PLAN - PRE-CONS	
JOD PLAN – PRE-CONS	
100D PLAN - PRE-CONS	
HOOD PLAN - PRE-CONS	
RHOOD PLAN - PRE-CONS	
RHOOD PLAN - PRE-CONS	
JRHOOD PLAN - PRE-CONS	
URHOOD PLAN - PRE-CONS	
JURHOOD PLAN – PRE-CONS	
OURHOOD PLAN - PRE-CONS	
30URHOOD PLAN – PRE-CONS	
BOURHOOD PLAN - PRE-CONS	
HBOURHOOD PLAN - PRE-CONS	
HBOURHOOD PLAN - PRE-CONS	
3HBOURHOOD PLAN – PRE-CONS	
IGHBOURHOOD PLAN - PRE-CONS	
EIGHBOURHOOD PLAN - PRE-CONS	
EIGHBOURHOOD PLAN - PRE-CONS	
VEIGHBOURHOOD PLAN - PRE-CONS	
NEIGHBOURHOOD PLAN - PRE-CONS	
I NEIGHBOURHOOD PLAN - PRE-CONS	
N NEIGHBOURHOOD PLAN - PRE-CONS	
'N NEIGHBOURHOOD PLAN - PRE-CONS	
ş	
WN NEIGHBOURHOOD PLAN - PRE-CONS	
ş	
ş	
ş	
ş	
ş	
ş	
ş	
ş	
ISH TOWN	
ş	
ISH TOWN	
ISH TOWN	
ISH TOWN	
CENTISH TOWN	
CENTISH TOWN	
CENTISH TOWN	
CENTISH TOWN	

Comment and Number	Date	Emeil or Box	Emeil or Box Name and Address	Relevant Policies, Action Taken	Reason for Non-Action
employees) will be displaced from the area through rising rents and property prices; and (b) that new jobs provided in any future redevelopment will not provide suitable jobs for local people; either they will not directly benefit, or the jobs provided will be low-value jobs in retail and hospitality.	09/04/15	Email	Tom Young		
We have asked, whether it is possible, through dever urban design, to accommodate businesses currently occupying industrial land within a higher density mixed use context? Such optimism is prevalent but ultimately does not address the fundamental problem, which is that there is currently no effective mechanism within the UK legislative and planning system to manipulate land values with a mixed-use context.	55.034				
50. Comments on the Draft Neighbourhood Plan (continued on next three pages)	09/04/15	Email	Gillian Tindall	Thanked 11/04/15	N/A

KENTISH TOWN NEIGHBOURHOOD PLAN - PRE-CONSULTATION COMMENTS 03 APRIL - 09 APRIL 2015

SSP2: Arctic Street has now been given more of a focus in the Plan. The entrance was closed by the Regis Road Estate management after an arson incident. Despite the best efforts of Camdon Council the management has retused to open up the gate, except for one brief interfude. However, when the area is developed for mixed use, the gate will be opened up. SSP1 Town Square has now been rewritten and divided into a policy and a project, tollowing comments from the consultation. The new maps help to clarify the policy and project. The proposed cycle lane is now deleted from the policy following comments from this and a previous consultation. A good example of the specific that has already happened is the achievement of an extra gate in and out of KT station rather than through the tube station. Given that the 1970s destruction of the original railway station should never have happened in the way it did, this has opened up an old pathway excellently. I would welcome a similar initiative - moded in the Draft p.40 -for a further out-of-hours entry from Friedeswide It goes without saying that I am basically very pro the KTNF. It is a great watchdog and former of opinion, and all credit to those who have got it off the ground and devoted so much time and energy to it. I hope, therefore that any criticisms I make of items in the current Draft will not be taken as a negative view of the whole. It is just that I do feel it is important for the Forum to target its efforts at specific and manageable goals. If it puts forward ideas that, in all the prevailing circumstances, are unrealistic or just too grand, it is less likely to be taken seriously by the Council.

165

Comment and Number	Date	Email or Box	Name and Address	Relevant Policies, Action Taken	Reason for Non-Action
Place, and also the suggested improvement of that rather pathetic cul de sac, which was cut short when the railway was built in the 1860s and has never recovered. I also agree that a lift in the station would be extremely welcome (other Overground stations with month of choice have have here and the product hourd	09/04/15	Email	Gillian Tindall	Getting Around Project 1: we have included Anglers Lane as a project because we hope that LB Camden will be encouraged to do something about the 'rat run' problem.	
In think, given the split lay-out of KT station, it would probably have to be two separate lifts.				SSP3 Car Wash Site: The reason this policy is included in the Plan is that the	
Regarding the notion of a 'Kentish Town Square' at the main road junction that is already graced by the caropy (p.33), this does seem to me over-optimistic as				owner of the site wants to develop it for mixed use. It is his right to apply to do so. Atter discussions with him we have written a policy that encourages	
better access to the stations, bener podeanieur crossings, would indeed be nice to have, but sight seems to have been lost of the fact that this sort, with two maior				use of the size in weeping minute surrounding area. GO2 Falkland Place: Recently there	
roads feeding in to the busy High Street from the north. Leighton Road coming in on the east and Regis Road on the west, is one of the busiest junctions in				was a consultation about improvements in Falkland Place. Following the NP consultation, we	
conduct, and anot or a complete retrink or conduct roads and banning of cars, which is not going to happen in the forseable future, it is going to remain so. Already, at least thirty years ago or more, Camden Council was looking desperately for a way of making KT High Street one-way like Camden Town, and I well recall the chief Planning Officer of that time saying to				housing development in the garden housing development in the garden area. This was universally turned down, partly because the garden has become a much needed 'dog poo' area where local people exercise their dogs and partly because the people	
me in the course of a chat "we've tooked and tooked and it's just not possible." Similarly, a few years later, they tooked tong and hard for a way to make a bus tane, only to realise that, given the width of KT High street, this was out of the question too. In these dircumstances, the Draft suggestion that "a north-south bicycle lane' should be added to this already intensely crowded and complex stretch of roadway is pie-in-the-sky.				who live opposite contt want to rook out on thouses.	
In contrast, the suggestion (p.34) of opening up a pedestrian plus cycle-way from dead-end Regis Road through to Arctic Street and Spring Place is an excellent one. As you indicate, for several years, once	-				

-	l
2	l
201	l
N	l
1.2	l
_	l
_	l
	ł
-	l
09 APRIL	l
-	
4	ļ
	ŀ
с я –	ĺ
0	
-	ļ
	l
	ł
APRIL	l
~	l
I	l
0	l
-	l
đ	l
-	l
2	I
1	I
0	l
	I
cn .	l
- C.	ł
-	I
~	i
	l
ш.	l
-	ł
2	ſ
-	l
~	l
-	ī
0	ĺ
12	t
U	l
-	L
z	t
~	ł
0	l
—	t
-	ŧ.
-	l
ч.	l
-	l
1.1	ł
_	I
	l
	ł
so.	l
-	l
	I
5	ŝ.
ō	İ
ō	l
õ	
00	
E-CO	
SE-COI	
RE-COI	
PRE-COI	
PRE-CONSULTATION COMMENTS 03	
- PRE-COI	
- PRE-COI	
1	and the second s
1	and the second s
1	and the second s
AN - PRE-COI	and the second s
- AN-	l
- AN-	l
- AN-	
PLAN-	l
PLAN-	
PLAN-	
PLAN-	
PLAN-	
PLAN-	the second
PLAN-	the second
PLAN-	
PLAN-	the second
PLAN-	the second
PLAN-	the state of the local division of the local
PLAN-	the state of the local division of the local
PLAN-	the second
PLAN-	the state of the local division of the local
PLAN-	the state of the local division of the local
PLAN-	the state of the local division of the local
PLAN-	the state of the local division of the local
PLAN-	the state of the local division of the local
PLAN-	the state of the local division of the local
EIGHBOURHOOD PLAN -	the state of the local division of the local
EIGHBOURHOOD PLAN -	
NEIGHBOURHOOD PLAN -	
NEIGHBOURHOOD PLAN -	
N NEIGHBOURHOOD PLAN -	
N NEIGHBOURHOOD PLAN -	
N NEIGHBOURHOOD PLAN -	
N NEIGHBOURHOOD PLAN -	
N NEIGHBOURHOOD PLAN -	
N NEIGHBOURHOOD PLAN -	
N NEIGHBOURHOOD PLAN -	
I TOWN NEIGHBOURHOOD PLAN -	
I TOWN NEIGHBOURHOOD PLAN -	
I TOWN NEIGHBOURHOOD PLAN -	
I TOWN NEIGHBOURHOOD PLAN -	
I TOWN NEIGHBOURHOOD PLAN -	
I TOWN NEIGHBOURHOOD PLAN -	
I TOWN NEIGHBOURHOOD PLAN -	
NTISH TOWN NEIGHBOURHOOD PLAN -	
TISH TOWN NEIGHBOURHOOD PLAN -	
CENTISH TOWN NEIGHBOURHOOD PLAN -	
NTISH TOWN NEIGHBOURHOOD PLAN -	
CENTISH TOWN NEIGHBOURHOOD PLAN -	

KENTISH TOWN NEIGHBOU	JRHOOD P	LAN - PRE	-CONSULTATION	KENTISH TOWN NEIGHBOURHOOD PLAN - PRE-CONSULTATION COMMENTS 03 APRIL - 09 APRIL 2015	IL 2015
Comment and Number	Date	Email or Box	Email or Box Name and Address	Relevant Policies, Action Taken	Reason for Non-Action
Hegis Road was built on the old railway land, one used to be able to get through that way: the opening should never have been shut off. Its reinstatement would go some way toward undoing the damage to the shape of Kentish Town that occurred when the Midland Railway first came through it. Might it be worth asking the Council to explain why they haven't attended to this before, as there may be some reason that reeds discussing?	09/04/15	Email	Gillian Tindall		
On the subject of traffic, there is, by the way, a misunderstanding in the Draft regarding Anglers Lane (p.50). It is not, as stated, a 'rat run' which implies a short-cut, but a necessary half-left turm for traffic coming east along Prince of Wales Road and needing to go north, because there is a prohibition on a left-turm at the junction with the High Street. The only alternative is the right-hand turn across the traffic in P of W Bood and horth deviation of Castle Bood har					

KENTISH TOWN NEIGHBOURHOOD PLAN - PRE-CONSULTATION COMMENTS 03 APRIL - 09 APRIL 2015



Comment and Number	Date	Email or Box	Name and Address	Relevant Policies, Action Taken	Reason for Non-Action
And while on the subject of care, what has the Draft got against the harmless and useful car-wash (p.38)? This is a modest and well-used amenity of exactly the sort that should not disappear from a High Street. It occupies, as such places usually do, a piece of marginal tend (in this case ex-railway land), and I can't imagine why it is regarded as an 'eye-sore' when it has no frontage of its own on the street. If you are not careful, I shall start a petion to save it! And the same applies to the Veolia depot for the Council refuse forries. Districts need these useful, unglarmorous speces. I am all for vest-pocket house-building schemes on sites that are derelict or under-used, but that does not apply to either of these sites.	09/04/15	Email	Gillian Tindall		
Finally, and pursuant to this, may I make a radical suggestion regarding Falkland Place? Falkland Place, till a bomb or two fell there during the war, was a pedestrian way lined with small houses all along on both sides and should have been reinstrated as that after the war. Had it been, it would now be regarded as an even more desirable habitat than Leverton Street. It wasn't rebuilit; partly because all Councils then were taking a long time to get round to any rebuilding, and partly because there was a dreadful County-of-Londonish klea hovering in the air that peringips the whole of KT should be slum-cleared Such was the zeitgeist of the times. By the time the Council got round to rebuilding, (late 1980s, I think) some local people had turned the bomb site into a rough-and-ready garden, and you can imagine the sentimental tuss there was about keeping it. But the fact of the matter is, that 'garden' in FP has never, ever been much used: it is slightly sinister and out-of-the-way. Even the playground has not proved as useful as it was thought it would be, and has suffered a lot from vandalism. One probably canVshouldn't get rid of the playground. But how about a modest run of small town houses on the unused 'garden' opposite?					

10	
~	
ò	
2015	1
=	
<u> </u>	
Ω.	
٩	
~	
-	
1	
· ·	
⊒.	
m	
ñ.	
1	
2	1
0	
-	
S	
z	ļ
ш	
Σ	1
5	
5	
×	1
0	
z	1
ō	
Ĕ	
5	
2	1
5	
-	
S	1
z	1
0	
õ	
Υ.	
ш	
쁥	
PRE	
- PRE	
V - PRE	
AN - PRE	
-AN - PRE	
PLAN - PRE	
PLAN - PRE	
D PLAN - PRE	
OD PLAN - PRE	
00D PLAN - PRE	
HOOD PLAN - PRE	
RHOOD PLAN - PRE	
JRHOOD PLAN - PRE	
DURHOOD PLAN – PRE	
30URHOOD PLAN - PRE	
IBOURHOOD PLAN - PRE	
<i>iHBOURHOOD PLAN – PRE</i>	
IGHBOURHOOD PLAN – PRE	
EIGHBOURHOOD PLAN – PRE-CONSULTATION COMMENTS 10 APRIL – 17 APRIL 20	
NEIGHBOURHOOD PLAN - PRE	
NEIGHBOURHOOD PLAN – PRE	
/N NEIGHBOURHOOD PLAN - PRE	
WN NEIGHBOURHOOD PLAN - PRE	
OWN NEIGHBOURHOOD PLAN – PRE	
TOWN NEIGHBOURHOOD PLAN - PRE	
1 TOWN NEIGHBOURHOOD PLAN – PRE	
SH TOWN NEIGHBOURHOOD PLAN - PRE	
ISH TOWN NEIGHBOURHOOD PLAN – PRE	
ITISH TOWN NEIGHBOURHOOD PLAN - PRE	
ENTISH TOWN NEIGHBOURHOOD PLAN - PRE	
(ENTISH TOWN NEIGHBOURHOOD PLAN – PRE	
KENTISH TOWN NEIGHBOURHOOD PLAN - PRE	
KENTISH TOWN NEIGHBOURHOOD PLAN - PRE	

Comment and Number	Date	Email or Box	Email or Box Name and Address	Relevant Policies, Action Taken	Reason for Non-Action
 I live just outside your footprint but use KT on a daily basis. Document looks excellent. Regret not having time to read all as going away. However a few points I hope will be incorporated: 	10/04/15-	Library Box	Nori Howard	D1; Shopping & Working Project - Design of Shop Windows	Viewing Corridor to St Paul's: It is not necessary to add this to the map because all developers are well aware of the restriction.
 Indicate Viewing Corridor: from Hampstead Heath to St Paul's (Hidge) as it will affect height of development is restrictions (see LDF 					Estate Agent Boards; Christmas Lights etc:
Camden have been so stack in enforcing unauthorized					relevant to the Plan, the main purpose of which is
changes to fenestration above all shops in Kentish Town Road - much more can be done to stop this					land use and development. Kentish Town Road
unsympathic erosion a) through enforcement b) publicieion proof design principles is advice					Action could take up some of these points.
3. a blanket withdrawal of Estate Agents boards on Kentish Town Road and Fortess Road. Most boards					

KENTISH TOWN NEIGHBOURHOOD PLAN - PRE-CONSULTATION COMMENTS 03 APRIL - 09 APRIL 2015





Comment and Number	Date	Email or Box	Name and Address	Relevant Policies, Action Taken	Reason for Non-Action
52. Congratulations on a well presented, well researched document. In general I support your aims but I do not want to see the carwash developed. It provides a valued amenity and could be improved visually without undue cost. Also: if I were a councillor I would appreciate some idea of your priorities either in terms of what is the most important or what is the most important or what is the most important.	10/04/15-	Library Box	Richard Lansdown	SSP3 Car Wash Site: The reason this policy is included in the Plan is that the cwner of the site wants to develop it for mixed use. It is his right to do so when applying. After discussions with him we have written a policy that encourages use of the site in keeping with the surrounding area.	Priorities: There are no specific priorities in the Plan because it all depends on when a developer comes forward. KTNF will be looking at the development of SSP1 Town Square as soon as possible.
53. Dear North Carroen Neighbourhood Fora. Nancy Mayo of Redington and Frognal Community Group and Lof Hampstead Neighbourhood Forum would like to arrange a meeting with the Tree Officers at Camden to discuss the Carrden Local Plan. The re-writing of our local Ocnservation Area statements and our own Local Plans. We think it would be useful to talk through how our local plans can help support the Tree Officers in protecting important trees and green corridors in our areas; supporting their case when for example planning applications refused by Camden go to appeal, or when section 106s are formulated. We'd like discuss with them what is important to us in regards to trees in private gardens which support a fol of the biodiversity in north London, the threats to them that we see, and how we can all work together on increasing carropy cover - as in the London Plan. The Tree Officers are very happy to meet with us, and it seriopy cover - as in the London Plan. The Tree Officers are very happy to meet with us, and it seriopy cover - as in the London Plan. The Tree Officers are very happy to meet with us, and it seriopy cover - as in the contact details of your carropy to meet who are together. I have suggested that we meet forwards the card of the day to make it easier for those who are working, and that we'd like to meet up sconer after than late. I apologise for not knowing the contact details of your committee members who are responsible for bodiversity/theosefores spaces, and would be really grateful if you could pass this email on to the person/people whom you think most appropriate with regards to trees. We can then see which day is most suitable for those who would like to attend. Those who have already written their local plans and had contact with inspectors can also be of help to those and had contact with inspectors can also be of help to those of us who are a bit further behind.	10/04/15	Email	Vick Harding	GO3 Thanked 14.04.15	Trees: Invitation not taken up because the proposals, although good, go beyond the scope of the Plan.

KENTISH TOWN NEIGHBOURHOOD PLAN - PRE-CONSULTATION COMMENTS 10 APRIL - 17 APRIL 2015

Comment and Number	Date	Email or Box	Email or Box Name and Address	Relevant Policies, Action Taken	Reason for Non-Action
54. I am generally in support of the policies in the draft plan, particularly those that aim to improve access and safety for cyclists and pedestrians. I also agree with the suggested improvements to the area adjoining KT tube station and to the preservation of the view of the Heath from the canopy.	10/04/15	Email	Mary Goyder	D1; GA; SSP1; SSP2; Housing; SSP7; Shopping & Working Project Thanked 14/04/15 Support noted for D1; GA; SSP1; SSP2 cycling.	A Community Land Trust has been considered but is a different initiative to the Plan. It is something that could be set up by another group in the future.
However I would raise the following points for consideration. 1. In view of the fact that "affordable" rents as currently defined are not in fact possible for many low paid workers to afford, the plan should aim to retain existing lower cost housing (such as that currently provided by the Council and most housing associations) and encourage the development of lower cost housing, for example via self-build schemes, or any other means possible. 2. Has the option of a community land trust been explored? This would provide lower cost options and				Housing: The Plan mentions affordable housing throughout. The Plan Glossary states: "Affordable Housing: Social-attardable rented and intermediate housing provided to eligible households whose needs are not met by the market. Eligibility is determined with regard to local incomes and local house prices. Attordable housing should include prices. Attordable housing should include provisions to remain at an affordable price for future eligible households or for the subsidy to be recycled for alternative affordable	Shopping & Working Project: the Project text does not discriminate or threaten cheaper shops (and it's not only 'cheaper' shops that need to be improved). It will help shops to improve their frontage with CIL funds – therefore the customer tootfall should improve.

APPENDIX 15

housing provision. Affordable housing does	not include low cost merket housing."	Camden Council's requirement in a	major development (50 homes or more)	s for 50% affordable housing, of which	50% is social-affordable rented housing	and 40% intermediate housing.	Therefore, whenever the Plan	supports affordable housing, it is	supporting social-rented housing as			SSP7: As a result of this consultation,	alternative accommodation for CAB,	CLC and Voluntary Action Camden	has been added to the policy.	22			
hous	not in	3	majo	is for	60%	and	F	ddns	supp	well.		SSP	alter	CIC	has				
the future increase in land value would be retained for	the public good. See link for information.	The plan should ensure that the redevelopment of	2 Prince of Wales Road is accompanied by	replacement accommodation for the CAB and	Camden Law Centre. These are important local	services and need to be in a convenient location close	to public transport (though not necessarily at the same	location as at present).	Whilst shop fronts covered in posters may be less	attractive than others, I don't consider the ones in	Kentish Town Road to be "unfriendly and	discouraging* as the plan does. The policy described	as a CIL priority would appear to discriminate against	the cheaper shops that are an important resource to	lower income residents and could lead to a further	decline in the diversity and extent of the shopping	area.		

Comment and Number	Date	Emeil or Box	Name and Address	Relevant Policies, Action Taken	Reason for Non-Action
55. [continued on next three pages] We are the only current residents actually living on Wolsey Mews, as opposed to in buildings with access from Wolsey Mews, as opposed to in buildings with access from Wolsey Mews, as opposed to in buildings with access from Wolsey Mews, and have yet to have melt anyone in relation to this consultation – however we are very excited about all of the plans relating to the changes in Kentish Town and supportive of all of them. That being said we would like to suggest some changes to the plans for Wolsey Mews. Kontish Town could certainly use an overflow from the main high street, and we would welcome more business use, retail, restaurant or other on North or South Wolsey Mews, or residences. We also think that adjusting the contra-flow to the other and young the main high street. We watch every day the many children and young tamiles who use Wolsey Mews to walk up to Kentish Town Primary. We watch every day the many children and young tamiles who use Wolsey Mews to walk up to Kentish Town Primary. We watch every day the many children and young tamiles who use Wolsey Mews to walk up to Kentish town Primary. Town Primary. We watch every evening the many children and young tamiles who use Wolsey Mews to walk up to Kentish town Primary. Town Primary. We watch every evening the many children and young tamiles who use furgitated they can't access the high street of the plub and we would the their pleasure to the watch many many drivers go down Wolsey Mews at high speeds to avoid jams on the high street of who are furgitated they can't access the high street of who are furgitated they can't access the high street of who are furgitated they can't access the high street of who are furgitated to avoid jams on the high street of the high street. In particular forries use the street with a very high frequency.	11/04/15	Email	Affred Chubb & Floria Deans	Thanked 14/04/15 SSP6: Following this consultation, pedestrianisation of Wolsey Mews was considered but was not seen as teasible because of the increased traffic that would be rerouted onto Kentish Town Road, including cycles, However, the widening and improvements of pavements in Wolsey Mews has been added to the Policy. Cycle lanes and more traffic lights in Kentish Town Road would not be viable. Traffic is already snarled up and cycle lanes and more traffic lights would slow it down even more. The addition of trees is already included in the Policy.	VIV

10	
-	
0	
õ.	
_	
~	
ш.	
•	
-	
<	
~	
-	
-	
· •	
1	
_	
~	
ш.	
0	
-	
< <tr></tr>	
-	
0	
_	
<u> </u>	
10	
U 1	
-	
-	
~	
ш	
-	
>	
=	
~	
-	
0	
~	
0	
-	
~	
-	
0	
≤	
-	
-	
<.	
-	
· ·	
_	
-	
ŝ	
_	
z	
z	
S	
Sov	
çon	
-CON	
E-CON	
RE-CON	
RE-CON	
PRE-CON	
PRE-CON	
- PRE-CON	
- PRE-CONSULTATION COMMENTS 10 APRIL - 17 APRIL 2015	
N - PRE-CON	
N - PRE-CON	
AN - PRE-CON	
AN - PRE-CON	
LAN - PRE-CON	
PLAN - PRE-CON	
PLAN - PRE-CON	
D PLAN - PRE-CON	
D PLAN - PRE-CON	
OD PLAN - PRE-CON	
JOD PLAN - PRE-CON	
00D PLAN - PRE-CON	
HOOD PLAN - PRE-CON	
HOOD PLAN - PRE-CON	
RHOOD PLAN - PRE-CON	
IRHOOD PLAN - PRE-CON	
URHOOD PLAN - PRE-CON	
JURHOOD PLAN - PRE-CON	
OURHOOD PLAN - PRE-CON	
30URHOOD PLAN – PRE-CON	
BOURHOOD PLAN - PRE-CON	
HBOURHOOD PLAN - PRE-CON	
HBOURHOOD PLAN - PRE-CON	
GHBOURHOOD PLAN - PRE-CON	
IGHBOURHOOD PLAN - PRE-CON	
EIGHBOURHOOD PLAN - PRE-CON	
IEIGHBOURHOOD PLAN - PRE-CON	
NEIGHBOURHOOD PLAN - PRE-CON	
NEIGHBOURHOOD PLAN - PRE-CON	
N NEIGHBOURHOOD PLAN - PRE-CON	
IN NEIGHBOURHOOD PLAN - PRE-CON	
IN NEIGHBOURHOOD PLAN	
WN NEIGHBOURHOOD PLAN - PRE-CON	
IN NEIGHBOURHOOD PLAN	
WN NEIGHBOURHOOD PLAN	
WN NEIGHBOURHOOD PLAN	
WN NEIGHBOURHOOD PLAN	
WN NEIGHBOURHOOD PLAN	
H TOWN NEIGHBOURHOOD PLAN	
SH TOWN NEIGHBOURHOOD PLAN	
ISH TOWN NEIGHBOURHOOD PLAN	
TISH TOWN NEIGHBOURHOOD PLAN	
TISH TOWN NEIGHBOURHOOD PLAN	
TISH TOWN NEIGHBOURHOOD PLAN	

Comment and Number	Date	Email or Box	Name and Address	Relevant Policies, Action Taken	Reason for Non-Action
morning) meet - cars coming down Islip street & cars coming off the high street	11/04/15	Email	Alfred Chubb & Fiona Deans		
It's pretty horrendously dangerous: However there's a really simple solution (which is pretty bad for us as we wouldn't have access to our house)					
- Pedestrianise Wolsey Mews - North and South					
 keep access onto Islip from the high street divert Islip southbound traffic onto Hammond 	-				
Street and they would then turn right onto Gaisford to out back on the high street	2				
There IS still a pub on Gaisford/Hammond in the					
Lion and the Unicom – but the general public drinking					
outside have an area to sit in ensconced by hedges					
and there's a very significant pavement space					



<u>173</u>

Comment and Number	Date	Email or Box	Name and Address	Relevant Policies, Action Taken	Reason for Non-Action
 Personal safety of pedestrians is prioritized such that temporary obstacles on tootways are cliscouraged. The women's centre has wheel chair access as does the red windowed building on the corner and both have lifts capable of taking wheelchairs to the first floor - but no wheelchairs can approach either building in safety. Equally now that there are children under the ages of 3 living on Wolsey Mews and with the atorementioned school children walking or scooling - especially with forries riding the pavement (which only goes down one side of the street anyway and therefore cannot accommodate pedestrian traffic in both directions (currently someone will step into the street) it's a bit of a mess. 	11/04/15	Email	Alfred Chubb & Fiona Deans		
http://assets.highways.gov.uk/specialist- information/guidance-and-best-practice-dda-complianc e/Highways_Agency_DDA_Compliance_Programme Design_Compliance_Assessment_Guide_DDA_Train ing_Spring_2010.pdf					
Finally since we have lived here we have stopped two burglaries at No. 26 and talled to stop one (at no. 17), we have witnessed people defecating and urinating in Wolsey Mews and we have seen groups of secondary school kids playing dice and once setting rubbish on fire. There's a high degree of fly tipping and in part that's due to the fact that the rubbish collection is infrequent - probably three weeks in four - that's not your responsibility and we've taken it up with Veclia. However what it does mean is that the general sense of the road is that it is a neglected rubbish strewn alley. The council for instance have left quite a degree of building materials scattered next to the disused garages which now block the pavement and are too heavy to move. The directive to transform the use of Wolsey Mews is precisely supposed to improve this – however I'm					

2015	
APRIL 3	
17	
PRIL -	
IO A	
COMMENTS 1	
Ň	ŀ
LTATI	
ONSU	
RE-C	ŀ
1	
LAN	l
100D P	
ŝ	ŀ
GHBO	
NEIG	
TOWN	
ENTISH	
¥	

Comment and Number	Date	Email or Box	Name and Address	Relevant Policies, Action Taken	Reason for Non-Action
not sure that without some trees and an improved pavement and/or change of use (bicycle traffic only) - i don't think that this behaviour will change which isn't really going to help engage new businesses to move into the road. I hope some of this is helpful and doesn't sound hysterical – as the only person fully on the street in question day and night i'm pretty much the only witness who can make comment. I love Wolsey Mews and I love what you want to do to it. I welcomed and supported the changes of use to the garages and I've tried to work with the women's centre to help them accommodate the new architects. Both my wife and I have started and run successful technology and media businesses from start-up to full growth and we know what we'd expect in either of those cases. We'd love to encourage more start-up / tech businesses on this road.	11/04/15	Email	Alfred Chubb & Fiona Deans		
 56. [On the next three pages are scanned copies of a letter sent by Historic England – Statutory body.] Dear Caroline Thank you for your consultation on the Kentish Town Neighbourhood Plan and please see the attached letter for our comments. Kind Regards Melanie 	13/04/15	Letter	Melanie Millward Archaeology & Historic Places National Planning & Conservation Historic England London Planning London Planning	Support for Policies D1 , SW2 and SW3 noted. D3 : use of materials has been clarified in the Plan. following this Consultation. Design Guidance – there is design guidance in this policy and it includes local character in the policy and it includes local character in the policy includes the following this Consultation the policy includes the following lines: "Given the significance of this policy, a Design Review is required to be undertaken on major schemes to help to develop exceptional design quality."	D4: Carnden's Local List was adopted in January 2015. It will not be updated for some years. KTNF wanted the eight buildings in this policy to have the same amount of protection and recognition as those on the Local List. It would be too risky to wait until the next Local List update. If this Policy became a Project (presumably that is what is meant by "an action point"?) it would not have the same force as a Policy. Map: A map showing all buildings of merit and designated heritage assets proved to be too complex.



Miss Caroline Hill Chair Kentish Town Neighbourhood Forum 13 Leverton Street London NWS 2PH Our ref: Your ref: Telephone

Fax

HD/P5008/21

0207 973 3783

020 7973 3792

13 April 2015

Dear Caroline

re: Draft Kentish Town Neighbourhood Plan and SEA

Thank you for your recent email to English Heritage inviting comments in respect of the submitted Kentish Town Neighbourhood Plan.

The Government through the Localism Act (2011) and Neighbourhood Planning (General) Regulations (2012) has enabled local communities to take a more pro-active role in influencing how their neighbourhood is managed. The Regulations require English Heritage, as a statutory agency, be consulted on Neighbourhood Plans where the Neighbourhood Forum or Parish Council consider our interest to be affected by the Plan. As English Heritage's remit is advice on proposals affecting the historic environment our comments relate to the implications of the proposed neighbourhood plan for heritage assets. Accordingly, we have reviewed your document against the National Planning Policy Framework (NPPF) and its core principle that heritage assets be conserved in a manner appropriate to their significance so they can be enjoyed for their contribution to the quality of life of this and future generations.

We do not wish to comment in great detail but can offer the following observations and suggestions for consideration in respect of clarifying compliance with the NPPF and local policy and developing a robust neighbourhood plan.

General Comments

We are pleased to note the emphasis on heritage within the plan, particularly through Core Objectives 1 and 2 and their supporting policies, and the identification of a local policy for the protection of the view to Parliament Hill.

> Historic England, 1 Waterhouse Square, 138-142 Holborn, London ECIN 237 Telephone 020 7973 3700 Facsimile 020 7973 3001 HistoricEngland.org.uk

Stonewall

Please note that historic England operates an access to information policy. Commondence or information which you send us may therefore become publicly available. APRIL 2015 1 PRE-CONSULTATION COMMENTS 10 APRIL -KENTISH TOWN NEIGHBOURHOOD PLAN - We note the concerns in respect of supporting the retail core of the High Street and support the intention to promote improvements to street frontages and local character and distinctiveness. Overall the Plan appears clear and comprehensive we do however have some observations and suggestions you may wish to consider.

Generally you might wish to consider some minor alteration to the layout as certain policies, for example SSP9 Small Sites and Infill Development (page 47) may have wider application than simply those specific sites identified. Also within the Shopping and Working Project (page 49) sections a and b are written as design policies and might be more appropriately identified as policies.

Page 17; although much of the plan area is not within a conservation area, the principal retail core of Kentish Town Road has considerable local character and a good collection of late Victorian and Edwardian shopping parades. Although requiring signage and shopfront improvements these provide a strong sense of enclosure of the main shopping street. As such we would suggest the Neighbourhood Forum work with the Council to assess and potentially include the proposed non-designated heritage assets to the local list and to analyse those elements which positively contribute to local character. You may wish to consider, in developing design guidance to consider this in respect of predominant form and massing, for example the need to reinforce the linear nature of the High Street, or scale of historic residential areas within the Plan area, and to consider how the rear of the retail streets relate to the wider area (possibly linked to Policy SSP9).

We would suggest that where policies indicate a need for proposed developments to be 'in keeping with the surrounding area' that local/historic character is included alongside scale and massing, particularly within the Site Specific Policies. Local character should also be reflected and enhanced in the choice of materials for public realm works.

The Plans policies are supported by Camden Councils existing policies and it may be helpful to include links to SPD's and relevant policies as an appendix.

We note the inclusion of a map of conservation areas and the proposed buildings of architectural merit (page 21). It would be helpful to include a more comprehensive map which encompasses existing buildings of merit, and designated heritage assets. This would assist in considering setting issues in relation to Site Specific Policies.

On the 1st April 2015 English Heritage will have split into two organisations with Historic England undertaking statutory activities relating to heritage (i.e. Listed Buildings, consultations on Neighbourhood Plans), as such and to avoid confusion we would recommend that all references within the document to English Heritage are changed to Historic England.

Policy Specific Comments

Policy D3 d, page 18 – The example within this sub section states that 'London Stock brick, if used must be of a precise match'; however it is not clear what the brick should be matching too. We assume that this policy seeks to discourage a default material choice of



Historic England, 1 Waterhouse Square, 130-142 Holborn, London EC1N 25T Telephone 020 7973 3700 Facsimile 020 7973 3003 HistoricEngland.org.uk Phose note that Historic England operates an access to information policy. Compondence or information which you send us may therefore become publicity available.





"stock brick", and to ensure development is contextual and materials reflect the immediate built context, and support local character. However, this requires clarification or relocating the example within the Policy text. It may be more appropriate to consider inclusion of an additional design guidance section or the creation of a clear link between this policy and the relevant design guide SPD by Camden Council.

Policy D4, page 20 – This policy states that eight buildings and features were omitted from the Camden Local List. We are pleased to note the Neighbourhood Plans intention to protect important buildings and structures of local character. However, we wonder if this might not be better dealt with as an action point rather than a policy to ensure that Neighbourhood Plan "policies" remain relevant in the event of additions to the list or partial adoption as locally listed buildings.

Conclusion

Our comments are intended to encourage a more beneficial Plan and we would hope that you find the comments and observations useful. We would of course be happy to provide further advice in respect of any of the above, or other, issues, if this is helpful.

Finally, it must be noted that this advice is based on the information provided by you and for the avoidance of doubt does not reflect our obligation to advise you on, and potentially object to, any specific development proposal which may subsequently relate to this or later versions of the Guidance, Appraisals and Management Plans, and which may have adverse effects on the environment.

Yours sincerely

15 millward

Melanie Millward Assistant Advisor – Historic Places: London E-mail: melanie.millward@HistoricEngland.org.uk

> Historic England, 1 Waterbouse Square, 138-142 Holborn, London ECIN 2ST Telephone 020 7973 3700 Facsimile 020 7973 3801 HistoricEnglandLorg.uk

Please note that Historic fingland operates an acteus to information policy. Correspondence or information which you send us may therefore become publicly available. Stonewall

1257a KT Hd. and have been made aware 15/04/15 Email Jo Reuben d plans for next door: ground floor / will remain relai unit, with 2x tbed flats on 2nd floor and a new 3rd floor at a new 3rd floor. A tbed flats on 2nd floor and a new 3rd floor. It is building back and add a new 3rd floor. It is building back and add a new 3rd floor. It is building back and add a new 3rd floor. It is building back and add a new 3rd floor. It is building back and add a new 3rd floor. It is building back and add a new 3rd floor. It is building back and add a new 3rd floor. It is building back and add a new 3rd floor. It is building back and add a new 3rd floor. It is building back and add a new 3rd floor. It is building back and add a new 3rd floor. It is building back and add a new 3rd floor. It is building back and add a new 3rd floor. It is building back and add a new 3rd floor. It is building back and add a new 3rd floor. It is building back and add a new 3rd floor. It is building back and building and all building and building and building and all building and building and building and all building and building and building and all building and building and building and building and building and building and building and building and building and all building and all building and all building and all building and buildi	Comment and Number	Date Email or	Email or Box Name and Address	Relevant Policies, Action Taken	Reason for Non-Action
The time to make any comments, this associated for the fact deat deat deat	57.1 live at 257a KT Hd, and have been made aware of proposed plans for next door; ground floor / besement will remain relai unit, with 2x 1bed flats on 1st floor. 2x 1bed flats on 2nd floor and a new 3rd floor providing a 3x bed flat. In order to achieve this they will extend the building back and add a new 3rd floor. I feel this will spoil such a beautiful building and all for the benefit of the freeholders GMS estates, who also converted the old Gingerbread offices (at 255 KT Hd) into 4x 1beds and 2x 2beds. The plans can be seen on the Camden planning page: Application Number2015/1286/P Site Address259 - 263 Kentish Town Road London NW5 2JT Application TypeFull Planning Pormission Type New Mixed Redevelopment Type New Mixed Redevelopment if you have the time to make any comments, this		Jo Reuben	Thanked and reason for non-action given 16/04/15	KTNF doesn't get involved with minor planning applications. This is a matter for KTRA and that group decided not to object to the application.

VV.

	NiA	
	Thanked. 16/04/15	CC3: Following this Consultation, The Leighton Arms is now included in policy CC3.
	Ross and Ann Fairley	
	Email	
	16/04/15	
regroour in Grown Place.	 Be. Re The Leighton Arms We have been residents of Kentish Town for 35 years and arm in full agreement with most of your points in 	the draft plan. We in Torriano Avenue and the top end of Leighton Ave have been battling plans to save our local, the Leighton, being decimated. Yes, yet another local pub bought by developers to make as much money as possible. They shut the pub garden and put their treate tables and anokers out onto the street hoping to build 2 luxury houses in the pub garden and put 5 residential flats above the pub. We have been successful in having planning permission turned down (40 people against none for) but are well aware they will be back. We would very much like to have our neighbour pub included as an asset of a community value which may give it some protection. Could it be included in the list of pubs you have drawn up 7 Or could you give us some advice 7 We would be happy to meet up with you to discuss the issues.

179

Ip 46-47 are scanned coples of a letter sent 17004/15 Letter Katherine Jones Ils on benaft of Thames Water - Statutory Indiani. Enter Katherine Jones Indiani. Indiani. Enter Savits Indiani. Indiani. Enter Savits	Comment and Number	Dete	Emeil or Box	Name and Address	Relevant Policies, Action Taken	Reason for Non-Action
Dear SirMadam, Plasse Ind our response to the above attached on behall of Thames Water Regards, Katherine Jones Planning Aministrator Planning Aministrator	59. [On pp.46-47 are scanned copies of a letter sent by Savills on behalf of Thames Water – Statutory body.]	17/04/15	Letter	Katherine Jones Savilis	Following this Consultation a section on Infrastructure and Utilities has been added to the infroduction in	NIA
Passe find our response to the above attached on cetal of Thames Water Regards, Katherine Jones Flanning Administrator Planning	Dear SinMadam,				the Plan.	
Regards. Katherine Jons Planning Administrator	Please find our response to the above attached on behall of Thames Water					
Laming Administrator	Regards,					
	(atherine Jones Planning Administrator Planning					

17 April 2015 15.04.17 L CB Can	nden Draft Kentish Town NP
Sent by email to:	secretaryatktnf@yahoo.co.uk
Dear Sir/Medam	
CAMDEN - KEN UTILITIES LTD	TISH TOWN NEIGBOURHOOD PI
Limited as Than	tilities Ltd (Thames Water) Property nes Water's appointed supplier. S chalf of Thames Water.
undertaker for Lo with the Town &	ware, Thames Water Utilities Ltd ndon Borough of Camden and an Country Planning (Local Planning) locument on behalf of Thames Wat
General Comme	nts on Sewerage/Wastewater Infr
	t should be co-ordinated with the ing infrastructure. Paragraph 156 of
"Local planning should include a wastewater"	authorities should set out stra strategic policies to deliver:
Paragraph 162 of	the NPPF relates to infrastructure a
infrastructure fo	authoritles should work with oth r water supply and wastewater ucture including nationally signi
'water supply, was that investment p introduction to this	lational Planning Practice Guidance stewater and water quality' and se lans of water and sewerage/wast section also sets out that "Adequi ble development" (Paragraph: 0

2015

APRIL

17

1

COMMENTS 10 APRIL

PRE-CONSULTATION

1

PLAN.

NEIGHBOURHOOD

TOWN

KENTISH

Offices and associates throughout the Americas, Europe, Ania Pacific. Africa and the Middle East. Series (UK) United. Charliest Sciences: Registered by RCS: A nationpary of Series pre-Registered in Englished as a series with data.

APPENDIX 15

APPENDIX 15

savills

Carmelle Bell E. cbell@savills.com DL: +44 (0)118 952 0503

Ground Floor, Hawker House 5-6 Napier Court Napier Road Reading RG1 5BW T: +44 (0) 118 952 0500 savills.com

LAN - COMMENTS ON BEHALF OF THAMES WATER

ty Services function is now being delivered by Savills (UK) Savills are therefore pleased to respond to the above

(Thames Water) are the statutory water and sewerage e hence a "specific consultation body" in accordance Regulations 2012. We have the following comments on ter:

rastructure capacity:

infrastructure it demands and to take into account the the National Planning Policy Framework (NPPF), March

ategic policies for the area in the Local Plan. This the provision of infrastructure for water supply and

and states:

her authorities to: assess the quality and capacity of and its treatment take account of the need for ificant infrastructure within their areas."

e (NPPG) published in March 2014 includes a section on ets out that Local Plans should be the focus for ensuring lowater companies align with development needs. The uate water and wastewater infrastructure is needed to 001, Reference ID: 34-001-20140306).





Specific Comments

Omission of a 'Infrastructure and Utilities' Policy

With the above points in mind it is important that developers demonstrate that at their development location adequate capacity exists both on and off the site to serve the development and that it would not lead to problems for existing users.

In some circumstances this may make it necessary for developers to carry out appropriate studies to ascertain whether the proposed development will lead to overloading of existing water & sewerage infrastructure. Where there is a capacity problem and no improvements are programmed, then the developer needs to contact the water company to agree what improvements are required and how they will be funded prior to any occupation of the development.

Thames Water would therefore recommend that developers engage with us at the earliest opportunity to establish the following:

- the developments demand for water supply and network infrastructure both on and off site and can it be met;
- the developments demand for sewage treatment and sewerage network infrastructure both on and off site and can it be met and
- the surface water drainage requirements and flood risk of the area and down stream and can it be met.

We therefore consider that there should be a section on 'Infrastructure and Utilities' in the Kentish Town Neighbourhood Plan which states:

"In line with Local Plan Policy DM1 (or as it may change), it is essential that developers demonstrate that adequate water supply and sewerage infrastructure capacity exists both on and off the site to serve the development and that it would not lead to problems for existing users. In some circumstances this may make it necessary for developers to carry out appropriate studies to ascertain whether the proposed development will lead to overloading of existing water & sewerage infrastructure. Where there is a capacity problem and no improvements are programmed by the water company, then the developer needs to contact the water company to agree what improvements are required and how they will be funded prior to any occupation of the development.

Further information for Developers on water/sewerage infrastructure can be found on Thamos Water's website at: <u>http://www.thameswater.co.uk/cps/rde/xchg/corp/hs.xsl/558.htm</u>

Or contact can be made with Thames Water Developer Services

By post at: Thames Water Developer Services, Reading Mailroom, Rose Kiln Court, Rose Kiln Lanc, Reading RG2 0BY:

By telephone on: 0845 850 2777;

Or by email: developer.services@themeswater.co.uk"

We trust the above is satisfactory, but please do not hesitate to contact me if you have any queries.

Yours sincerely,

CISTSPU

Carmelle Bell BA (Hons), MSc, MRTPI Planner

Comment and Number	Date	Email or Box	Name and Address	Relevant Policies, Action Taken	Reason for Non-Action
60. [continued on next three pages] My comments for consideration are as follows:	20/04/15	Email	Angela Koch	Pre-Application Consultation. Thanked and asked if she'd seen	A1 to A5 uses: Article 4 Direction is now in place on
 A) POLICY SW2 / SW3 Clarification would good: If retail relates to A1 uses 				Policy Curt Statement of Community Consultation. Reply from Angela Koch: Edide't Apolonias Eclastiv triad to do	all outgings in venuen Town Road, therefore any change sought, including from A1 to A2.5, would
only (Shops, Retail warehouses, Hairdressers, Undertakers, Travel and ticket agencies, Pet shops, Sandwich hars, Shrwronne, Domestic hire shops,				this too quickly. There is a lot of very good stuff in CC1.	have to go through a change of use planning
cleaners, Internet cafes.) then it should be added into the wording of the policy.				SW2, SW3: Following this Consultation. A1 Retail shops usage details have been added to Glossery	D2: The suggestions for D2 are remature. This policy
I suggest upper floors and basements are considered part of the potential high street offer (A1 to A5 uses and services) and as such supported through the KTNP.				Two storey buildings: This must be looked at on a case-by-case basis as applications come in, with	relates to future proposals. If and when proposals come forward, there will be intense scrutiny into design
B) We still have 2 storey high buildings along the high street and I propose that the KTNP supports the extension of these buildings as part of supporting more services, jobs and homes with great access to public transport within the plan area.				consideration to the regiment and signed the surrounding buildings. GO1: Following this Consultation. Maude Wilkes Estate, oft Leighton Road, is now included in this policy as	quamy. D2 / SSP2 / SSP3 / SSP4 / SSP8: These suggestions are useful but premature. In the future, when
C) I propose the inclusion of a policy relevant for all major applications that are coming forward along the following lines:				a Local Green Space. We have had discussions with the Housing Association and it will not be opened to the public because it is privately owned.	applications are being considered for these sites. Policy CC1: Statement of Community Consultation will kick in and all these matters
PRE-APPLICATION CONSULTATION: Applicants preparing Development Proposals for major development shall facilitate a proactive, early and meaningful engagement with residents and other stakeholders prior to submitting a planning application. Any subsequent planning application will detail this					will be discussed, as listed in the relevant Policy texts. CC1: In our public consultations there has been strong support for this policy as it stands.
work and indicate how the proposal has responded to comments from the community.					SSP9: We have looked at
Further, applicants are encouraged to submit as part of any planning application the following: a) Full colour drawings and detailed specifications of					The sile next to 65 Bartholomew Road, but it appears to be the entry into a private garden.

183

Comment and Number	Date	Email or Box	Name and Address	Relevant Policies, Action Taken	Reason for Non-Action
proposed main building designs and materials. b) An explanation of how on-site natural building materials and traditional locally sourced materials are reclaimed and reused in the new building structures c) An explanation of the thermal performance of the building and how renewable energy is harnessed in the development, for instance through passive solar gain, insulation and/or application of renewable energy technologies. All applicants are encouraged to seek practical and early advice from the Local Authority and the KTNF, d) How the provision of Sustainable Urban Drainage is achieved.	20/04/15	Email	Angela Koch		
Giving the significance of Policy D Site <i>[CH thinks this is D2]</i> the Local Planning Authority is strongly requested to apply for a National Design Review to help developing exceptional design quality. It is suggested to organise a well resourced design competition as part of this effort to achieve innovative design.					
Particularly for: POLICY D2 /SSP2/ SSP3/ SSP4/ SSP8					
EXAMPLE: CONTENT OF PRE-APPLICATION CONSULTATION ENGAGEMENT (based on work by CABE,2007) EXISTING STRUCTURES: How existing structures are retained. SCALE, BLOCK STRUCTURE AND URBAN GRAIN: How big the buildings and spaces would be (height, width and length) and how they respond to the surrounding street, plot and building pattern. LANDSCAPING: How open spaces will be treated to enhance and protect the character of a place and foster biodiversity. APPEARANCE: What the building and spaces will bok like: building materials, colour palette, fenestration, roofing and other architectural details.					

-	
_	ł
201	
CI.	i
••	
-	I
=	1
~	ł
÷.	l
25 APRIL	
-	ł
4	l
	I
un i	ł
2	l
	ł
1	
×.,	
_	1
	I
~	l
-	l
п.	1
-	I
4	l
-	ł
~	ł
-	1
	l
so.	
<u> </u>	
_	I
2	l
111	l
L L	l
5	l
-	ļ
5	I
-	l
6	
1	
LION C	l
-	l
2	I
=	ł
0	I
_	t
-	i
~	
~	l
	I
_	ł
-	I
_	
cn.	
<u> </u>	ł
~	
	ł
5	s
ō	ł
20	l
00	ł
20	ł
E-CO	ł
RE-CO	ł
RE-CO	
PRE-CO	ł
- PRE-CO	
- PRE-CO	
I - PRE-CO	
N - PRE-CO	a subject of the second s
AN - PRE-CO	
AN - PRE-CO	a subject of the second s
LAN - PRE-CO	a subject of the second s
PLAN - PRE-CO	a subject of the second s
PLAN - PRE-CO	a subject of the second s
D PLAN - PRE-CO	a subject of the second s
D PLAN - PRE-CO	a subject of the second s
OD PLAN - PRE-CO	a subject of the second s
DOD PLAN - PRE-CO	
00D PLAN - PRE-CO	a subject of the second s
100D PLAN - PRE-CO	
HOOD PLAN - PRE-CO	
RHOOD PLAN - PRE-CO	
JRHOOD PLAN - PRE-CO	
URHOOD PLAN - PRE-CO	
DURHOOD PLAN - PRE-CO	
OURHOOD PLAN - PRE-CO	
BOURHOOD PLAN - PRE-CO	
IBOURHOOD PLAN - PRE-CO	
HBOURHOOD PLAN - PRE-CO	
3HBOURHOOD PLAN - PRE-CO	
GHBOURHOOD PLAN - PRE-CO	
EIGHBOURHOOD PLAN - PRE-CO	
EIGHBOURHOOD PLAN - PRE-CO	
NEIGHBOURHOOD PLAN - PRE-CO	
NEIGHBOURHOOD PLAN - PRE-CO	
V NEIGHBOURHOOD PLAN - PRE-CO	
N NEIGHBOURHOOD PLAN - PRE-CO	
VN NEIGHBOURHOOD PLAN - PRE-CO	
MN N	
MN N	
MN N	
MN N	
TOWN N	
TOWN N	
TOWN N	
TOWN N	
TOWN N	
TOWN N	
TOWN N	
TOWN N	
TOWN N	
KENTISH TOWN N	
TOWN N	

	Date Email or Boy	Mumo and Address	Delevent Bolinies Antion Taken	Docent for New Article
SS: Why the SS: Why the 20, obsen, and how c transport everyone can squal terms r social What buildings r social What buildings r and the the buildings r and the How the error sources error sources		Angela Koch		

71, §189	rth af Dace Nace ty of e	e bar or sing cocus un.
-National Planning Policy Framework: §66, §71, §	POLICY GO1 The open space off Leighton Road lying just north of KT station is not identified in the Local Green Space Designation. It is suggested to designate this space based on the lack of other open spaces in vicinity of hughstreet and make it accessible to the public. Perhaps it could be explored if this land could be CPOed with help of CIL monies.	POLICY CC4 I disagree with insisting on A1 uses only. A3 (restaurant/cafe) or/and A4 (Public house, Wine bar of other Drinking establishment) and other 'socialising spaces' could provide an important community focus with a better financial sustainability in the long run. From my observation the shops are not well frequented and underperform their potential as social hubs.

2015	
APRIL	
- 25	
APRIL	
₽	
E	
COMMEN	
ž	l
멑	
¥.	
SU	
ž	
õ	
- PRE	
Ż	
2	
8	
ĕ	
ŝ	
ē	
품	
Ē	
ž	
1 TOV	
ENTISH	
КЩ	

Comment and Number	Date	Email or Box	Name and Address	Relevant Policies, Action Taken	Reason for Non-Action
POLICY SSP9: SMALL SITES AND INFILL DEVELOPMENT I propose to add a currently underused site next to 65 Bartholomew Road. It has the potential of providing a terminating view while fulfilling its function as part of Camden School for Girls.	20/04/15	Email	Angela Koch		
I hope these comments are considered useful. 61. A very clear well produced document.	22/04/15	Email	John Nicholson	Thanked	Basements: We have
I am particularly pleased to see Policy GA-CIL priority. This is an urgent need. The passenger statistics produced by both TfL and Thameslink both show huge increases in the numbers of passengers using the 2 KT stations and this can only increase with new housing developments in the area. These figures would back up this policy. I would like to see something to support and supplement Camden's existing policies on basement developments. The recent problems with the Gloucestar Arms site hitting the water table shows that the issue of basement building work is just as important here in KT as in neighbouring areas such as Hampstead. One of the problems that has been identified with basement developments is that structural problems with adjoining properties often do not come to light immediately but only after several years. I would like to see any permitted basement developments required to take out some form of insurance or bond like to see any permitted basement developments required to take out some form of insurance or bond to cover damage to neighbouring properties which might emerge say for up to 5 years after the works are completed. While Camden's existing policies may well prevent some of the more recent excesses, some developments will inevitably be given permission, sometimes after appeal and the adjoining properties would benefit from the protection of an insurance requiremt.				GA: Support noted for this policy.	discussed including a discussed including a Basements Policy in the Plan but, since this Consultation was sent out, Carnden Council's Basements policy was updated in July 2015 and is now much stronger. We decided that there was nothing extra we could add. We took advice and were told that it would not be in KTNF's remt to impose a demand for insurance or bond to cover third party damage.

KENTISH TOWN NEIGHBOURHOOD PLAN - PRE-CONSULTATION COMMENTS 18 APRIL - 25 APRIL 2015

Comment and Number	Date	Email or Box	Emeil or Box Name and Address	Relevant Policies, Action Taken	Reason for Non-Action
62. We are a group of parents of children in Carlton Primary School, who support strongly one particular proposal in the draft plan: the opening of a passage from Regis Road to Arctic Street. Such a passage - which used to exist - would	23/04/15	Email	Vesselina Newman	Thanked SSP2 Arctic Street opening: Support for policy noted.	N/A
This is significant, as at the moment the school of a mic- takes us 2 hours a day. We believe the Council should					
do something to improve our situation, since it was the Council who placed our children in this school for lack					
of any places in any other closer schools. In					
December 2014, we pennoned the Council with a letter regarding the short-cut access to the school via Regis					
Road, but the Council has not responded yet (the letter is attached (yi).					
Please let us know if -and how - we can support you					
on this specific point of your plan. If you succeed in organising a meeting with the Council on this issue.					

APPENDIX 15



187

	Date	Email or Box	Name and Address	Relevant Policies, Action Taken	Reason for Non-Action
64. Access to Green Space – Cantelowes prices for pitch hire exclude local community – especially younger people – pitch hire is £90phII Something needs to be done!	22-24/04/15	Box – KT Community Centre	Halima Begum	Spoke to Halima Begum in person (see in next column). Unfortunately this is not within KTNF's remit, but it should be brought to Camden Council's attention.	GO1: The football pitch is owned half by Camden and half by Open Play. 'Bankers' pay £5 each to book the pitch so local youth can't afford it and that's why they hang around estales with nothing to do. It's sightly cheaper if you join the membership but the pitch costs about £77 – still too expensive for local youths and local youth arouns.
65. Kentish Town is a great place to live. I have lived in KT for 18 years. My main concern is the KT Underground. There's no lift for disabled/parents with buggies. This is something that needs to be looked into.	20- 24/04/15	Bax - Samali Centre	Isahaq Abdikarım	Support for GA noted	
66. After going through the Plan I think it should be a key priority to push TFL to introduce lifts for all stations in the Kentish Town area / Camden. The stairs in Kentish Town Wesri are really not appropriate for families and those less able.	20- 24/04/15	Box - Somali Centre	Saida	Support for GA noted	N/A
67. I think more Houses should be built in Kentish Town by Carmden. [?Currents there seems] to be a great need for cheaper rented homes. Better lighting between Ragian Street and Inkerman Road Passage.	20- 24/04/15	Box - Samali Centre	Maryam	Housing: Comments noted. Policy SSP2 should improve this situation	Lighting: Not in KTNF's remit
68. The need for better access on a number of train station is also important. Currently I find it hard to take a buggy when travelling via Kentish Town West, Kentish Town Underground.	20- 24/04/15	Box - Somali Centre	Khatra Ahmod	Support for GA noted	

10	
-	
2015	
0	
14	
- 25 APRIL	
_	
=	
-	
0	
•	
1	
~	
LO .	
01	
64	
_	
=	
~	
ш.	
0	
ш.	
-	
~	
8	
-	
-	
cn .	
7 C -	
-	
2	
-	
111	
-	
-	
-	
2	
-	
0	
~	
0	
~	
-	
z	
-	
CD.	
≤	
-	
~	
-	
-	
· · ·	
_	
-	
-	
en.	
v ,	
~	
~	
\sim	
-	
~	
ŏ	
ŏ	
ŏ	
Ŭ L	
H-C	
RE-CO	
PRE-C(
PRE-CONSULTATION COMMENTS 18 APRIL -	
- PRE-C(
1	
1	
1	
1	
1	
1	
1	
1	
1	
1	
1	
1	
1	
1	
1	
1	
1	
1	
1	
1	
1	
1	
1	
1	
1	
1	
1	
1	
1	
1	
EIGHBOURHOOD PLAN - PRE-CO	
1	
1	
1	
1	
NEIGHBOURHOOD PLAN -	
1	
NEIGHBOURHOOD PLAN -	
N NEIGHBOURHOOD PLAN -	
VN NEIGHBOURHOOD PLAN -	
VN NEIGHBOURHOOD PLAN -	
VN NEIGHBOURHOOD PLAN -	
VN NEIGHBOURHOOD PLAN -	
VN NEIGHBOURHOOD PLAN -	
VN NEIGHBOURHOOD PLAN -	
VN NEIGHBOURHOOD PLAN -	
VN NEIGHBOURHOOD PLAN -	
VN NEIGHBOURHOOD PLAN -	
VN NEIGHBOURHOOD PLAN -	
VN NEIGHBOURHOOD PLAN -	
VN NEIGHBOURHOOD PLAN -	
VN NEIGHBOURHOOD PLAN -	
VN NEIGHBOURHOOD PLAN -	
VN NEIGHBOURHOOD PLAN -	
VN NEIGHBOURHOOD PLAN -	
VN NEIGHBOURHOOD PLAN -	
VN NEIGHBOURHOOD PLAN -	

.....

Comment and Number	Date	Emeil or Box	Name and Address	Relevant Policies, Action Taken	Reason for Non-Action
69. I would welcome the need to move the bus stop next to the Car Wash in Kentish Town High Street as it causes obstructionb due to lack of pavement space. I believe the amount of dog waste is out of control in parts of Kentish Town where you can't walk two feet without seeing dog mess on the street.	20- 24/04/15	Box - Somali Centre	Bura/cha Mohamoud	Support for SSP3 noted	Dog mess: not within KTNF's remit
70. Better access for disabled people at train station, in need of litts.	20- 24/04/15	Box - Somali Centre	Kaadiga Yusul	Support for GA noted	N/A
71. Lowed covers? (pavements) for those less able to walk.	20- 24/04/15	Box – Somali Centre	Said Guled	Lowered pavements: this will be taken into consideration for detailed design guidance in new developments.	MA
72. As I have elder family mambers who use the station, and have problems with the stairs, I champion the idea of installing lifts at the station for best convenience.	20- 24/04/15	Box - Somali Centre	Mohamed Gelle	Support for GA noted	NIA

APPENDIX 15

		APPENDIX 15
NJA	NJA	Through road: Not within KTNF's remit
Support for GA noted	Support for CC2 noted	Support for GA noted Policy GO1 Local Green Spaces: There have been consultations recently about improvements to Falktand Place. GO1 will help.
Ahmed Abailcarim	Quali Buracaale	Abdi Ahmed Ali
Box - Somali Centre	Box - Somali Centre	Box - Somali Centre
20- 24/04/15	20- 24/04/15	24.04.15
73. The idea of getting lifts installed into station is perfect for me and my family as they can't use the statis. I've seen other elderly people around the local station who find it difficult to use the stairs.	74. More Centre for young children to access after school and school holidays.	75. Step free stairs in Kentish Town Station. Through road would be nice between Kelly Street and Prince of Wales junction. Improvements to Falkland Place.

189

	Dete	Emeil or Box	Name and Address	Relevant Policies, Action Taken	Reason for Non-Action
	20-	Box -	Abdi Kadir	Support for GA noted	N/A
tson ov chain or chain	24/04/15	Centre		Decline in new businesses: Policies SW2; SW3 should improve this situation. SSP2: Community leisure facilities are included in the details of this policy.	

•	2
-	
2	
N	
=	
~	÷
1	
d.	τ.
n i	
Π.	
1	
÷.,	
_	
-	
٦.	
-	а.
۰.	1
n.	
1	
0	
••	
-	
2	
11	
5	
=	
2	
5	
-	
0	
z	Г
5	
•	
-	Ľ
α,	
-	
-	
-	
2	
-	
5	
5	
Ś	
5	
5	
50	
HE-COL	
HECON	
PHE-COP	
- PHE-COP	
- PHE-COP	
N - PHE-COP	
N - PHE-CON	
AN - PHE-CON	and the second s
LAN - PHE-CON	and the second s
PLAN - PHE-CON	and the second s
PLAN - PHE-CON	and the second s
U PLAN - PHE-CUP	and the second s
JU PLAN - PHE-CUP	and the second s
OU PLAN - PHE-CUP	and the second s
JOU PLAN - PHE-CON	and the second s
1000 PLAN - PHE-CON	and the second s
HOUD PLAN - PHE-CON	and the second s
THUOU PLAN - PHE-CON	and the second s
JHHUOU PLAN - PHE-CON	and the second s
URHOUD PLAN - PHE-COP	and the second s
JUHHOOD PLAN - PHE-CON	
SOURHOOD PLAN - PRE-COP	
BOURHOOD PLAN - PRE-COP	
TBUUHHOUD PLAN - PHE-CUP	
INBOURHOOD PLAN - PRE-CON	
GHBOURHOOD PLAN - PHE-COP	
IGHBOURHOOD PLAN - PRE-COP	
EIGHBOURHOOD PLAN - PRE-CONSULIATION COMMENTS 23 APRIL - 28 APRIL 2015	
NEIGHBOURHOOD PLAN - PRE-CON	
NEIGHBOURHOOD PLAN - PRE-CON	
N NEIGHBOURHOOD PLAN - PHE-CON	
IN NEIGHBOURHOOD PLAN - PHE-CON	
WN NEIGHBOURHOOD PLAN - PHE-CON	
WWN NEIGHBOURHOOD PLAN - PRE-CON	
UWN NEIGHBOURHOOD PLAN - PRE-CUR	
I UWN NEIGHBUUHHUUU PLAN - PHE-CUN	
IOWN NEIGHBOURHOOD PLAN - PHE-COP	
1 IOWN NEIGHBOUKHOOD PLAN - PHE-COP	
SH IUWN NEIGHBUUHHUUU PLAN - PHE-CUP	
SH IOWN NEIGHBOURHOOD PLAN - PHE-CON	
IISH IOWN NEIGHBOURHOOD PLAN - PHE-CON	
IIISH IOWN NEIGHBOURHOOD PLAN - PHE-CON	
NIISH IOWN NEIGHBOUHHOOD PLAN - PHE-CON	
ENIISH IOWN NEIGHBOURHOOD PLAN - PHE-CON	
KENTISH TOWN NEIGHBOUKHOOD PLAN - PHE-CON	
KENTISH TOWN NEIGHBOURHOOD PLAN - PHE-CON	
KENIISH IOWN NEIGHBOURHOOD PLAN - PHE-COP	
KENIISH IOWN NEIGHBOUKHOOD PLAN - PHE-CON	

Comment and Number	Date	Email or Box	Name and Address	Relevant Policies, Action Taken	Reason for Non-Action
77A. I am from Gospel Oak Regeneration area next door. We urgently need to talk about border areas BEFORE deadline for comments, eg Fri or sat.	23/04/15	Email	Dinah Gallop GONAG Gospel Oak neighbourhood action group	Thanked and asked for written comments (see below).	N/A
77B. [Comment continues on next two pages] Please see attached. We have only just become aware of the geographical extent of this plan. We would like to med, Elaine Grove and Oak Village Residents' Association This is a response to the draft Kentish Town Plan from Elaine Grove and Oak Village Residents' Association (EGOVRA) We have been active in the preparation of plans for the neighbouring Gospel Oak Regeneration area. I have copied this response to Geospel Oak Neighbourhood Action Group, a coordinating body for many groups in the area. First of all let us congratulate you on the production of the plan which obviously involved a huge amount of work. As the plan area adjoins the Gospel Oak Regeneration area, including part of the KTNF area, as business does not identify with ward boundaries. Discussion with us in this area is easential so a relationship between plans for both areas is established. There is also a Gospel Oak Business Group which covers a wider area than the discussion with this group is also important. Most of the land in the GORA is owned by Camden Council amaking the discussion housing stock, the council amaking the discussion housing to business.	27/04/15	Email	As above	Thanked and said a meeting will be arranged. SSP2 Community Factifities: KTNF has not specified a dedicated space for other faiths. When development cornes forward on these sites we will discuss the use of community facilities. Community from this Consultation, the Plan now has a map showing possible communication links through the Regis Plan now has a map showing possible communication links through the Regis Plan now haven't shown similar for the Murphy site because there are no plans for development here at the present time. D2: green route to Gospel Oak is specifically mentioned in the Plan	SSP8 Veolia Site: in the Plan the development of this site is specified as a mainly C3 residential-led mixed use scheme. L B Camden has approved this because housing is badly needed. However, this policy is looking to the future. Camden doesn't have plans for developing the site in the near future. SSP2 Kentish Town Industry Area: the Plan provides for workshops and workspaces suitable for small businesses and start- ups on both the Murphy and Regis Road sites.

Comment and Number	Date	Email or Box	Name and Address	Relevant Policies, Action Taken	Reson for Non-Action
Considerable intensitication is therefore planned including the building of up to 700 more homes in the area between Mansfield Hoad and Owerns Creacent, More than 250 of these already have planning permission. Sadly this has included the comolition of workshops and the soling off of land in the area leading to a considerable reduction in employment spaces. And whilst housing plans have been given priority, plans for community and commercial facilities to revitalise the area and to serve the growing population have yet to emerge. Thus there is the real danger of a domilory town being created to the west of the KT area, an undesirable development for both Gospel Oakers and Kentish towners. This informs our response below. Sile specific policies	27/04/15	Email	Dyrest Gallop		
 L'veolta ste Tris is currently a mixed use site and a mini emoloyment hub supporting over 200 jabs. It lies on the border of the Kentish Town and Gospel Oak area and its development cannot be determined without correidering what is happening to the west and north of th. Given: The large amount of new housing already planned to the west. The considerable loss of employment space already suffered Gospel Oak and Haverstock wards. The considerable loss of employment space already suffered Gospel Oak and Haverstock wards. The considerable loss of employment space already suffered Gospel Oak and Haverstock wards. The easy accessfulity of the site to the people of Gospel Oak in contrast to difficult access to both the Regis Rook and Murphy's sites. This site should remain a mixed use site with a significant employment hub rather than become toscomtial-fed site. This is consistent with plans to protect employment spaces. 					
 Kentish Town industrial area. Adequate provision on both the Murphy's and Regis. Road siles for workshops and workspaces suitable for small businesses and start-ups is essential. 					

KENTISH TOWN NEIGHBOURHOOD PLAN - PRE-CONSULTATION COMMENTS 23 APRIL - 28 APRIL 2015

Comment and Number	Date	Email or Box	Name and Address	Relevant Policies, Action Taken	Reason for Non-Action
3 Community Facilities The plan area has plenty of churches but no decreated space for other laiths, in particular the growing Muslim population. We suggest that provision id needed for oither a mosque of a 'Faith Space' facility which can be used by all faiths.	27/04/15	Email	Draib' Gallop		
4 Communication links The lack of east west communication links between Kentish Town and Gospel Oak creates a major and undesirable barrier between the two communities. We have strong common interests here. We have, for example been campaigning for many years for a route for pedestrians and cyclists to Hegis Road. An examination of other possible links would be beneficial. Finally, can we reemphasise the urgent need for discussion with Gospet Oak groups, including GONAG discussion with Cospet Oak groups.					



KENTISH TOWN NEIGHBOURHOOD PLAN - PRE-CONSULTATION COMMENTS 23 APRIL - 28 APRIL 2015

Comment and Number	Date	Emeil or Box	Name and Address	Relevant Policies, Action Taken Reason for Non-Action
anything anyone really wants! And how we miss that lovely Pizza Express, and now, tragically, we've lost the Kentish Canteen!	23/04/15	Email	Rosemary White	
Policy C3 and C4 The tew remaining pubs and other interesting buildings must be protected from hideous modernising (and silly names) that has taken place in Camden Town. And would it be possible to have some kind of overall design advice for would be shops. Most of them look so dreary!				
KT Square A brilliant idea! But "provision for a market" alarms me! How can we ensure that it is a proper market and not like Camden High Street. Which reminds me to ask if we could manage without any more tattooists!				
Policy SP7:2 Planning app for theatre - brilliant! And please can we have a good cafe or restaurant attached.				
I think this is enough for now, but I would love to be involved as plans mature.				
79. Dear Kentish Town Neighbourhood Forum	24/04/15	Email	Elliot Kemp MRTPI	SSP2: Kentish Town Industry Area; the London Plan; the Draft
Please find attached a copy of the Mayor's letter in response to the Kentish Town Neighbourhood Development Plan 2015-2030 -Draft for Consultation. The original letter will be posted to you. Also attached for your information is the Mayor's response to the Draft Camden Local Plan Consultation. Please do not hesitate to contact me if you would like to discuss any of the representations in the letter. Actions taken continues on next page Mayor's Letter copied on following three pages			Greater London Authority and Transport for London	Carrier Local Plan; General conformity and evidence base. KINF spont several months redrating the Policy (which is now SP2 and SP2a in the Submission Plan). On 25 September 2015 the GLA and Til. replied to the last draft. "We velocme the changes made to the text which address many of the comments in my email of 6 August 2015. In particular we welcome the changes in the document to explicitly reference employment floorspace rather than employment levels. However, we have the following comments on the current text. The reasoned justification for Policy SP2 on page 40 states: 'Policy SP2a is in conformity with the London Plan, published March 2015, which states that London's population is anticipated to rise from 8.2 million in 2011 to 5.84 million in 2031 and that the Mayor seeks to "accommodate growth within the million in 2031 and that the Mayor seeks to "accommodate growth within the

KENTISH TOWN NEIGHBOURHOOD PLAN - PRE-CONSULTATION COMMENTS 23 APRIL - 28 APRIL 2015

Comment and Number	Date	Emeil or Box	Emeil or Box Name and Address	Relevant Policies, Action Taken	Reason for Non-Action
79. GLA and TIL comments	24/04/15	E E E	Elliot Kemp MRTPI Greater London Authority	spaces." Housing development targets for Camden up to 2030/31 are set at 1000 new homes per annum." As stated in the Mayor's letter of 24 April 2015 the release of the industrial area is not in conformity with the London Plan without a robust evidence base to justify de-designating it. It is acknowledged that Policy SP2a recognises that Kentlish Town Industry Area is, at present, safeguarded as an implyment designation in Camden's Core Strategy, however it is inaccurate to imply that London Plan policy supports the redevelopment of site with the current evidence base. We suggest you remove this statement from the text. We also query the housing target stated for Camden of 1000 new homes per year up to 2031. The London Plan housing target stated for Camden of 1000 new homes per year up to 2031. The London Plan housing target stated for Camden of 1000 new homes per year up to 2031. The London Plan housing target stated for Camden of 1000 new homes per year up to 2031. The London Plan housing target stated for Camden of 2005 new homes per year up to 2031. The London Plan housing target stated for Camden of 2005 new homes per year up to 2031. The London Plan housing target stated for Camden of 1000 new homes per year up to 2031. The London Plan housing target stated for Camden of 1000 new homes per year up to 2031. The London Plan housing target stated for Camden of 1000 new homes per year up to 2031.	mden up to 2030/31 are set at 115 the release of the industrial without a robust evidence orged that Policy SP2a is present, safeguarded as an trategy, however it is inaccurate redevelopment of site with the ve bits statement from the text amden of 1000 new homes per rgets for boroughs runs to 2025 i also only run to 2025.*
			Tanana ta	KTNF has taken the amendments suggested above into the new Policies SP2 and SP2a (previously SSP2). The GLA has accepted the new versions of the policies.	ad above into the new The GLA has accepted the
			London	"SP1: Til, notes that in addition to CilL funding, SP1 now includes reference to \$106 funding. However, TiL would again reafirm our concerns from previous consultation with the regard to the overall cost of implementing step	L SP1 now includes reference affirm our concerns from woralt cost of implementing step

APPENDIX 15



GREATER LONDON AUTHORITY

Development, Enterprise and Environment

Kentish Town Neighbourhood Forum C/o Kentish Town Library 262-266 Kentish Town Road London NW5 2AA

Our ref: LDF06/LDD14/EK01

Date: 24 April 2015

Dear Neighbourhood Forum

Re: Kentish Town Neighbourhood Development Plan 2015-2030 -Draft for **Consultation March 2015**

Thank you for consulting the Mayor of London on the Kentish Town Neighbourhood Development Plan 2015-2030 -Draft for Consultation. As you are aware, all Local Development Plan Documents in London including neighbourhood plans have to be in general conformity with the London Plan under section 24 (1)(b) of the Planning and Compulsory Purchase Act 2004. Paragraph 184 of the NPPF also requires neighbourhood plans to be in general conformity with the strategic policies of the Local Plan. The Local Plan for the Kentish Town Neighbourhood Area includes all the Development Plan Documents (DPD) adopted by Camden Council and the London Plan. The Mayor has delegated authority to me to respond and his representations are set out below. Representations from Transport for London are attached in Appendix 1.

The draft Neighbourhood Plan is generally welcomed, however, there are some matters that require further work to ensure the plan is in general conformity with the London Plan as well as the other strategic policies in the Local Plan. The representations below and in the accompanying appendix address matters of general conformity, and also provide comments which are intended to help clarify or improve policy.

Kentish Town Industrial Area

Policy SSP2 and the accompanying Site Policy 1a and Site Policy 1b propose to permit the comprehensive redevelopment of the area currently defined in Camden's Core Strategy as the Kentish Town Industrial Area, which is a locally significant industrial site in terms of the London Plan. The draft Neighbourhood Plan policies support the introduction of non-industrial uses to this area, including: residential, offices, educational institutions, healthcare and community leisure facilities.

Managing industrial land supply in London

The London Plan seeks to manage the supply of industrial land across London to ensure there is a sufficient stock of land and premises to meet the future needs of different types of industrial and related uses in different parts of London, including the need for waste management facilities. Inner London industrial sites also serve a particularly important function for London's economy by providing sustainable distribution services for the Central Activities Zone. Some of these industrial uses may have low employment densities but provide vital services which support other businesses in London, many of which will have significantly higher employment densities.

City Hall, London, SEI 2AA + london.guy ak + 020 7983 4000

capacity must be justified by robust evidence. As part of managing London's industrial land and its release, the London Plan groups London adopt a more restrictive approach to the transfer of industrial sites to other uses and set 4.6 ha in the first 3 years of this period (FY2011-FY2013) in planning approvals. Draft Camden Local Plan

APRIL 2015

28

1

PRE-CONSULTATION COMMENTS 23 APRIL

KENTISH TOWN NEIGHBOURHOOD PLAN -

Camden Council has recently consulted on its draft Camden Local Plan 2015, which proposes to dedesignate part of the existing Kentish Town Industrial Area. The industrial area proposed to be released approximates to the Regis Road Site (Site Policy 1a in the Neighbourhood Plan), and the area the Council are proposing to retain as a protected designated industrial area approximates to the Murphy Site (Site Policy 1b in the Neighbourhood Plan). The Mayor has made representations to Camden Council on the draft Local Plan and I attach these to this letter for your information. The Council's current evidence base (LB Camden Employment Land Study 2014) does not currently justify the de-designated of the Regis Road part of the Kentish Town Industrial area. However, the Council may wish to provide further evidence to the GLA on this issue.

General conformity and evidence base

The proposed mix of uses in Site Policy 1a and 1B are unlikely to be compatible with requirements of London Plan industrial land policy and could undermine the integrity of the industrial area. The Neighbourhood Plan will effectively de-designate the Kentish Town Industrial Area. As acknowledged in the draft Neighbourhood Plan, the proposed policies for this area are not in conformity with Camden's Core Strategy Policy CS8, and Development Policy DP13. It should be noted that if the Council's draft Local Plan policy for the Regis Road site was adopted the Neighbourhood Plan's policy for the Murphy Site would still not be in conformity with Camden's new Local Plan.

The Neighbourhood Plan lacks the robust evidence base necessary to justify de-designating the Kentish Town Industrial Area, as required by London Plan Policy 4.4. Planning for this locally significant industrial site needs to be based on a strategy for the supply and management of industrial land in Camden, and it relationship with London's economy. The Mayor's Land for Industry and Transport SPG provides guidance for developing the required evidence base to plan, monitor and manage industrial land.

APPENDIX 15

London Plan Policy 4.4 (Managing Industrial Land and Premises) requires boroughs to demonstrate how the borough's stock of industrial land and premises will be planned and managed to ensure there is ensure there is a sufficient stock of industrial land and premises. Robust evidence in the form of integrated strategic and local assessments of industrial demand is required to inform the release of industrial capacity. The London Plan supports the release of identified surplus industrial land to help meet requirements for a mix of other uses such as housing, social infrastructure and in appropriate locations to contribute to town centre renewal. However, the release of industrial

boroughs by categories for the transfer of industrial land to other uses (see map 4.1) based on the borough's benchmarked release of industrial land. Camden is placed in the 'restrictive' group for the transfer of industrial land to other uses. Boroughs placed in the restricted transfer category typically have low levels of industrial land relative to demand. These boroughs are encouraged to appropriate evidence based criteria to manage smaller non-designated sites. This does not preclude the possibility of smaller scale release where boroughs have made adequate provision for industrial land in their DPDs, especially for waste management, logistics and for SMEs/creative industries. The Mayor's Land for Industry and Transport Supplementary Planning Documents (SPG) sets out the indicative industrial land release benchmarks for Camden of -5 ha for 2011-2031 (- 0.3 ha per annum). The Mayor's Annual Monitoring Reports show that Camden has already released a total of

-2-

The SPG highlights that in managing and reviewing industrial capacity account should be taken of the scope for consolidating industrial capacity at particularly appropriate locations. However, this should be considered in the light of strategic and local assessments of industrial land demand and supply (quantitative and qualitative) and must be informed by a robust appreciation of short and longer term market trends and policy guidance. It must also be cast in the context of robust and sensitive relocation arrangements, which ensure that London jobs, and Londoners' access to them, are not compromised. This exercise must be coordinated strategically (and structured to minimise 'hope value') taking account of transport and regeneration as well as planning objectives to ensure that London's overall future industrial needs are addressed.

I hope that the matters raised within this consultation response will be resolved through joint discussions between the Neighbourhood Forum, Camden Council officers and GLA officers. If you would like to discuss any of my representations in more detail, please contact Elliot Kemp (020 7983 4908 / elliot.kemp@london.gov.uk) who will be happy to discuss and arrange a meeting.

Yours sincerely,

Stewert Murray

Stewart Murray Assistant Director - Planning

Andrew Dismore, London Assembly Constituency Member CC Nicky Gavron, Chair of London Assembly Planning Committee National Planning Casework Unit, DCLG Alex Williams, TfL

Appendix 1: Comments from Transport for London

APRIL 2015

38

1

APRIL

- PRE-CONSULTATION COMMENTS 23

KENTISH TOWN NEIGHBOURHOOD PLAN

Kentish Town station is located in the centre of the Kentish Town Neighbourhood Plan area and provides London Underground services on the High Barnet branch of the Northern line, as well as Thameslink national rall services. To the west of the plan area is Kentish Town West station, which provides London Overground services. There are also numerous bus services operating in the area, particularly along Kentish Town Road. As such, the majority of the plan area records an excellent Public Transport Access Level (PTAL) of 6, the highest possible, although some areas in the east and west of the plan area record PTALs of 4 or 5 (representing good or very good levels of access respectively), notably around Regis Road.

The A503 Camden Road forms part of the Transport for London Road Network (TLRN) and forms part of the south-eastern boundary of the plan area, and the A400 Kentish Town Road / Fortress Road that runs from north to south through the middle of the plan area forms part of the Strategic Road Network.

Policy GA supports the implementation of step free access at Kentish Town and Kentish Town West stations and identifies this as a CIL priority for the portion of CIL receipts collected by the Neighbourhood Forum. TfL is fully in agreement over the importance of step free access at stations and is working towards its introduction in as many locations as possible. However, it must be acknowledged that retrofitting step free access into existing stations is often a lengthy and expensive process and as such schemes are subject to prioritisation to ensure that resources are used in the most effective way possible. At present, other stations within Camden are being given a higher priority for step free access and although this could change in future, particularly if significant funding was to be identified for an intervention at Kentish Town, it is unlikely that a significant proportion of the cost of such a scheme could be secured via CIL. As such, it may be pragmatic to consider whether there are other interventions that could be delivered by CIL. payments to help improve access to stations, such as improved public realm, pedestrian facilities or bus infrastructure.

Policy SSP1 identifies a further CIL priority as a Kentish Town Square. Although TfL would welcome any proposals to improve the public realm and to aid interchange between rail, underground and bus, it must also be acknowledged that Kentish Town Road forms part of the Strategic Road Network, which performs an important function in moving people through the area. TfL would request that it is consulted on any proposals for the square and to help inform the evidence base for any intervention in this location, the forum may be interested to note that TfL is currently engaging with Camden council to map the 'street types' of all roads in the borough, responding to their importance both for the movement of people and as a place. It should also be noted that as with the above comments on step free access, any proposals that incorporate decking above the railway lines are likely to be expensive and may not be easily funded through CIL.

If a revised plan considers the development of the Regis Road site, please note the transport and access arrangement will need to be discussed with TfL.

Policy SSP3 relates to the car wash site at 369-377 Kentish Town Road, and the requirement to widen the footway to provide for better pedestrian facilities is supported. However, for the avoidance of doubt this policy should refer to the relocation of the bus shelter rather than the bus stop, and that the pavement would be widened through the adoption of land within the site as highway rather than through building out into the carriageway.

- 4 -

of the

수브

2

10

2 ō

ö,

north

extend n could be o

not

Cycles scheme

above that

and

seek bicycle parking ove

at pe

noted that

bluow

plan v

for bicycle

could

consideration

Town

proximity of Kentish his would however be

h given the p the area. Th

although g uction in th iarded, fun

pue

ever be subject to

sites coming

by the London

jo,

opments

10

states that

Area: The KTNP Area ends in the north just before Gordon House Road, at the railway line.	SSP3 Car Wash: Restaurant is only one option. The other is A1 Retail. These options were suggested by the owner. He will have to apply for planning permission.	Tally Ho site: The ground floor was given planning permission for A1 Retail years ago. KTRA objected at the time but lost.	SSP1 Town Square: The policy includes a market which covers colfee and flower stalls.	SP2 Regis Road site: This policy includes green space.
D2 Railway lands: This policy relates to future proposals. If and when proposals come forward, there will be intense scrutiny into the applications.				
Pat Gibson Highgate Road Residents' Group				
Box - Library				
24,04,15				
80. Letter from Pat Gibson copied on next two pages				

Dav
ReK
Fron
Grou
24.A
1 Ha
relati
Colle
in yo
impr
Kent
Forte
2
3
-4
5

KENTISH TOWN NEIGHBOURHOOD PLAN - PRE-CONSULTATION COMMENTS 23 APRIL -

28 APRIL 2015

entish Town neighbourhood plan n Patricia Gibson, 3 Highgate Road, NW5 11Y (also see Highgate Rd. Residents' (qt pril 2015

ving read your report, it seems that Highgate Road is being treated rather like a poor ion by your members. Despite its having listed buildings viz The Forum, Little ege Street, this terrace and other rows of 18th century houses, we only seem to figure our ambitious plans as an area on which to build but not, it appears, to preserve or ove aesthetically. (Even the warehouses have their merit, i tish Town surely ends at Gordon House Road, not the junction of Highgare and ess Road

- 2. Although I agree with your Policy SSPJ. Car Wash Site as far as extending the pavement and moving the bus stop back, you cannot seriously suggest that another restaurant should be encouraged under the proposed flats? At a rough, count, there are now in excess of 45 establishments selling food between the beginning of Kentish Town Road and Gordon House Road. What we need are more small, useful businesses - which you appear to champion on paper - NOT more restaurants.
- 1 am also amazed that, despite this desire for more small businesses which appears in your manifesto, you haven't risen as one against the opening of yet another won't this chain disastrously affect those two tiny shops? The preservation of this area Hampstead Village is the ultimate example of what should not be allowed to happen here.
- Policy SSP1. Town Square. When my husband and I moved here in 1979, there square, providing it didn't mean that Natasha's Flowers and the hardworking as this space now stands)
- Lastly I come to your somewhat grandiose idea for houses to be built over the railway lines

I agree we need more affordable houses, but it would cost a fortune to construct a raft of the kind suggested There would be vibration from trains passing underneath, surely affecting house foundations plus longterm disruption to railway services, pollution, destruction of trees, diminishing of light in existing properties backing on to the raft. Given the amount of money it would cost to construct these dwellings, I do not see how they could possibly be AFFORDABLE! The property developer is going to want his money back and a profit

APPENDIX 15

chain retail store the small Co-op under the Tally Ho flats Why not? We don't need it with two corner shops and Sainsbury's within minutes of each other. And existing small businesses and the exclusion of more chains should be a priority in

was a charming little row of shops on this pavement including a coal merchant, a florist and a baker's. Suddenly they were swept away. I welcome the idea of a coffee van man were removed. They are popular with locals and commuters alike and work very hard to survive against fierce competition. It would be a great pity if, in your zeal to make this rhomboid look more appealing, you forget about these two small, welcome businesses (Who also have to contend with the local drunks,

6 I am, however, in favour of the regeneration of Regis Road site, but it should not be a sea of concrete flats and offices. Kentish Town needs more green spaces as well. The same principal should also pertain to any building on the Murphy site. There are plenty of trees alongside the railway tracks here and obsession with "rafts" should not mean their destruction.

In general, I am pleased that your members are working towards an improvement in this area, but I hope they will seriously consider the opmions and suggestions of local residents. We do live here, too!

I do not want Kentish Town to turn into a bland could-be-anywhere place to live, but in the past 30-odd years I have seen so many useful shops close. It is even more important now to preserve the good things we have, to ensure that estate agents, chain stores and restaurants do not squeeze out hardware shops, fishmongers, vegetable barrows, bakers, or charming old pubs disappear. They are part of what makes this area special.

ENDS

Comment and Number	Date	Email or Box	Name and Address	Relevant Policies, Action Taken	Reason for Non-Action
31. Dear Members,	24/04/15	Email	Tobias Nolte	Thanked	GO1 & GO2: These
					policies seek to protect all
hanks for your work on the plan and protecting the				Council Housing: Camden Council's	the public and open spaces in the ND Asso
Just a few key areas that come to mind in relation to				(50 homes or more) is for 50%	ID IDG INF MIGH.
he plan:				affordable housing, of which 60% is	Traffic-free Sundays are
sacuratineraasa eeuneti housinolansurino davalenars				social-affordable rented housing and 40% intermediate housing. Therefore	not in the remit of the Plan.
contribute bevond lip service				whenever the Plan supports affordable	Green energy: this is
protection of all public spaces at all levels				housing, it is supporting social-rented	included in the SSP2 policy
introduction of traffic-free Sundays on high street (if				housing as well.	for the development of the
cart of the remit of the plan)					Industry Area.
introduction of first steps towards community-run					
green energy provision (e.g. via allocation of space for					Community space: this is
his - ensuring private developers have to allocate roof					included in the SSP2 policy.
space etc.).					The main purpose of
creation of additional community space/reclaiming of	-				Neighbourhood Plans is
industrial areas/waste land instead of development					development and land use,
					but this can include

Project: This was discussed in committee but thought to be non-viable community use as SSP2 does. Thanked Sheridan P Email 26/04/15 82. A project idea: How about the patch of grass adjacent to College Lane and the Gospel Oak -Barking railway line being developed as a community orchard? Maybe with input from Transition Kentish Town and Garden Organic / similar organisations (and mel). Maybe some funding from the property development of the old railway social club near to this Many thanks and best wishes Toblas clevelo develo

Comment and Number	Date	Email or Box	Name and Address	Relevant Policies, Action Taken	Reason for Non-Action
83. [Comments continued on next page]	26/04/15	Email	Sarah Nicholl	Thanked 27/04/15	The Plan can be updated
First of all I wanted to congratulate you all on the KT					after 5 years. After 15 years
Neighbourhood Plan - it's a great document, thank you				Following this consultation,	a new Plan can be
for all the hard work in making it happen!				Sustainability or Sustainable have	produced (and presumably
vears of the Plan is up - can it roll on, or be renewed,				SSP4.	uns one used do d pooloj.
or updated? My comments are below. I hope they					Cycling routes: Kentish
make sense.				SSP2: following this consultation,	Town West is outside the
Many thanks and kind regards,				provision for an east-west cycle and	Plan Area.
				this miley	CC1: 'encouraced' is a
My general comments are:					planning policy term. We
				SOP4 YORK MEWS & SOPS	nave been told not to write
Cycling and including an alternative north-south cycle				Frideswide Place: following this	eut op en i - it we do the
route that runs parallel to Kentish Town Hoad with				consultation, a cycle limk has been	policy will ce turned down.
access by bridge over the raiway - and an east-west				added to 3514. However the	1 1 1 1 1 1 1 1 1 1 1 1 1 1 1 1 1 1 1 1
cyclerpedestrian route - through to Lismore Circus				pedestrian link from the bridge by	SSP7: There is a plan for a
area/Kentish Town West area				Kentish Town station may not be	cinema at 187 Kentish
 Include and embed, in a much stronger way the need 				suitable for cycles. This will be	Town Hoad, but this has not
for sustainable practice to be a requirement in all new				reviewed when development comes	been formalised yet. There
building and retrotitting work				forward.	are no plans for a theatre
 Dedicated parkiand and/or woodland to be required 					here.
as part of any developments at Regis Road and the				Green & Open Spaces Project:	
Murphy site				following this consultation, the statement has been deleted from this	
Specific comments:				policy. Policy SSP2 snacifies green and	
Page 18 - Policy D3 - Design Principles for immovalive building design: There doesn't seems to be any mention at all about sustainability being a required part of innovative design within this policy, which feels like a glaring omission and therefore needs to be included.				Murphy site at present and there are no plans to remove it.	
Pages 27-28 Policy CC1 - Statement of Community Consultation: The phrase 'Applicants proposing major					
developmentsare strongly encouraged' really needs strengthening to make it a requirement that any potential applicants for major developments must consult the community pre-application					

Comment and Number	Date	Email or Box	Name and Address	Relevant Policies, Action Taken	Reason for Non-Action
Page 34 - Policy SSP2 - Development Brief: I can't see a mention of an east-west cycle/pedestrian route - wondering if this can be incorporated into this policy, presuming this would have to be in collaboration with Dartmouth Park NF though?	28/04/15	Email	Sarah Nicholl		
Page 38 - Policy SSP3 & SSP4: I can't see any mention of sustainability as a requirement for any new buildings on this site? Again my comment is this needs to be a requirement as part of the policy.	335				
Page 39 & 40: Policy SSP4 York Mews & SSP5 Frideswide Place: It's not specifically mentioned in either of these policies but, im presuming the pedestrian link and the pedestrian link from the bridge by KT station will also be suitable for bicycles as well?					
Page 42 - SSP6 - It doesn't seem to be included in this policy but is there a plan to create a north-south cycle					

APPENDIX 15



1.71
-
O.
N
1
쿺
μ.
Δ.
<
80
ñ
1
-
æ
ñ
2
2
5
64
ŝ
t-
z
ш
2
÷.
5
2
0
7
ō
×
2
5
з.
in
¥
õ
ň
Y
ш
œ
۵.
1
÷.
ż
AN
NAL
PLAN
D PLAN
DD PLAN
OOD PLAN
100D PLAN
HOOD PLAN
IRHOOD PLAN
URHOOD PLAN
OURHOOD PLAN
BOURHOOD PLAN
HBOURHOOD PLAN
GHBOURHOOD PLAN
SIGHBOURHOOD PLAN - PRE-CONSULTATION COMMENTS 23 APRIL - 28 APRIL 2015
IEIGHBOURHOOD PLAN
NEIGHBOURHOOD PLAN
N NEIGHBOURHOOD PLAN
VN NEIGHBOURHOOD PLAN
WWN NEIGHBOURHOOD PLAN
TOWN NEIGHBOURHOOD PLAN
TOWN NEIGHBOURHOOD PLAN
H TOWN NEIGHBOURHOOD PLAN
SH TOWN NEIGHBOURHOOD PLAN
TISH TOWN NEIGHBOURHOOD PLAN
NTISH TOWN NEIGHBOURHOOD PLAN
ENTISH TOWN NEIGHBOURHOOD PLAN
KENTISH TOWN NEIGHBOURHOOD PLAN

Comment and Number	Date	Email or Box	Email or Box Name and Address	Relevant Policies, Action Taken	Reason for Non-Action
84. [Comments continue on next page] Many thanks for the great, deta isd work in pulling together the KT Neighbourhood Plan. As requested, please see below for my comments.	2504/15	Email	James Lowery & Carly	Thenked 27/04/15 SW1: Following this consultation, the policy has been strengthened	CC3: Tapoing the Admiral Is outside the KTNF Area and therefore cannot be included in the policy.
Policies: SW1 - In its substance, SW1 opposes the unrestricted change of use from dommercial to residential property for spaces that cater for small business (up to 20 employeds). This is not clear from the policy title, and might benefit from clearer language.				Shopping & Working Project: we will look at the whole design of shop fronts, including signage, when this project is being worked on,	Green and open spaces Project: Tree planting in Kentish Town Road is already specified in the Green Gataways section of the project.
Admiral is an extremely valued and well-integrated pub in the local area. Projects: Green and open spaces project - we completely support this project, and would strongly recommend					Anglers Lane Project: the Council is tooking into ways to improve the traffic situation here. Allermative solutions will be considered.
only bring a visual improvement but would also have health and environmental behefits. Perhaps already covered in Camdan Policy, but he shonger the aupport for this the better. Anglers Lane project - Again, fully support the					Kentish Cluster etc: we are in touch with this group. The Plan is particularly strong in support of small business and start-ups.
Project as outmeet, but could it go further Peckestrianised for resident access only), potential for small restalicate/restaurant area? As it stands, the office development can leal rather unconnected to the read and the traffic is a real hazard. Shopping and working project - The examples of positive vs negative shop fronts are also highly influenced by the shop signage. As it stands this project focusion of obscuring shop front and shufters. Supporting better/more sympathetic signage design					Waste etc: These malters are not abour development and land use and thereforo are not relevant to the Plan Kentish Town Pload Action is the gmup that can deal with them.
would also have a dig impact. General: As you we probably know, Kentish Town has a growing reputation at a startup hub, particularly in the tech sector but also independent coffee shops/cafes/restaurants. This is reflected in the great	1				

Comment and Number	Date	Emeil or Box	Emeil or Box Name and Address	Relevant Policies, Action Taken	Reason for Non-Action
support for the Kentish Cluster - a local group of around 800 members who live and/or work in the area in the start-up sector (see Kentishtowner article here). Could the plan support this group and associated industries more? Particularly given the new tech powerhouses that are moving into Kings Cross and the plans of the new Hawley Whart/Camden Market development. Could KTNF help to influence some smaller points too? For example, the waste collection policy for shops on the High Street? More bins? Pressure for more regular street cleaning, including chewing gum removal? Better Christmas decorations? Prenaps down in the weeds a bit, but small changes could make a big difference to the high street. Once again, well done with the plan. It really is looking in great shape and it is evident that you've put a lot of time and effort into its development.	26/04/15	Email	James Lowery & Carly		
85. [Comment continues on next page] I've just been reading through the Plan (tinal comments date has snuck up on me).	27/04/15	Email	Alison Huntington	Thanked	A1 Retail: in planning law different types of A1 Retail cannot be excluded in a

APPENDIX 15

207

Comment and Number	Date	Emeil or Box	Name and Address	Relevant Policies, Action Taken	Reason for Non-Action
and much used LCCCP (London Centre for Children with Cerebral Palsy) Charity Shop on Fortess Road whose lease was not renewed, largely it seems because its face didn't fit with the up-market route the street is taking. It would be great if the plan could in some way take this into account. Many thanks for the great work being done on our behalf.	27/04/15	Email	Alison Hunbington		
86. Plan response - co-ordinated workspace promotion Hello, I chair the Gospel Oak Business Group, centred around Queen's Crescent Market, but working with businesses right up to the border of the area covered by your plan. I think you've done a thoughtful and thoroughgoing job of this and wish to offer our support for the principles and practical outcomes that you are advocating.	27/04/15	Email	Jamos Waite	Thanked and said a meeting will be arranged including Gospel Oak Business Group.	NIA
I am writing with particular regard to the safeguarding, promotion and creation of employment and workspace in our area. You quote the noble intentions of Camden in advocating and delivering this policy, and we see some evidence of it taking place (pop up shop activity in particular). However, such is the financial pressure on the council that we see many instances of unfettered residential development taking place at direct cost to employment space. We would be glad to share our insight and, where appropriate, campaign collectively to ensure that small local businesses can be afforded the opportunity - i.e. space - to thrive, and by doing so contribute to the quality of life in our area.					
Please feel free to contact me above; all good luck meanwhile					

Comment and Number	Date	Email or Box	Email or Box Name and Address	Relevant Policies, Action Taken	Reason for Non-Action
87. [Comments continue on the next two pages] I think the Plan is superb, an extremely comprehensive document and excellently prepared. However I do have the following comments, one being a major one concerning the Kelly Street public open	27/04/15	Email	Rosemary Lewin Chair, Kelly Street Residents Association	Thanked 28/04/15 Design Quality: suggestion has been added to the Plan.	Community & Culture: How the community could afford to buy a pub is not the Plan's responsibility to suggest.
space. Section 1: Introduction o. 6. "Design Quality": para 2 states that huildings				Examination & Hererendum: suggestion has been added to the Plan.	D1: This sentence is no longer in the text.
"outside the borders of Conservation Areas have no special protection unless they have been Locally				D2: Now corrected in text.	Green & Open Spaces: The space suggested is not
Listed." I wonder why there's no reference here to buildings Listed by English Heritage. Maybe there is a reason, but if not could I suggest this reads "outside	050			CC4: Photos – these have been corrected.	a discrete contained space which is needed to qualify as a Local Green Space.
the borders of Conservation Areas have no special protection unless they have been Listed by English Heritage or are Locally Listed."				Green & Open Spaces Project: this has been amended and approved by the Kelly Street Hesidents Association	
p. 9 "Examination & Referendum"; para 3 begins by				ŝ	

APPENDIX 15



Comment and Number	Date	Emeil or Box	Emeil or Box Name and Address	Relevant Policies, Action Taken	Reason for Non-Action
p. 24, "Green & Open Spaces Policies": I assume this section Is primarily about green open spaces? There is an open space area at the Castlehaven Rd end of Kelly Street (see comment below), but it is not particularly green, so presumably is not appropriate to be included here.	27/04/15	Email	Rosemary Lewin		
p. 31, Policy CC4, photos: the descriptions of the bottom two photos of convenience stores are the wrong way round.					
Section 4: Projects p. 51, "Green & Open Spaces Project", 6: Kelly Street/Prince of Wales Road junction. I am very concerned that this possible project is included in this form in the Plan.					
It is not at the junction of Kelly St & Prince of Wales Road. It is at the junction of Kelly St & Castlehaven Rd. There is a row of several houses between the end of Kelly St. and Prince of Wales Rd.	204(3)				
* The suggestion reads: "Kelly Street / Prince of Wales Road junction: enhance the existing open space with further planted raised beds and seating, and possibly close one or two parking spaces to develop a "pocket park."					
* As Chair of the Kelly St Residents Association, I regret that there has been no liaising between KTNF and us about this possible project being included in the KTNPlan. For some months we have been in discussion with local Councillors & Council officers about severe problems that have been experienced with the open space The seating (the circular bench) has for months been attracting rubbish, drunkards, and (most seriously) drug dealers & addicts, who have threatened & frightened residents. These included the Minister of the Congregational Church, who was so deeply affected that he has moved away. Other					

-	ĺ
0	l
201	l
	ļ
_	I
=	I
m	ł
~	I
ш.	1
< <tr></tr>	I
2	l
8	l
CV.	1
	Ì
1	
28 APRIL	l
-	ł
~	l
ш.	I
ο.	ł
-	I
4	l
m.	l
àí.	ł
• •	I
n	ł
~	l
	l
z	i
	1
-	l
2	ĺ
-	ļ
~	l
0	ĺ
~	ļ
0	I
-	l
z	I
n.	I
	l
	I
	l
٩.	l
-	l
_	l
5	I
-	ł
ŝ	l
~	İ
-	i
	l
	ł
ō.,	
õ	l
õ	l
Ŭ U	ł
RE-C	
PRE-C	
PRE-C	
- PRE-C	
- PRE-CONSULTATION COMMENTS 23 APRIL	
N - PRE-C	the second secon
AN - PRE-C	the second
AN - PRE-CO	the second
LAN - PRE-C	the second secon
PLAN - PRE-C	the second
PLAN - PRE-C	the second
D PLAN - PRE-C	
DD PLAN - PRE-CO	
OD PLAN - PRE-CO	
00D PLAN - PRE-CO	
1000 PLAN - PRE-CO	
HOOD PLAN - PRE-CO	
RHOOD PLAN - PRE-CO	
JRHOOD PLAN - PRE-CO	
URHOOD PLAN - PRE-CO	
OURHOOD PLAN - PRE-CO	
30URHOOD PLAN - PRE-C	
BOURHOOD PLAN - PRE-CO	
HBOURHOOD PLAN - PRE-C	
SHBOURHOOD PLAN - PRE-CO	
GHBOURHOOD PLAN - PRE-C	
EIGHBOURHOOD PLAN - PRE-C	
EIGHBOURHOOD PLAN	
VEIGHBOURHOOD PLAN	
NEIGHBOURHOOD PLAN	
I NEIGHBOURHOOD PLAN	
N NEIGHBOURHOOD PLAN	
N NEIGHBOURHOOD PLAN	
WN NEIGHBOURHOOD PLAN	
OWN NEIGHBOURHOOD PLAN	
WN NEIGHBOURHOOD PLAN	
OWN NEIGHBOURHOOD PLAN	
H TOWN NEIGHBOURHOOD PLAN	
H TOWN NEIGHBOURHOOD PLAN	
SH TOWN NEIGHBOURHOOD PLAN	the second
TISH TOWN NEIGHBOURHOOD PLAN	the second
UTISH TOWN NEIGHBOURHOOD PLAN	the second
NTISH TOWN NEIGHBOURHOOD PLAN	the second
UTISH TOWN NEIGHBOURHOOD PLAN	the second
CENTISH TOWN NEIGHBOURHOOD PLAN	the second
NTISH TOWN NEIGHBOURHOOD PLAN	
CENTISH TOWN NEIGHBOURHOOD PLAN	the second

Comment and Number	Date	Email or Box	Name and Address	Relevant Policies, Action Taken	Reason for Non-Action
residents at that end of Kelly St are also at the limit of what they can endure & are thinking of leaving the street. The almost unanimous opinion of Kelly St residents, the residents of the 60 flats in 1 Prince of Wales Road, and the police is that the circular bench must now be removed.	27/04/15	Email	Rosemary Lewin		
An architect resident of Kelly Street has prepared two possible plans for re-designing the open space area, including re-designing the cycle gap installed by the Council last summer. This lets motorbikes & scooters through Kelly Street, threatening the safety of children who play in the street (something not referred to as a policy in the KTNPlan?), as well as of pedestrians, cyclists & car users - i.e. everyone.					
A small group of residents is about to examine the two designs, & put them out for consultation to other residents & word Councilors - We need to estimate					



Comment and Number Date Email or Box Name and Address Relevant Policies, Action Taken Reasonable	Date	Email or Box	Name and Address	Relevant Policies, Action Taken	Reason for Non-Action
before the Plan is finalised and put to referendum. I think the wording about the open space will have to be amended. This is clearly an opportunity to improve the area, and we're also considering other suggestions have been made (eg to improve the paving & plant more trees). It would make sense to co-ordinate our thinking with the aims of the KTNPian, if the timing will allow that. It would not make sense for us to re-design the open space (with the agreement of the Council), only for our re-design to be superseded by a different policy aim that is part of the KTNPIan.	27/04/15	Email	Rosemary Lewin		
88. [Comments continue on the next page] 1 have lived in Kenlish Town for 58 years. I think you are a bit too late with your concerns over the loss of pubs'. Many pubs over the time I have lived here have closed and the sile re-developed into something totally new, is The Jolly Anglers into a Nandos. The rest have been re-invented as 'gastropubs' which really are just Restaurants where you can have a drink with your meal, they are not pubs in the true sense of the word. The last 2 standing as 'drinkers' are The George in Holmes Road and the Old Oak in Gospel Oak. So I am not sure what your Plan regarding pubs could achieve. Regarding the crossroads just past Kentish Town Tube Station (Kentish Town Road/ Regis Road and Leighton Holmes Road, and the Old Oak in Gospel Oak. So I am not sure what your Plan regarding pubs could achieve. Regarding the crossroads just past Kentish Town Tube Station (Kentish Town Road/ Regis Road and Leighton Hord), this has never been a true crossroads and there is often confusion when traffic wants to turn right at these 'crossroads'. Something may be done to improve the situation here and make it simpler and safer. The canopy area just passed the tube station has always had historic problems with whos, dossers, drunks and beggars. When the latest fimprovement' was done many years ago I remember the dignitary opening the new area saying the seats put there were for OAP's to have a reet with their shopping before carrying on up Leighton Road or wherever. I have NEVER seen any OAP stopping for a rest here	27/04/15	Email	Peter Evans	Thanked 28/04/15 SSP1 Town Square Phase 1: the map and the text have been made much clearer in the new Submission amended Plan. There is also a Phase 2 Town Square Project in the new Plan.	CC3 Public houses: It is to be hoped that the many pubs in Kentish Town, that are much valued by local residents, will be helped to survive by making them ACVs. GA: If we can help the less mobile members of the community with this step- tree policy then it is all to the good. There are no escalators to the Kentish Town Thameslink platforms or to the platforms in Kentish Town West Station. At the bottom of the Underground escalators there are steps. There are many disabled people and those with buggies who cannot manage steps.

	I
2015	l
5	ł
ă	ł
1	ł
2	ļ
*	I
*	1
-	ł
ä	I
77	1
	I
=	I
E.	1
5	l
2	ł
8	l
10	l
ñ	ł
z	I
ш	I
≥	ł
S	ł
õ	1
ŏ	ł
-	ļ
1	1
¥	1
5	1
2	I
5	l
)	1
ŝ	1
z	l
0	l
ò	ł
ш	ł
£	ł
0	1
_	l
T	
-N	
AN-I	
LAN-I	
PLAN-I	
D PLAN - I	
OD PLAN - I	
OOD PLAN - I	
HOOD PLAN - I	
IRHOOD PLAN - I	
URHOOD PLAN – I	
OURHOOD PLAN - I	
IBOURHOOD PLAN - I	
BOURHOOD PLAN – PRE-CONSULTATION COMMENTS 23 APRIL – 28 APRIL 2	
IGHBOURHOOD PLAN - I	
EIGHBOURHOOD PLAN - I	
NEIGHBOURHOOD PLAN – I	
N NEIGHBOURHOOD PLAN - I	
WN NEIGHBOURHOOD PLAN - I	
DWN NEIGHBOURHOOD PLAN – I	
TOWN NEIGHBOURHOOD PLAN - I	
1 TOWN NEIGHBOURHOOD PLAN - I	
H TOWN NEIGH	
TISH TOWN NEIGHBOURHOOD PLAN – I	
H TOWN NEIGH	
H TOWN NEIGH	1
H TOWN NEIGH	
H TOWN NEIGH	

to are le	Comment and Number	Date	Email or Box	Name and Address	Email or Box Name and Address Relevant Policies, Action Taken and Date	n Taken and Date	Reason for Non-Action
23/04/15- Box- HEAVEN IN TO THE MENDERED OF 27/04/15 LOVANY THE PROCEDUR ELECTION IN AND	because the seals are always full of the aforementioned winos, dossers, drunks and beggars. How are you going to improve the situation here? The police never do anything to stop the gathering so how will you? I'm not sure 'no lifts at our railway stations' is a subject for KTNP to be debating, surely that is TFL's reponsibility and Escatators and Stairs are sufficient. Shops will open and shops will close, business rates are increasing all the time and only the big chains can afford them, unfortunately. Carnden Council are therefore partly responsible for shops closing. Affordable housing is a thing of the past now. This country is great if you have lots of money or if you are skint. Everyone else in the middle pays.	27/04/15	Email	Peter Evans			
and a start and a	89. The following message is indecipherable. I've copied it here.	23/04/15-27/04/15		CHURNE NON	the Manage are	(C) estimationed	Commethneer Destit TO BE LITTAT



The Mr. Have Court Converting roun sergulange goldeer How ad the fee Clarke 1 lattere director 10 THE HÀMEL 7772.92.00 4/21 20.00 RIPS & 72 TO 144 12 200 14:00 ŝ 24 4 and had beautiful Harris . Ì 100 Var CHENTY Ino CHANT T 5.01 K. Right An 164E-77.06 ş Ferberry, TONCOR. 200 Mart 66 nov Your con (n)



Reason for Non-Action	YN
Relevant Policies, Action Taken	GO1; GO2; GO3; Green & Open Spaces Project: Support noted D2 SEA comment: We accept there may be negative effects on biodiversity from this policy but, if and when development comes forward, the delaits will be closely scrutinised and bio-diversity could be protected.
Name and Address	Gillian Fensome Sustainable Development and Regulation Thames Valley Team Natural England, Area 1C Nobel House,
Email or Box	Email
Date	27/04/15
Comment and Number	90. Thank you for your consultation in connection with the above. I attach our response to this email, logether with a copy of our feedback form. If you have any queries, please do not hesitate to let me know. Comment copies follow on next five pages. These include a. A response from Natural England to KTNF's draft Plan dated 27 April 2015 b. A response from Natural England to the KTNF SEA report (in the same letter) c. A response from Natural England (via Aecom) to KTNF's SEA Report dated 22 January 2015. These SEA responses are the only Statutory Body replies to KTNF's SEA Report received.

Date: Our rell:	27 April 2015 14793
Chair Kentish	roline Hill Town Neighbourhood Forum ton Street
SENT BY	' EMAIL ONLY TO secretaryatktm@yah Hill
1000	consultation: Kentish Town Neighbo
	u for your consultation on the above date on 13 March 2015.
natural er	ingland is a non-departmental public boo nv ronment is conserved, enhanced and ins, thereby contributing to sustainable d
	considered the contents of the documer s to make:
Green ar	d Open Spaces Policies GO1, GO2 ar
	broad support of policies GO1 and GO; rotection of council open spaces, though icles
corridors	on policy GO3 (protection of biodiverse t alongside railways, the use of native spe of wildlife areas and the use of green roo
	se issues are in line with national plannin slates al paragraph 114 that
pos tively	nning authorities should _ set out a stro for the creation, protection, enhanceme n infrastructure".
The NPP and:	F also states al paragraph 117 that local
D	nage
	Natural England is activated to the Galtan

APPENDIX 15

Castomer Sinvess Nombeam Nouse Dreve Businett Park Diedra Way Dreve Cheshire CW1 BGJ

ENGLAND

10000000000000

ico.co.uk

ourhood Plan and SEA

ed 13 March 2015 which was received by Natural

dy. Our stelutory purpose is to ensure that the managed for the benefit of present and future levelopment.

hts submitted to us and have the following:

nd GO3

2 concerning the designation of local green spaces h we have no specific comments to make regarding

habitats), particularly the extension of green ecies of plants to encourage biodiversity, the Ms/walls and brown roofs.

ig policy. The National Planning Policy Framework.

alegic approach in their Local Plans, planning int and management of networks of biodiversity

nutrionities should plan for green infrastructure

in of a

er Office Service Excellence Slandald

... promote mixed use developments and encourage multiple benefits from the use of land in urban and rural areas, recognising that some open land can perform many functions (such as for wildlife, recreation, flood risk mitigation, carbon storage, or food production)

Green infrastructure potential

The Neighbourhood Plan area is writin an area that Natural England considers could bunefit from enhanced green infrastructure (GI) provision. As such, Natural England encourages the incorporation of GI into the Plan.

GI can be designed to maximise the benefits needed for this area, for example it can be used to promote opportunities for recreation, improve links between communities and enhance flood-water management to protect surrounding homes and businesses. It can also be used to improve connectivity to other green spaces and to improve conservation and biodiversity. We strongly encourage you to maximise opportunities to incorporate green infrastructure during the development of the Plan.

The following link provides access to guidance for local planning authorities on Green Infrastructure: http://www.publications.naturalengland.org.uk/publication/350337category=49062.

Green roofs

One way of providing enhanced green intrastructure and biodiversity in such an environment can be through the provision of green roofs.

Natural England is supportive of the inclusion of green roots in all appropriate development. Research indicates that the benefits of green roots include reducing run-off and thereby the risk of surface water flooding, reducing the requirement for heating and air-conditioning and providing habitat for wildlife.

We would advise your forum that some living roots, such as sedum matting, can have limited biodiversity value in terms of the range of species that grow on them and habitats they provide. Natural England would incourage you to consider the use of bespoke solutions based on the needs of the wildlife specific to the site and adjacent area. I would refer you to <u>http://livingroots.org/</u> for a range of innovative solutions and <u>http://www.fondon.gov.uk/sites/defaultifites/uploads/iwing-roots.pdf</u> (London GLA 2006) regarding the fit with the London Plan policy.

Accessible Natural Greenspace Standard

Natural greenspaces are important to our quality of itle, providing a wide range of benefits for people and the environment. Evidence shows that access to natural greenspaces for fresh air, exercise and quiet contemptation has benefits for both physical and mental health. Research provides good evidence of reductions in levels of heart disease, obesity and depression where people live close to greenspaces.

In addition to their potential ecological value, greenspaces also help us adapt to changes in climate through their role in reducing the risk of flooding and by cooling the local environment. Where trees are present they also ad as filters for air pollution.

Natural England believes that everyone should have access to good quality natural greenspace near to where they live and have produced " .Nature Nearby" Accessible Natural Greenspace Guidance" to help people make this a reality.

The guidance is eimed at decision makers, planners and managers of green space, it describes the amount, guality and level of visitor services that we believe everyone is entitled to "ANGS".

Phys 2 nt 3



Natural Singland is increasingly to the Cabinet Office Service Localence standard

recommends that everyone wherever they live, shi i of at least 2 hectares in size, no more than 300 n i at least one accessible 20 hectare site within two i one accessible 100 hectare site within five klome one accessible 500 hectare site within ten klome a minimum of one nectare of statutory Local Nat
Section 4: Projects
We welcome the suggestions at page 51 of the Pla thom. for example through new community gardens allotments). All of these types of projects are in him
Strategic Environmental Assessment (SEA) of I
The SEA contains all of the objectives and issues, document.
We note that in most cases significant positive affe- where negative affects on biodivarsity are predicted railway land (pages 59 and 60 of the SEA, oursuan result, we confirm that we would not be supportive Forum to consider suitable alternatives to this prop- biodiversity.
For any queries relating to the specific advice in thi 07679 800855. For any new consultations, or to pri- please send your correspondences to <u>consultations</u>
We really value your feedback to help us improve to feedback form to this letter and welcome any comm
Yours sincerely
Gilitan Fensome Sustainable Development and Regulation Thames Valley

28 APRIL 2015

KENTISH TOWN NEIGHBOURHOOD PLAN - PRE-CONSULTATION COMMENTS 23 APRIL -

APRIL 2015

APPENDIX 15

ds that everyone, wherever they live, should have accessible natural greenspace: st 2 hectares in size, no more than 300 metres (5 minutes waik) from home one accessible 20 hectare site within two kilometres of home; essible 100 hectare site within five kilometres of home; and essible 500 hectare site within ten kilometres of home, plus um of one nectare of statutory Local Nature Reserves per thousand population.

> an to make small sites greener and to enhance s and food-growing projects (including e with the advice, which we have given above.

the Plan

which we would expect to see covered in such a

cts on biodiversity are expected. The only case d is in the case of the proposed decking over of it to Policy D2 at page 18 of the Plan). As a of such a proposal and we would advise your losal, which would not have negative effects on

is letter only please contact Gillian Fenzome on ovide further information on this consultation s@natura/england.org.uk

hu service we offer. We have attached a nents you might have about our service.

5 at 3

1 Office Service Excellence Standard

217

Date: 22 January 2015 Our ref: 8949/142312	He may we we we
Mr Mark Fessey Principal Consultant Policy and Appraisal AECOM 6 -8 Greencoat Place London SW1P 1PL	Customer Services Hambeam House Crowe Business Park Electra Way Crowe Cheshire CW1 6JC
BY EMAIL ONLY Dear Mr Fessey, Kentish Town Neighbourhood Forum – Consultation Report Thank you for your consultation on the above dated 16/0 Natural England is a non-departmental public body. Our environment is conserved, enhanced, and managed for thereby contributing to sustainable development. Natural England has no substantive comments to make bourger, we offer the following conserved.	01/2015. r statutory purpose is to ensure that the natural the benefit of present and future generations,
however, we offer the following general comments The Sustainability 'topics' considered include those that addressed in such a document, especially in respect of I 'Paragraph 5.1.3 refers to 'Enhancing, preserving and im green spaces and playgrounds, improving and greening biodiversity'', this s to be welcomed and encouraged. <u>Section 6.3 – Biodiversity and Green Infrastructure</u> Paragraph 6.3.2 under key messages has good links to (NPPF) and seems comptant with Paragraph 109 of the coherent ecological networks that are more resilient to c referenced also. This is part of the section on minimising gains.	biodiversity. nproving existing spaces, and providing new, the local street environment and promoting the National Planning Policy Framework a NPPF, however, reference to establishing current and future pressures, should be
This could be achieved through green chains/links/corrid can link fragmented green spaces, provide opportunities 6.10 of the Plan) Table 8.1 Strategic Environmental Assessment Framew topics identified in the strategy are those that Natural En The approach and methodology is in line with advice that For clarification of any points in this letter, please contact further consultations on your Order, please contact <u>cons</u>	s for walking and cycling (linking in with Section rork, as commented above, the issues and ngland would wish to see in such a document, at would be offered by Natural England. ct David Hammond on 0300 060 1373. For any
Page 1 of 2	2

.B Canden.	
60	
Vickers SW1: Policy has been amended along the lines suggested by LB C	
Benjamin Vickers	Discolate Dallary
Email	
10	

We really value your feedback to help us improve the service we offer. We have attached a feedback form to this letter and welcome any comments you might have about our service.

Yours sincerely.

David Hammond Lead Advisor Sustainable Development & Regulation Thames valley Team

AP	PEI	ND	IX	1	5

SW1: Policy has been amended along the lines suggested by L.B.Camden.		D2 : Text of D2 has been amended. Network Rail has said the policy is not alfordable at the mesent time. However as bird values rise, the onlicy will	become more feasible. When there is development interest in the site, there will obviously be a dialogue with Network Rall.	D3: Policy has been amended along the lines suggested by L B Camden.	D4: Policy has been amended along the lines suggested by L B Camden.	GO1: The map is correct, the area of the nursery is not shaded in. Site 270 on Camden Policies Map is St Benet and All Saint's Garden which is clearly shown on the NP map. The text for Local Green Spaces has been expanded to identify why each space has been selected for this categorisation.	GO2: After discussions with L B Camden the text of this policy has been amended.
Benjamin Vickers Planning Policy	Officer Strategic Planning and Implementation Regeneration and	Planning L.B. Camden					
Email							
27/04/15							
 Copies of L B Camden's comments follow on the next nine pages). 	Please find attached the councit's comments regarding the Kentish Town Neighbourhood Plan.	If you have any questions, I am happy to help.	Kind regards,				

APPENDIX	15	

91.LB Camden's comments 27/04/15 Email	Benjamin Vickers Planning Policy Officer Strategic Planning and Implementation Regeneration and Planning L B Camden L B Camden	CC1: Policy has been amended along the lines suggested by L B Camden.
	Planning Policy Officer Strategic Planning and Implementation Regeneration and Planning L B Camden L B Camden	
	Regeneration and Planning L B Camden	CC3: Policy has been amended along the lines suggested by L B Camden. Each pub now has a description added explaining why it should be listed as an Asset of Community Value.
		CC4: The Policy has been amended thus "In support of and as a local interpretation of L B Camden's policy DP10, the net floorspace associated with the following stores will be protocted. These stores have been identified as attaining the applied standard in DP10: each store is more than 5-10 minutes walk away from alternative provision or is situated close to a nursing home."
		All Site Specific Policies: The nine Site Specific Policies have been reduced to seven. There is now a separate section of policies called "Spatial Policies". These Spatial Policies include the Town Square policy and the Industry Area policy. This reorganisation overcomes the problems mentioned by L.B. Carnden in the comments on the following pages. Each of the sites will be available for development.
		SSP2: Please note the reply from KTNF to Comment 79 from the GLA. KTNF has taken the amendments suggested by LB Camden into the new Policies SP2 and SP2a. Camden and the GLA have accepted the new versions of the policies.
		SSP3: Policy has been amended along the lines suggested by L.B. Camden and by Transport for London.
		SSP7: The text has been amended as suggested by L B Camden. KTNF is asking for discussions with Camden about the use of this site as the Council's Community Investment Programme regarding this site has not yet been published.
		SSP8: Policy has been amended along the lines suggested by LB Camden.
		SSP9: Policy has been amended along the lines suggested by LB Carnden.
		Other comments: Text on pp.6, 9, and 10 has been amended along the lines suggested by L.B.Camdon. Getting Around Project 2 has been replaced by a Cycle Hire Scheme Project. Maps have been improved.

APRIL 2015 28 1 KENTISH TOWN NEIGHBOURHOOD PLAN - PRE-CONSULTATION COMMENTS 23 APRIL

Camden Council comments on Kentish Town Neighbourhood Plan - Pre-Submission consultation version (March/April 2015)

At this point in the plan's preparation we are making informal officer-level comments on the Neighbourhood Plan with particular regard to the effectiveness and clarity of the plan and its consistency with borough and national policy. This includes input from relevant council departments. We hope the Forum will find these comments helpful in taking the Neighbourhood Plan forward. Officers would be happy to answer any questions you have regarding our suggestions.

Ref	Comment
Comment	s on planning policies
SW1	We acknowledge the aim of businesses and welcome the difficult to implement.
	floorspace. The number of considered as a criterion for
	We would suggest the poli floorspaces suitable for sm <u>Land Review</u> notes there is start-up spaces such as ine spaces.
	It would be helpful to have need for employment pren the type of accommodatio evidence to suggest that is suitable accommodation if particular growth opportun the local workforce? Would addressing local aspiration
D1	The effect of Policy D1 on proposals for the Kentish T consideration. The redevel industry area to provide a in the layout, height and m policy should refer to the
	development is compatible setting, scale and massing today might restrict the po anticipated by Policy SSP2

APPENDIX 15

of this policy is to protect small he intent, however as drafted it will be

able to influence land use matters such as f employees cannot therefore be for making decisions.

licy should focus on promoting mail businesses. The Council's <u>Employment</u> is an unmet demand for new types of ncubators, accelerators and co-working

e further evidence of the levels of unmet mises within the neighbourhood area and on which is being sought. Is there local businesses are unable to secure f they wish to expand and are there nities for the harnessing of skills within ld the stock of vacant floorspace assist in ns?

the viability and deliverability of the Town Industry Area needs careful lopment and intensification of the wider mix of uses would result in changes massing of buildings across the site. The role of design in ensuring that e with the identified view in terms of p. Protecting the view exactly as it exists positive opportunities for change

D2	The feasibility of this policy should be established through dialogue with Network Rail.
D3	We welcome the inclusion of a design policy in the neighbourhood plan and the supporting photographs. There is potentially an opportunity to provide further information regarding the characteristics of these case studies that the Forum considers make a positive contribution. This detail could be set out in an Appendix to the Plan.
	We also suggest some wording changes to improve the clarity and effectiveness of this policy:- Criterion (b) – rather than just reinforce we suggest adding "and enhance"; the reference to local street scene may be deleted as character can also relate to townscape. This would bring the policy in line with paragraph 64 of the NPPF.
	Criterion (c) – extrapolate may be misinterpreted. We suggest changing this to "drawing upon positive aspects of character"; the list of design cues could include "grain" – this is a very important aspect of character and refers to the variety of plot sizes, which are often of historic significance.
	Criterion (d) - "a precise match" is an onerous requirement and may not be achievable. Rather than referencing one type of material within the policy, we suggest that materials used should be appropriate to the use and character of the proposal. You could refer to good quality materials that complement the existing palette of materials used in Kentish Town. Please note the <u>Fortune</u>
	Green and West Hampstead Examiner requested the removal of "red brick and London stock brick of existing development" from the Design & Character policy. Criterion (e) the word "modern" can be misinterpreted. We would suggest referring to opportunities for high quality innovative design unless this would be harmful to areas of homogenous architectural
	style. Note that NPPF paragraph 63 identifies the value of outstanding or innovative designs in raising the standard of design more generally in the area.
D4	It is welcomed that the Neighbourhood Forum has identified locally important buildings. The photos and descriptive text provide valuable explanation of the value of the asset to the local community. For the sake of transparency and consistency in assessment, we would recommend cross-reference to the selection
	criteria used for the Council's Local List. All assets had to satisfy a minimum of two of these criteria with a least one being either criteria (i) or (ii):- (i) Architectural significance; (ii) Historical Significance (iii) Townscape Significance (iv) Social significance. This could be presented as a table in an appendix to the plan. This
	would make it easier to defend the significance of these assets and avoids the practical complexity of having a number of 'lists' of buildings of local interest which have been defined using different criteria.

D4	Willingham Close Estate – Programme plans are at a rationalise large areas of g to enable the development
GA	It is welcomed that the Fo
G01	Factual issue - please note Camden's Policies Map and includes land which is the
	We welcome that the polic neighbourhood area. We se expanding the policy to en successful management of contributions.
	It is, however, unclear why not shown in the Neighbou
	Local Green Space is a par National Planning Policy Fr strong level of protection identified and appraised ag evidence could potentially Plan – this would give you importance. Please see the <u>Council</u> to support their Si Council's website).
GO2	The policy does not appea amenity land under any cir proposals providing signific improvements to public op would be taken into accou policy setting out how suc
GO3	This policy is welcomed ak BAP.
CC1	It is welcomed that the po It would not have been po the absence of this materi
	To ensure that developme relevant, necessary and m words "where appropriate" introduce the list of criteri

KENTISH TOWN NEIGHBOURHOOD PLAN - PRE-CONSULTATION COMMENTS 23 APRIL - 28 APRIL 2015

APPENDIX 15

although Community Investment very early stage, there is an intention to garages, parking and underutilised space at of 7 new homes.

orum has identified this issue as a CIL

e that the mapped area of open space on d page 25 of the Neighbourhood Plan garden of a privately owned nursery.

icy seeks to safeguard open space in the suggest consideration could be given to ncompass the enhancement and of green space, e.g. through developer

y site 270 on Camden's Policies Map is jurhood Plan.

rticular designation introduced by the ramework (para. 77). It provides a very for local green space – spaces should be gainst a transparent set of criteria. This y form an appendix to the Neighbourhood a chance to explain why is space is of the example used by <u>Havant Borough</u> Site Allocations DPD (available on the

ar to support development of housing incumstances and it is unclear how icant community benefits, eg. pen space or new affordable housing unt. The plan could include a criteria based ch proposals would be managed.

long with the reference to the Camden

olicy no longer requires these documents. ossible to refuse a planning application in rial.

ent briefs provide information which is naterial to the application, we suggest the e" or "which may include" are used to ria. This should ensure that only

appropriate information is provided with the planning application. It is welcomed that the policy now features a floorspace threshold for non-residential schemes. It is also noted that the reference to the Council favouring certain proposals has been deleted. CC3 As worded, this policy is a community project rather than a planning policy. The Forum would need to seek the listing of the pubs as an Asset of Community Value in accordance with the procedures set out on the Council's website. We welcome the Forum's desire to safeguard the community's pubs through the planning system. We suggest including a locally tailored version of the pub protection policy which has been published in the Council's Draft Local Plan (Policy C3). CC4 We understand the Forum's aims to protect convenience shopping within the neighbourhood area. As advised previously, although planning policies are able to protect the use of the building as a shop (A1), these convenience stores are free to change to any other type of shop without planning permission. As worded, this would not be a planning policy. It will be important that the status of the site specific policies in All Site the plan is clearly expressed. Page 36 suggests the policies are Specific "allocations". Policies The examination for the Fortune Green and West Hampstead Neighbourhood Plan tested this issue. In his report, the Examiner stated that neighbourhood plans can allocate land for development. However, in doing so this must be accompanied by a formal appraisal of options, including an assessment of individual sites (e.g. an SEA) and assessment of a policy's viability. Viability appraisal is used to test the cumulative impact of obligations on a site (such as new public open space) and the impact this would have on the delivery of development - policies must not deter development from taking place (paragraph 173 of the NPPF). This would only apply to substantive policy requirements extending beyond the adopted development plan (including site allocations). In the absence of viability testing, such requirements would be treated as community aspirations which the Council would take into account in determining planning applications. The Neighbourhood Plan should also consider whether each of the sites are deliverable too. It is important that landowners (including the Council) have confirmed that the sites will definitely be available for development. SSP2 The Greater London Authority is seeking further evidence from Camden Council to justify the policy included in our recent Draft

2015 APRIL 28 1 APRIL - PRE-CONSULTATION COMMENTS 23 KENTISH TOWN NEIGHBOURHOOD PLAN Local Plan consultation Policy G1 – 'Delivery and location of growth' and the priorities set out for the comprehensive redevelopment of Regis Road (para. 2.32 – 2.34).

If the site is to remain as an allocation in the Plan, we suggest waiting to submit the plan until the scope and timetable for undertaking this work is clearer. An alternative would be for the policy to remain as guidance setting out the community's aspirations which would be taken into account for planning purposes. The policy would also be used to influence the approach used in the Local Plan.

Please also be aware of the discussions raised during the neighbourhood plan examination for Fortune Green and West Hampstead on the allocation of sites, as highlighted above. In particular, the need for an allocation to be accompanied by an assessment of sites (through the SEA) and viability testing was highlighted. Viability testing would be expected to support a policy which introduces requirements which go beyond those in the adopted development plan -please see paragraphs 5.3 and 5.4 of the Examiner's published report.

Notwithstanding these issues, we are pleased to see that the Forum's aspirations are broadly consistent with those of the Council. We also welcome the safeguarding of the recycling centre through criterion I.

The policy will need to provide greater clarity on which employment uses should be retained and the type of space the Forum would want to see re-provided through the development, and what kinds or sizes of business should be accommodated. More detail relating to the types of housing being sought would also be useful: 1a (f) and 1b (d) seem to suggest only housing for the elderly is needed.

The attractiveness and viability of ground floor employment space with residential above can be an issue. The site should be capable of supporting stand-alone employment buildings.

The policy helpfully references the height of buildings as an important consideration which could adversely affect views. Criteria 1 a d) - "must not obstruct" implies very limited flexibility. Wording such as 'resisting proposals which would harm the view' would allow development which is compatible with safeguarding the view's qualities.

Site Policy 1c - The change of use from office to residential under permitted development rights is subject to the condition that a

	 developer applies to the Council for a determination of whether prior approval (before the commencement of development) is required for transport and highways impacts, contamination risks and flood risks. It is difficult to envisage how the overarching approach of Policy SSP2 can override or add to this approach (although as you will be aware the Council is seeking to introduce an Article 4 which will provide greater protection of office floorspace, including in Kentish Town; it is also noted that that the permitted development rights are temporary and for a property to benefit, residential use has to begin by 30 May 2016 - the situation, therefore, remains a fluid one). Highgate Road - Linton House was granted prior approval (change of use from offices to residential, 1st to 4st floors and subsequently basement and ground floors to gym and residential foyer). 	
	The CIP programme sites of 25-37 Greenwood Place and the Highgate Road Day Centre received planning approval (2013/5947/P) for redevelopment during December 2013.	
	Please note under criterion (o) car free would include provision for disabled people.	
6	Page 35 refers to Camden's UDP which no longer exists. Further detail on how the Council implements noise controls is set out in Camden Planning Guidance 6: Amenity (chapter 4: Noise and Vibration) in line with Development Policy DP28.	
SSP3	The range of acceptable uses should be highlighted in the main policy text. "No higher than surrounding buildings" would be unduly onerous. We suggest consideration of the wording used in the Fortune Green and West Hampstead Neighbourhood Plan "new buildingsrespect and sensitive to the height of existing buildings in their vicinity and setting" (Policy 2, criterion vi.); the emphasis should be on achieving an appropriate relationship rather than imposing a height threshold.	
	The views of Transport for London on relocation of the bus stop should be sought.	
SSP7	The site is occupied by Camden Community Law Centre (CCLC), Camden Citizens Advice Bureau (CCAB) and Volunteer Centre Camden (VCC) – all key VCS organisations that the Council has a funding relationship with. CCLC and CCAB are mentioned in the Plan but VCC isn't.	
	It should be noted that as drafted, the policy may not be compliant with the council's strategic policy seeking the retention of	

	employment sites. Preferre be housing.
	The Council has agreed to the Community Investment Pro the sale of sites is being related the borough.
	A restriction upon the use of leisure/entertainment uses property. The council there has it is likely to affect the
	We would advise further co the disposal process of this
	Matt Sales: Interim Head of 020 7974 2996
	Matthew.Sales@camden.go Andy Sadr: Senior Area Rev Andy.Sadr@camden.gov.uk 020 7974 6690
SSP8	The reference to improving and tree planting is welcom area concerning the width o pedestrians. There are also
	The SEA refers to the "sign economy" of redeveloping a environmental benefits of a such as improved air quality suggest more detailed test site / an option which allow employment floorspace as a for creative workspace (bei
SSP9	Ragian Street garages (cour the Neighbourhood Plan not the indicative Community In 34 homes (18 private and schemes in CIP's local grow consultation planned in (Jun taken to Camden's Cabinet

KENTISH TOWN NEIGHBOURHOOD PLAN - PRE-CONSULTATION COMMENTS 23 APRIL - 28 APRIL 2015

APPENDIX 15

ed alternatives use where justified would

the disposal of this site as part of its ogramme. The funding generated from invested in homes and schools across

of building solely for

is likely to significantly de-value the fore has concerns regarding this policy delivery of other CIP projects.

onsultation with colleagues involved with s site. Details below:

Community Investment & Regeneration

iv.uk

view Surveyor

the public realm with better pavements ned. There is a particular issue in this of pavements for the current volume of traffic speed and volume issues.

hificant positive effects in terms of the this site as a mixed use scheme. The a housing-led scheme are acknowledged, y and reduction in noise levels. We ting of an employment led option on this vs retention of the existing level of this site has employment potential, e.g. ing located opposite Spring Studios).

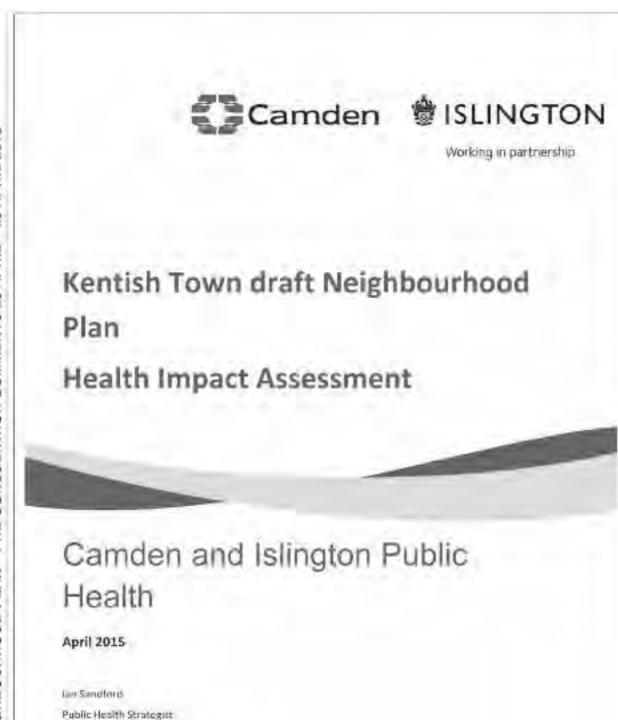
incil land) abutting 51 Raglan Street – ites there is space for 9 homes, whereas investment Programme aspiration is for 16 affordable). This is one of the with fund mini programme with community ine) 2015. A proposal would need to be tater in the year.

Page 6	"those outside the borders of Conservation Areas have no special protection unless they have been Locally Listed" – this would also include buildings with a statutory listing.
Page 9 – Community Infrastructure Levy	"In areas that have put in place a Neighbourhood Development Plan the neighbourhood funding element passed on to Neighbourhood Planning Forums is 25% of Levy receipts for development in their area". The Council is now more advanced in developing the spending system for local CIL projects which would be funded by the 25% proportion of CIL. The proposed system is that ward councillors will determine what the 25% gets spent on. If there is a neighbourhood plan in place, its priorities for infrastructure will be an important consideration fo funding.
Page 9	"Development of land" paragraph - for the avoidance of doubt, it would be worth stating the distinction between policies and projects here.
Page 10	"non retail facades" - should refer to uses
Getting around project 2	It is not clear how this project relates to existing Planning Policy and Guidance. We assess the appropriate level of cycle parking using the standards set out in Appendix 2 of Camden Development Policies as well as the London Plan (FALP). This applies a threshold of 500sqm in most cases so not all developments would be expected to provide cycle parking. Camden Planning Guidance 7 – Transport sets out design standards the Council would expect cycle stands to achieve (in relation to security and accessibility). It is welcomed there is reference to cycle hire schemes. There is a particular opportunity to promote the extension of the London Cycle Hire scheme to Kentish Town. The cycle hire scheme has been a key objective when the Council seeks to secure financial contributions towards pedestrian, cycling and environmental improvements via S106 agreements. The Council is also seeking the roll-out of the 'Legible London' scheme across the borough (as detailed on P.176 of the Core Strategy. Please note that we seek to secure car capped developments where some on-site parking is deemed to be acceptable (e.g. GPDO applications for a change of use from office to residential where existing parking spaces are to be retained). This helps to ensure that development does not impact on the operation of the
Maps	Controlled Parking Zone. The on-line maps low resolution makes them difficult to read. We suggest trying to enhance the resolution.

92. [Health Impact Assessment copied on the next 27/	Date 1	Email or Box	Email or Box Name and Address	Relevant Policies, Action Taken	Resson for Non-Action
[seven pages]	27/04/15	Email	Benjamin Vickers Planning Policy	Community & Culture Project 2 has been deleted from the Plan	Support noted for policies: SW2; SW3; D1;
Please find attached a Health Impact Assessment of the plan developed by colleagues from the council's public health team to be considered as part of the consultation.			Uncer Strategic Planning and Implementation Regeneration and Planning		D2: U4: GUT; GU2; CU4; SSP1; SSP2; SSP3; SSP6; SSP8: Getting Around Projects 1 and 2; Community & Culture
If you have any questions regarding the content of the report, Ian and I are happy to help.			L b Camden		Project 1.
Kind regards.					

KENTISH TOWN NEIGHBOURHOOD PLAN - PRE-CONSULTATION COMMENTS 23 APRIL - 28 APRIL 2015





Introduction

APRIL 2015

28

1

APRIL

- PRE-CONSULTATION COMMENTS 23

PLAN.

KENTISH TOWN NEIGHBOURHOOD

A health impact assessment (HIA) helps ensure that health and wellbeing are being properly considered in planning policies and proposals. HIAs can be done at any stage in the development process, but are best done at the earliest stage possible. HIAs can be done as stand-alone assessments or as part of a wider Sustainability Appraisal, Environmental Impact Assessment, or Integrated Impact Assessment

Health Impact Assessments (HIA) consider the potential impacts of planning policies and decisions on health and health inequalities. They identify actions that can enhance the positive effects, and mitigate, or eliminate, the negative effects of developments. Undertaken prospectively HIAs provide an opportunity to assess proposed developments from a wide range of perspectives, including that of the community, and can follow up the impact of development from planning to construction and completion.

The draft Kentish Town Neighbourhood Plan

While the Camden Local Plan lays out a vision of future development for the whole borough, the needs of individual areas within Camden can vary. Neighbourhood Plans are optional documents that detail further development priorities for individual communities. The draft Kentish Town Neighbourhood Plan is community-led and is written by the Kentish Town Neighbourhood Forum.

As the Kentish Town Neighbourhood Plan adds more detail to the Camden Local Plan, the absence of specific references to policies that impact on health and wellbeing that are already referenced in the Camden Local plan should not lead to the assumption that this has been overlooked in the draft Neighbourhood Plan.

Methods

This review assesses the draft Kentish Town Neighbourhood Plan using the Healthy Urban Development Unit's Rapid Health Impact Assessment Tool.

The assessment tool takes an evidence-based approach to integrating health into urban. planning, and takes into account legislation and policy changes both nationally and in London that relate to health and spatial planning.

The Rapid Health Impact Assessment Tool identifies eleven broad determinants that can be influenced by spatial planning:

- · Housing quality and design
- Access to healthcare services and other social infrastructure
- Access to open space and nature
- Air quality, noise and neighbourhood amenity .
- Accessibility and active travel
- Crime reduction and community safety
- Access to healthy food
- Access to work and training
- Social cohesion and lifetime neighbourhoods .
- Minimising the use of resources •
- Climate change .

The draft Kentish Town Neighbourhood Plan was reviewed against wider determinants described above, taking into account available evidence and best practice from elsewhere, to identify whether the proposal was likely to have positive or negative impacts, or where there appeared to be gaps in considering the wider determinants. It was noted that some of the wider determinants are addressed in Camden's Local Plan, and it would not be expected that the Neighbourhood Plan would also address those determinants.

The resulting analysis (included in the appendix) was coded as below:

2 Page

070 7577 1238

11

Ian.sandford@lsington.zov.uk

+

The policy broadly addresses the determinants appropriate to that policy, but changes are likely to strengthen the policy

The policy does not fully address the appropriate determinants and changes are recommended to ensure that appropriate measures are considered by planners and developers.

Health in Kentish Town.

The Kentish Town Neighbourhood area is not coterminous with the Kentish Town ward, therefore Census 2011 data on health and wellbeing is likely to be only generally applicable to the residents of the plan area.

Life expectancy at birth for men is lower in Kentish Town (76.7 years, 2009-2013) compared with all other Camden wards. The average life expectancy for men in Camden is 80.4 years. For women, life expectancy at birth is second lowest of Camden wards (80.4 years, 2009-13) and Camden as a whole (85.6 years).¹

In the 2011 Census, there were similar proportions of residents in Kentish Town ward who described their general health as "very good" compared with the borough of Camden (53%), slightly higher than London (50%) or England (47%). The proportion describing their health as "good" (31% in Kentish Town and Camden) was slightly lower than London (33%) or England (34%). The proportions of people who described their health as bad (4%) or very bad (1%) were similar in Kentish Town compared with Camden, London and England.

In 2011, 7% of Kentish Town residents were limited a lot in their day to day activities, similar to Camden and London bit lower than England (8%). Another 7% of residents were limited a little in their daily activities, again similar to Camden and London, but lower than England (9%).

Similar proportions of Kentish Town residents have a serious mental illness (2%) or diagnosed anxiety or depression (11%) compared with Camden, and mental health need is known to be high in Camden.

Summary of Results

The draft Kentish Town Neighbourhood Plan brings policies to the planning system that are important for the local community. The Kentish Town Neighbourhood Forum has identified a number of aspects that would be likely to improve health and wellbeing in the area, including the proposed "Kentish Town Square", which would provide a focus that would enhance community cohesion. The draft plan also identifies areas for new housing, including affordable housing, and the retention and creation of employment space. The draft plan has a number of policies that support health and wellbeing through increased physical activity, as well as general amenity. The draft plan recognises the importance of local convenience stores and has identified seven such stores that it seeks to protect. The positive impacts are likely to apply to mental health and wellbeing as well as physical health.

GLA. http://data.london.gov.uk/dataset/life-expectancy-birth-and-age-65-ward accessed 27th April 2014.

3 Page

APRIL 2015 28 1 PRE-CONSULTATION COMMENTS 23 APRIL 1 KENTISH TOWN NEIGHBOURHOOD PLAN The draft plan supports new health and education provision, although the need for new provision is not clearly established. The area has two large modern GP practices which, along with the Peckwater Centre, also provide community health services. Consultation with NHS England (which commissions GP services) and Camden Clinical Commissioning Group (which commissions community health services) should be consulted regarding future health provision. The Annual School Places Planning Report (July 2014) did not identify a need for new school places in the area.

Conclusions

Overall, the proposed plan is likely to have a beneficial impact on health for residents in the Kentish Town Neighbourhood Area, and introduces policies that are important to the local community.

4 Page



Housing	
Policy D2 provides that, should the accommodation, including affordal Area, which includes the provision	Policy D2 provides that, should the railway land in the area be rafted over, applications would be supported if new well-designed residential accommodation, including affordable and social housing, were included. Policy SSP2 supports comprehensive redevelopment of the Kentish Town Industrial Area, which includes the provision of affordable housing. Housing, Including affordable housing, is also included in policies SSP4, SSP5, and SSP8.
Access to public services	11
Policy SSP1 proposes provision for new healthcare which, along with the Peckwater Centre, also provi England (which commissions primary care) and Car The Annual School Places Planning Process (July 20 planning process and new housing is taken into acc Places Planning Process. The most recent report (h identify a need for additional school places in the a	Policy SSP1 proposes provision for new healthcare and educational facilities. There are two large GP practices in the area located in modern premises, which, along with the Peckwater Centre, also provide community services. Any proposals for new healthcare provision should be discussed with NHS England (which commissions primary care) and Camden Clinical Commissioning Group (which commissions community health services) at an early stage. The Annual School Places Planning Process (July 2014) did not identify a need for new education facilities in the Kentish Town area. This is an annual planning process and new housing is taken into account in the process. Community & Culture Project 2 should take into account Camden's Annual School Places Planning Process. The most recent report (http://www.camdendata.info/AddDocuments1/Forms/DispForm.aspx?ID=694) in July 2014 did not identify a need for mediate and the account canden's Annual School Places Planning Process. The most recent report (http://www.camdendata.info/AddDocuments1/Forms/DispForm.aspx?ID=694) in July 2014 did not identify a need for additional school places in the area in the medium to long-term.
Opportunities for physical activity	
Policy SW2 resists erosion of retail secondary front done on foot or bike. Should the railway land in the provided (along the same alignment of the railway) the provision of community leisure facilities. "Getti including traffic calming measures and cycle racks.	Policy SW2 resists erosion of retail secondary frontages. A good local retail offer is more likely to encourage local shopping trips, which are more likely to be done on foot or bike. Should the railway land in the area be rafted over, Policy D2 requires that a contribution to a new pedestrian / cycle thoroughfare is provided (along the same alignment of the railway) Policy SSP1 includes improved pedestrian crossings and a north-south cycle route. Policy SSP2 supports the provision of community leisure facilities. "Getting around" projects 1 & 2 support a range of measures that are likely to encourage walking and cycling, including traffic calming measures and cycle racks.

Policy D1 protects views of Parliament Hill from the Kentish Town Station/Kentish Town Square area. The policy cites local support from their street + Air quality, noise and neighbourhood amenity

engagement with local people, where the view adds an important aspect to residents' amenity in the area. Should the railway land in the area be rafted over, Policy D2 requires that a contribution to a new pedestrian / cycle thoroughfare is provided (along the same alignment of the railway). Policy D4 seeks

5 Page

KENTISH TOWN NEIGHBOURHOOD PLAN - PRE-CONSULTATION COMMENTS 23 APRIL - 28 APRIL 2015

to protect features of architectural merit in the area. Aesthetic features add to local amenity and encourage walking and social interaction. The

Community & Culture project 1	e sasodoud	Community & Culture project 1 proposes a range of measures to enhance amenity in the area, including the provision of adequate public tollets.		
Access to open space	+			
Policy GOI supports the designatio protection against development fo on Council Estates	on of five s ir green an	Policy GOI supports the designation of five sites to be designated as Local Green Spaces. Local Green Space designation is a way to provide special protection against development for green areas of particular importance to local communities. Policy GO2 supports the protection of existing open spaces on Council Estates		
Accessibility and Transport	+			
Policy SW3 protects against the ero to travel by car.	osion of se	Policy SW3 protects against the erosion of secondary retail frontages. A good local retail offer is likely to encourage local shopping, which reduces the need to travel by car.		
Crime and community safety	*			
Policies include active frontages, w	rhich will e	Policies include active frontages, which will enhance natural surveillance on streets which helps to deter crime and anti-social behaviour.		
Access to healthy food	+			
		4. Note that the second cond second cond second cond second Employment and training + Policies SSP1, SSP3, SSP6, and SSP8 support the provision of employment uses. Policy SW1 supports the retention of existing businesses employing up to 20		
---	---	---		
Policies SSP1, SSP3, SSP6, and SSP8 support the provision of employment uses. Policy SW1 supports the retention of existing businesses employing up to 20	Employment and training +			
	Policies SSP1, SSP3, SSP6, and SSP8 support the provision	provision of employment uses. Policy SW1 supports the retention of existing businesses employing up to 20		
	Social capital and social cohesion + +			

KENTISH TO

eminimisation = ences to resource minimisation were found, although the draft Camden Local Plan does address this issue. change + hbourhood Plan supports Camden policies which state that buildings and services will be expected to achieve a reduction in carbon dioxide s of 20% from on-site renewable energy generation (which can include sources of site-related decentralised renewable energy). r shown on the next five pages 27/03/15 Email Ed Britton change Comprehensive development: KTNF welcomes the support of a comprehensive development: KTNF welcomes the support of a comprehensive development: KTNF welcomes the support of a comprehensive development: KTNF welcomes the support of a comprehensive development: KTNF welcomes the support of a comprehensive development: KTNF welcomes the support of a comprehensive development: KTNF welcomes the support of a comprehensive development: KTNF welcomes the support of a comprehensive development: KTNF welcomes the support of a comprehensive development: KTNF welcomes the support of a comprehensive development: KTNF welcomes the support of a comprehensive development: KTNF welcomes the support of a comprehensive development.
aft Camden Local Plan does buildings and services will b can include sources of site-r Ed Britton Associate Director
buildings and services will b can include sources of site-r Associate Director
27/03/15 Email Ed Britton Associate Director
discuss any of the points raised by Lend Lease are ease feel free to give me a call. included in the Spatial Policy SP2 in the Submission Plan.
SSP4: The text in the Submission Plan has been amended to include Lend Lease's suggestions.
SSP8: The text in the Submission Plan has been amended to include Lend Lease's suggestions.
D4: The text in the Submission Plan has been amended to include

APRIL 2015 1 28 KENTISH TOWN NEIGHBOURHOOD PLAN - PRE-CONSULTATION COMMENTS 23 APRIL

Consultation Response to KTNF Development Plan Kentish Town Neighbourhood Fonim Kentish Town Community Centre; 17 Busby Place, London NW5 25P

27 April 2015

Dear Sir/Madam

GLHearn

Representations to the Draft Kentish Town N 2030

On behalf of Lend Lease, GL Hearn is pleased to Neighbourhood Forum (KTNF) Development P consultation until 27 April 2015.

Lend Lease are leaders in sustainable urban rep large-scale complex projects in global cities. Ex The International Quarter at Stratford and Elepha

We welcome the opportunity to provide comm considered by KTNF in the on-going preparation

Status of Site Specific Policies

It is relevant to consider the status of site specifi Plan, as this is a matter that has recently been co Hampstead and Fortune Green Neighbourhood Examiner confirmed that a neighbourhood can qualifying body should carry out an appraisal of against clearly identified criteria," as stated at par

The Forum subsequently clarified that the site s was agreed that the text expressed the local con agreed to this approach, as there was no visibili might otherwise be placed on the identified site beyond the requirements in the development plan

We also note the importance of proportionate a and the approach taken within the plan. As stal should be drawn upon to explain succincily line. neighbourhood plan or the proposals in an Order.

The second secon and the second state is the second state

consult with the Kentish To

local

The

Policy SSP1 supports propr Prince of Wales Roa

for 2,

The Neighbourhood Plan s

Climate change

emissions of 20% from on

93. [copies of letter shown on the

Dear Sir / Madam,

Should you wish to discuss within our letter, please feel

10

Kind regar

В

n behalf of Lend L presentations to th

6 de.

No references to resource

Resource minimisation

	Gli Myler y Lamita (1950 High dedinion Chorine W/CH4 (255) Y - La (2516-729) (W/T coheni his eri
ighbourhood Forum D	evelopment Plan 2015
submit representations I	to the dealt Knotich Town
en 2015 - 2030, which	has been published for
prevention with a proven imples of recent regene	has been published for track record of derivering ration in Landon Include
eneration with a proven amples of recent regene nl Park, Elephant & Cest	has been published for track record of delivering ration in Landon Include
eneration with a proven i amples of recent regene ni Park, Elephant & Cest ents on the draft below if the new plan. policies within the Neig nsidered at an Examinato Development Plan.	has been published for track record of delivering ration in London Include le
eneration with a proven imples of recent regene in Park, Elephant & Cest ents on the draft below if the new plan. Policies within the Neig isidered at an Examinate Development Plan. I locate land for develop i options and an assess igraph 42 of the NPPF eather policies were not munity's aspirations for y appreisal to test the bit	has been published for insck record of derivering ration in London Include le. I and request these are hourhood Development on in Public for the West ment, but to do so " A sment of individual sites formal allocations and it the sites. The inspector urden of obligations that
eneration with a proven i imples of recent regene it Park, Elephant & Cest ents on the draft below if the new plan. policies within the Neig heidered at an Examinuto Development Plan. I locate land for develops options and in assess agraph 42 of the NPPF pecific policies were not munity's aspirations for y appreciat to test the bi- s, given that some requ- d robust evidence to su- ed at paragraph 40 of the	has been published for track record of derivering ration in London Include le and request these are hourhood Development on in Public for the West in this recent case, the ment, but to do so " A sment of individual sites formal allocations and it the altes. The inspector orden of obligations that lirements in the text go pport the choices made is NPPF. "The evidence
policies with a proven i mples of recent regene il Park. Elephant & Cest inte on the draft below the new plan. policies within the Neig isidered at an Examinuto Development Plan. I locate land for develop options and in assess graph 42 of the NPPF ecific policies were not munity's aspirations for appreisal to test the bit of obust evidence to su	has been published for track record of delivering ration in London Include le and request these are hourhood Development on in Public for the West in this recent case, the ment, but to do so " A

In the light of the Examiner's comments and an absence of specific evidence for each of the sites. we request that the draft KTNF site specific policies are identified as aspirations or guidance and not policy.

Site Specific Comments

Specific comments on draft Policy SSP2 (1a)

We consider that the promotion of this brownfield site for redevelopment and densification presents significant local and strategic opportunities to deliver much needed housing, more jobs, public realm and permeability.

Lend Lease's vision for future development in this location is in accordance with the draft reallocation proposed within the London Borough of Camden's draft Local Plan and we support KTNF's recognition of the range of opportunities that could arise from the redevelopment of the Regis Road Industrial Estate for mixed use development.

We also support the KTNF draft Plan providing clear guidance as to what a development would be expected to deliver at the site. However, whilst we support the majority of aspirations set out within SSP2 (1a), we request that some amendments are made, as set out below:

- Change of Use Points L and M refer to "Any change of use of the site will only be permitted if ...". For clarification, we request that the text is reworded to state "Comprehensive redevelopment should only be permitted if...".
- Parking Whilst the aspiration for a car free development is recognised, it will be essential that appropriate provision is made for Blue Badge permit holders. As such, we request that reference is made to this requirement at point O.
- Social Infrastructure (i.e. education, healthcare, public realm) We would support a requirement for a future development proposal to assess the impact it will have on social infrastructure and to include on-site provision, where necessary. Such an approach will ensure that any provision of social infrastructure on the site will respond to a need identified from up to date evidence.

We also request a point of clarification to be included within the text. As currently worded, we consider that the draft policy is ambiguous and it is unclear whether the future development would be expected to make provision for social infrastructure that mitigates the impacts of the development, or whether it would be expected to pick up any existing shortfall of facilities within the KTNF area or LBC.

Under current regulations, a future development would be liable for Community Infrastructure Levy (CIL) payments to both the Greater London Authority and LBC. It would also be required to make Section 106 obligations and contributions, where they are:

- necessary to make the development acceptable in planning terms 1.
- directly related to the development; and 2
- fairly and reasonably related in scale and kind to the development. 3.

(Town and Country Planning Act 1990 (as amended), and NPPF Pare. 204)

J/Phonorgiulal Field/001680 - LB CambrelRepubliNF Flags April 15 - Lend Lease doc

Page 2 of 5

APRIL 28 1 PRE-CONSULTATION COMMENTS 23 APRIL 1 KENTISH TOWN NEIGHBOURHOOD PLAN

2015

Therefore, we request that the text clarifies that the amount and type of social infrastructure to be provided on-site will be at least the minimum requirement to mitigate the impact of the development on existing facilities, unless demonstrated that it would be unfeasible or better provided elsewhere within the borough. Where it is demonstrated that on-site provision of facilities would be unfeasible or better provided elsewhere within the borough, then financial contributions towards off-site provision will be accepted.

For the avoidance of doubt, we would be unable to support any policy that requires the future development to make on-site provision for any pre-existing shortfall of facilities within LBC.

that this paragraph is reworded to state:

"A mixed use approach will be taken to the development of site, which will result in some residential buildings incorporating active commercial uses at ground level, where appropriate."

- key views and heritage assets are protected.
- plan, so as to avoid the risk of piecemeal and uncoordinated development.

We would also like to highlight that a development of this scale requires significant up front capital investment and delivery is often dependent on the sequencing of phases to enable delivery. As such, we request that the draft plan clarifies that reference to a comprehensive scheme relates to a planning application only and that the scheme may be delivered in phases.

Planning Framework - During our discussions with LBC, it has been agreed that, subject to

J IF InningLob FiledU22558 -15 Canded Report INF Reprint April 15 -Long Leona dag

APPENDIX 15

Mixed Uses - Justification; Paragraphs 3 and 4 indicate that employment uses will be provided at ground level with residential above, which we consider is too prescriptive a statement. Whilst a mixed use development is likely to take such an approach for many of the new buildings, it will not be appropriate across the whole site. For example, it is unlikely to be appropriate to locate underneath residential Uses above replacement space for large floor plate light industrial occupiers who wish to remain on the site. As such, we request

· Height - Justification; Paragraph 4 prescribes heights of between five and seven storeys as being appropriate across the site. As discussed above, there is a need for prescriptive policies to be justified by specific supporting evidence. In this case, such a prescriptive height requirement would be required to be justified by a townscape assessment. We also highlight that initial townscape analysis has been undertaken by our client, which demonstrates that height over seven storeys can be accommodated in the northern part of the site, due to the fact that the boundary is adjacent to the railway line and falls outside of strategic and local views. We request that the reference to specific heights on the site is removed from the KTNF local plan and that reference is made to a future development being required to undertaken robust townscape and heritage impact analysis to ensure that

Comprehensive scheme - We note the draft LBC Local Plan (February 2015) requires future development at the site to be brought forward for development in a comprehensive manner. We support LBC's requirement and request that it is reflected within the KTNF

adoption of the Local Plan and the reallocation, there would be a requirement to prepare a Planning Framework document that establishes more detailed requirements of any future development at the Regis Road site. It is anticipated that such a document would be prepared by LBC and include consultation with KTNF to ensure all parties have greater certainty over what will be delivered at the site. It is envisaged that the document would be

Page 3 of 5

directly informed by joint working, up to date evidence, design development and consultation that would be undertaken as part of a comprehensive planning application.

It is expected that the preparation of a Planning Framework would run concurrently with the preparation of a planning application to ensure that it is fully informed by all relevant and up to date evidence and material considerations. We would expect a planning application to be submitted after the Council's ratification of the Planning Framework.

In this context, we request that the draft KTNF plan is amended to insert the text below:

"A Planning Framework to provide further detailed guidance on the development of the area should be prepared prior to the submission of a comprehensive planning application. The preparation of the KTNF will be led by Camden Council in consultation with KTNF."

Specific comments on draft Policy SSP2 (10)

- Evidence We support the aspiration within the draft plan for the future development of the Murphy's site. However, we consider that the same policy approach would apply to this site as those for the Regis Road site, and request that the text is amended to ensure that any requirements are informed by up to date evidence and viability.
- Protected View (Policy D1) We also note the protected view that is proposed across the Murphy's site and would recommend further townscape analysis is undertaken to further justify the protection of a view that will have a significant impact on the future development potential at the Murphy's site, particularly within the context of Policy 3.4 of the Further Alterations to the London Plan (2015), which seeks to optimise housing output for different types of location within the relevant density range.

Specific comments on draft Policy SSP4 York Mews, Section House and Land around the Police Station

- Comprehensive Redevelopment We consider that there could be an opportunity to include the site within a wider master-plan for the area. If the wider site were to be considered as a whole, the SSP4 site may not be the best location for the aspirations identified in the text. As such, we request that the text recognises that a comprehensive approach to the wider Regis Road area may provide opportunities for the identified aspirations to be located elsewhere.
- Active Frontage Without the benefit of a masterplan exercise, we consider that it is
 premature to specifically identify York Mews for active frontage (refer to Justification; Point
 'a'). As currently written, the plan assumes that the existing route will remain in its current
 layout, which cannot be guaranteed. We request that Point 'a' is amended to state:

"Deliver appropriate levels of active frontage to strengthen the east / west desire line from the High Street along York Mews."

Specific comments on Draft Policy SSP8 Future development of the Veolia Council depot site

The text indicates that the sale and development of the site will be subject to the criteria identified. We request that the text is clarified to state that the criteria only relate to future development proposals at the site.

J Phonology, on Paper, 0291986 - LB Carebon Repúir (THP Repuire April 15 - Lond Lavius doc

As above, we consider that there could be an opportunity to include the site within a wider masterplan for the area. If the wider site were to be considered as a whole, the Council Deput site may not be the best location to deliver the aspirations identified in Policy SSP8. As such, we request that the text recognises that a comprehensive approach to the wider Regis Road area may provide opportunities for the identified aspirations to be located alsowhere.

Dratt Policy D3(d)

28 APRIL 2015

PLAN - PRE-CONSULTATION COMMENTS 23 APRIL -

KENTISH TOWN NEIGHBOURHOOD

We would recommand the narrative relating to London Stock brick to be moved from Policy D3(d), to the supporting 'Justification' text. The resulting text of Policy D3(d) would thus read 'Design proposals must be of the highest quality."

Conclusions

On behalf of the Lend Lease, we are grateful for the opportunity to comment on the KTNF draft Development Plan and request that our comments and suggestions are considered within the next revision of the document.

Should you require any further clarification, please do not hesitate to contact us

Yours faithfully.

Lif area attacking information had with Louisvice

GL Hearn

APPENDIX 15

I MARKED W.

Comment and Number	Date	Email or Box	Name and Address	Relevant Policies, Action Taken	Reason for Non-Action
94. [Comments continue on the next three pages]	28/04/15	Email	Anne Neale Crossroads	Thanked 28/04/15	Planning system: During the last few years permitted
How the Neighbourhood Plan fits with the planning system (p8/9) We are concerned that there must be public scrutiny and accountability in the planning process. If we have understood correctly that the need for a planning applications to be submitted to the local authority has been removed, we are concerned that this will make it	~~~		Warmen's Centre	Council Housing: Camden Council's requirement in a major development (50 homes or more) is for 50% attordable housing, of which 60% is social-affordable rented housing and 40% intermediate housing. Therefore, whenever the Plan supports affordable housing, it is supporting social-rented housing as well.	development rights existed (no planning applications necessary) for change of use from offices (B1) to housing (C3). An Article 4 Direction has new been made for specific areas of Kentish Town. This removes permitted
much harder for those most directly anected by any particular plan to object to planning applications. How the planning process will work, who exactly will be responsible, what checks are in place, etc. in the absence of the local authority's involvement needs to be obtended checkilly evolutioned and closely.				SSP6: Following this consultation, pedestrianisation of Wolsey Mews was considered but was not seen as feasible because of the increased traffic that would be rerouted onto Kentish Town Road.	development rights in these areas. You can look up the details by following this link: https://www.camden.gov.uk/co m/content/environment/plannin g-and-built-
monitored to ensure it works to the advantage of local communities living and working in the area. We look forward to more detailed information about this than is currently in the draft plan, and opportunities to ask questions.				including cycles. However, the widening and improvements of pavements in Wolsey Mews has been added to the Policy. Oycle lanes and more traffic lights in Kentish Town Road would not be viable. Traffic is already snarled up and cycle toron and works works up and cycle	environment/two/planning-polic y/office-to-residential-article-4- directions/ In 2015 new permitted development rights were passed for the conversion of
Vision and objectives (p11, see also p41) 3. Housing – it is vital that any housing development prioritise social housing available at social remts, not so-called "affordable" rents, which are close to market rents and beyond the reach of all but those on high incomes (it is estimated and income of £50,000 is needed for the rent to be 'affordable') We therefore propose that the Neighbourhood Plan commit to social rents and not 'affordable' housing. There are currently at least 25,000 people on Camden Council's housing waiting lists, and without a commitment to providing new homes at social rents, this will only get worse and promote social cleansing, the very opposite of what we understand the Neighbourhood Plan is meant to stand for. We have reservations and recommendations in relation to several Site specific Policies:				Itanes and more traffic lights would slow it down even more. SSP7: Following this consultation, the amendod policy now states that "The current occupiers are Camden Law Centre, Citizens Advice Bureau and Voluntier Citizens Advice Bureau and Voluntier Citizens Advice Bureau and Voluntier Citizens Advice Bureau and Voluntier Citizens Advice Bureau and Voluntier Citizens Advice Bureau and Voluntier Citizens Advice Bureau and Voluntier Citizens Advice Bureau and Voluntier Citizens Advice Bureau and Voluntier Citizens Advice Bureau and Voluntier Citizens Advice Bureau and Voluntier Citizens Advice Bureau and Voluntier Citizens Advice Bureau and Voluntier Citizens Advice Bureau and Voluntier and Advice Bureau and Advice Bureau and Advice Bureau and Advice Bureau and Advice Bureau and Advice Bureau and Advice Bureau and Advice Bureau and Citizens and the proposed access to the development site and disabled access to buildings, spaces and the ensured and maintained."	retail premises to restaurants / cafes; the conversion of retail premises to assembly and leisure; the conversion of sui generis casinos or amusement arcades to dwelling houses; and the conversion of storage or distribution premises to dwelling houses. This is government legistation and is not the responsibility of the Kentish Town Neighbourhood Plan.
이 가지 않는 것 같은 것 같은 것 같은 것 같은 것 같은 것 같은 것 같은 것 같					

KENTISH TOWN NEIGHBOURHOOD PLAN - PRE-CONSULTATION COMMENTS 23 APRIL - 28 APRIL 2015

Comment and Number	Date	Emeil or Box	Emeil or Box Name and Address	Relevant Policies, Action Taken	Reason for Non-Action
Policy GO1 and GO2 Green and Open Spaces (p24) This is a priority for us and we completely agree that any development which would reduce the amount of green and open space, including existing open spaces on council estates in Kentish Town should not be allowed. We agree with the proposals under Green & Open Spaces Project (p51).	28/04/15	Email	Anne Neale		
Policy SSP6: Wolsey Mews (p42) We agree with the proposals for Wolsey Mews, where we are based at No: 25. However we strongly urge the Neighbourhood Plan to be amended to include the pedestrianisation of Wolsey Mews, with access for deliveries to shops which back onto the Mews allowed only within restricted times. The Mews is dangerous for pedestrians, wheelchair users, children in buggies, and cyclists because despite being so narrow, it is used hy hin delivery vehicles including anticulated.					

APPENDIX 15



243

Comment and Number	Date	Email or Box	Name and Address	Relevant Policies, Action Taken	Reason for Non-Action
prame/buggtes and small children, low whom the pavement is not wide enough. With the conversion of two office buildings into flats underwey, and the building of two houses immediately next to our building. There will be an increase in residents flying in the Mews, for whom tack of adequate pavement will also be problematic.	28,04/15	Email	Arme Neale		
We do not think traffic (including bikes) should be encouraged to use the Mews as an alternative to Kentish Town Road. It would be much safer to promote Hammond Streed as an alternative because both the pavement and the road are much wider and therefore safer for both traffic and pedestrians.					
We apposed the introduction of the contra-flow cycle larre in the Mews, for reasons of safety, and we do not want to see this retained in the Neighbourhood Plan as lding as the Mews is open to traffic. If traffic were berned, there could be a two-way cycle iane so cycless could use the Mews as an alternative to cycless could use the Mews as an alternative to the into the Mews traffic for cyclests for cyclests contrig in the opposite direction. At the Mews junction with Cavershim, Hoad, motorists who are parking often reverse across the proction at the same time as cars an exiting the Mews. We have witnessed a number of collisions there.					
We are in favour of more and safer cycle lanes and traffic light boxes on moun roads throughout Kentish Town and in the borough generally, and this should be reflected in the Neighbourhood Plan. A number of our volunteers and users ride their bikes when they come to the Centre, so safety of cyclists is a major concern.					

-	ł
0	ļ
CH.	
14	
	ļ
_	
-	
00	ļ
0	
-	
0	
~	
1.1.1	
8	
-	
64	
_	1
_	
~	
-	
0	
_	
<t .<="" th=""><th>ł</th></t>	ł
-	
-	
6.2	ł
~	ł
rn.	
U J	
-	
_	
2	ł
-	
ш	
_	
5	
~	
-	
~	
-	ļ
0	
11	
0	
-	ļ
-	
z	
-	
0	
-	ļ
1	ļ
-	ļ
-	
-	
-	
-	l
_	
-	ł
_	
10	
0	
-	
~	
0	
0	
-	
0	
Q,	
Ŷ	
ů	
U L L	
SE-C	
RE-C	
PRE-C	
PRE-C	
- PRE-C	
- PRE-C	
I - PRE-C	
N - PRE-C	
NN - PRE-C	
AN - PRE-C	
-AN - PRE-C	
LAN - PRE-C	
PLAN - PRE-C	
PLAN - PRE-C	
PLAN - PRE-C	
D PLAN - PRE-C	
D PLAN - PRE-C	
DD PLAN – PRE-C	
OD PLAN - PRE-C	
DOD PLAN - PRE-C	
OOD PLAN - PRE-C	
HOOD PLAN - PRE-C	
HOOD PLAN - PRE-C	
RHOOD PLAN - PRE-C	
RHOOD PLAN - PRE-C	
JRHOOD PLAN - PRE-C	
URHOOD PLAN - PRE-C	
JURHOOD PLAN – PRE-C	
OURHOOD PLAN - PRE-C	
30URHOOD PLAN – PRE-C	
BOURHOOD PLAN - PRE-C	
HBOURHOOD PLAN - PRE-C	
HBOURHOOD PLAN - PRE-C	
3HBOURHOOD PLAN - PRE-C	
GHBOURHOOD PLAN - PRE-C	
IGHBOURHOOD PLAN - PRE-C	
EIGHBOURHOOD PLAN - PRE-C	
IEIGHBOURHOOD PLAN - PRE-C	
NEIGHBOURHOOD PLAN – PRE-C	
NEIGHBOURHOOD PLAN – PRE-CONSULTATION COMMENTS 23 APRIL – 28 APRIL 201	
I NEIGHBOURHOOD PLAN - PRE-C	
N NEIGHBOURHOOD PLAN - PRE-C	
IN NEIGHBOURHOOD PLAN - PRE-C	
VN NEIGHBOURHOOD PLAN – PRE-C	
WN NEIGHBOURHOOD PLAN - PRE-C	
JWN NEIGHBOURHOOD PLAN – PRE-C	
OWN NEIGHBOURHOOD PLAN – PRE-C	
TOWN NEIGHBOURHOOD PLAN – PRE-C	
TOWN NEIGHBOURHOOD PLAN - PRE-C	
TOWN NEIGHBOURHOOD PLAN - PRE-C	
1 TOWN NEIGHBOURHOOD PLAN – PRE-C	
H TOWN NEIGHBOURHOOD PLAN - PRE-C	
SH TOWN NEIGHBOURHOOD PLAN - PRE-C	
SH TOWN NEIGHBOURHOOD PLAN - PRE-C	
ISH TOWN NEIGHBOURHOOD PLAN – PRE-C	
TISH TOWN NEIGHBOURHOOD PLAN - PRE-C	
ITISH TOWN NEIGHBOURHOOD PLAN - PRE-C	
NTISH TOWN NEIGHBOURHOOD PLAN – PRE-C	
ENTISH TOWN NEIGHBOURHOOD PLAN - PRE-C	
ENTISH TOWN NEIGHBOURHOOD PLAN – PRE-C	
(ENTISH TOWN NEIGHBOURHOOD PLAN – PRE-C	
KENTISH TOWN NEIGHBOURHOOD PLAN – PRE-C	
KENTISH TOWN NEIGHBOURHOOD PLAN - PRE-C	
KENTISH TOWN NEIGHBOURHOOD PLAN – PRE-C	


Comment and Number	Date	Emeil or Box	Name and Address	Belevant Policies, Action Taken	Reason for Non-Action
Policy SSP7 – 2 Prince of Wales Road (p43) We are very concerned that both the Law Centre and the CAB (which now shares the Law Centre's premises), should be relocated in Kentish Town. They are vital community resources which must not be lost as a consequence of the sale of the building which currently houses them. We are aware that newly emerging and future grassrools community groups need permanent low rent premises, as what is available now is very limited and only at commercial rents. We note that any expansion of school facilities for community use needs to be properly funded, and it was not clear where this would come from.	28/04/15	Email	Anne Neale		
Disability access: The level of disability access needs to be specified throughout the Plan, whether it relates to streets, shopping facilities, buildings, green spaces etc.					

We appreciate the amount of effort that has gone into producing the Neighbourhood Plan to date, and welcome the opportunity to comment in greater detail on the Plan at the next stage.	Anne Neale		

Comment and Number	Date	Emeil or Box	Name and Address	Relevant Policies, Action Taken	Reason for Non-Action
95. [A booklet was attached with a plan for KT Square and other relevant plans - not shown here]	28/04/15	Email	Yeoryla Manolopoulou and Anthony Boulanger	Thanked A member of the KTNF committee	N/A
Dear Caroline,			Yeoryla Mandonoulou	attended a meeting at which this document use meening	
We have read the KTNF's Draft Plan and are impressed by the quality, spread and depth of its argumentation and vision. We are in full support of its policies and propositions, and would like to congratulate everyone involved for producing such an excellent document.			Partner DipArch, March, PhD, ARB AY Architects		
As local residents and architects working in the area for many years, we have a particular interest in the protection of the landscape along the railway, starting from Kentish Town Station and leading to Partiament Hill. We particularly welcome the policies of the Draft Plan for the enhancement of the green corridor and beautiful long views. We also strongly support the creation of a new Town Square at the junction outside the Station and above the railway on the northwest side.					
Being aware of the intentions to redevelop this area, we would like to contribute some thoughts for discussion. Please find attached a document summarising our ideas and research about this site, which we are happy to share with the KTNF. The pdf is in low resolution but if you could ernail us your postal address, we can send you a hard copy.					
Kind regards, Yeoryia Manolopoulou Partner DipArch, MArch, PhD, ARB					

	ł
	Į.
5	
2	ŀ
-	
~	Ļ
<u> </u>	
۰.	
<	
~	
8	i.
	Ľ
1	
=	Į.
<u> </u>	1
۵.	Ľ
4	ł
-	
3	
2	ŀ
S	ł
Ë.	ł
5	
5	ł
2	
2	L
5	
~	f
5	
0	Ł
-	L
≤	Į.
0	ł
-	
5	
-	
-	Ł
=	Ł
-	
ഗ	
ž	
ž	ł
NO	
CON	
E-CON	
SE-CON	
RE-CON	
PRE-CON	
- PRE-CON	
I - PRE-CON	the second
N - PRE-CON	
AN - PRE-CON	
LAN - PRE-CON	Conception in the second secon
PLAN - PRE-CON	Construction of the second sec
PLAN - PRE-CON	Conceptual in the second design of the second desig
D PLAN - PRE-CON	Conception in the second design of the second desig
OD PLAN - PRE-CON	
DOD PLAN - PRE-CON	
1000 PLAN - PRE-CON	
RHOOD PLAN - PRE-CON	
RHOOD PLAN - PRE-CON	
URHOOD PLAN - PRE-CON	
OURHOOD PLAN - PRE-CON	
30URHOOD PLAN – PRE-CON	
IBOURHOOD PLAN – PRE-CON	
HBOURHOOD PLAN - PRE-CON	
GHBOURHOOD PLAN - PRE-CON	
EIGHBOURHOOD PLAN - PRE-CON	
IEIGHBOURHOOD PLAN - PRE-CONSULTATION COMMENTS 23 APRIL - 28 APRIL 2015	
NEIGHBOURHOOD PLAN - PRE-CON	
N NEIGHBOURHOOD PLAN - PRE-CON	
/N NEIGHBOURHOOD PLAN - PRE-CON	
WN NEIGHBOURHOOD PLAN - PRE-CON	
DWN NEIGHBOURHOOD PLAN – PRE-CON	
FOWN NEIGHBOURHOOD PLAN – PRE-CON	
TOWN NEIGHBOURHOOD PLAN - PRE-CON	
H TOWN NEIGHBOURHOOD PLAN - PRE-CON	
SH TOWN NEIGHBOURHOOD PLAN - PRE-CON	
1SH TOWN NEIGHBOURHOOD PLAN – PRE-CON	
ITISH TOWN NEIGHBOURHOOD PLAN - PRE-CON	the property of the property o
NTISH TOWN NEIGHBOURHOOD PLAN - PRE-CON	A CONTRACT OF CARD AND A DATA OF A D
ENTISH TOWN NEIGHBOURHOOD PLAN - PRE-CON	the property of the property o
KENTISH TOWN NEIGHBOURHOOD PLAN - PRE-CON	A CONTRACT OF CARD AND A DATA OF A D
KENTISH TOWN NEIGHBOURHOOD PLAN - PRE-CON	A CONTRACT OF CARD AND A DATA OF A D

Comment and Number	Date	Email or Box	Email or Box Name and Address	Relevant Policies, Action Taken and Date	Reason for Non-Action
96. [copy of letter on the next four pages] Please find attached our representations to the Draft KTNP on behalf of the Estate Charity of Eleanor Pairner, in relation to their site at the rear of 36-52 Fortess Road, Fortess Garage and 20 Fortress Grove.	28/04/15	Email	Matthew Roe Director CgMs Consulting Planning. Archaeology & Historic Buildings	Receipt of representation confirmed.	SW1: We have considered including the suggested caveat but have decided against it because the policy as it stands is crucial to aid the refention of small
Please can you confirm receipt of these representations.			Consultants		businesses and the health and vitality of Kentish Town
Many thanks					D3: We consider the policy covers all aspects of innovative development.
					CC1: A Development Brief is a central aspect of the policy. We will not be removing it from the policy.



secretary alk of the analysis and Disentingestrevenander dry --

Our Rel: MR/BH/1/019 Denset Dial (2017)012(14/3) result to dense 100 menors ages to car

FAD KINP Set Harv Kentish Town Community Centre: 17 Busby Place London NWS 2SF

REFLOCION WAY Economic ECAY NOR 101 (77.0) 75883 47777

Enr. 320 7563 (Ch) 0.010.000.000.00

herprooffent. The fundament Useral Linearth nation of the second se

27ª April 2015

Dear Sir / Madarn,

KENTISH TOWN NEIGHBOURHOOD FORUM DRAFT KENTISH TOWN NEIGHBOURHOOD PLAN REPRESENTATIONS ON BEHALF OF THE ESTATE CHARITY OF ELEANOR PALMER

We write on benalf of our dijent, The Estate Charity of Eleanor Palmer, to submit representations to the Draft Kentish Town Neighbourhood Plan (KTNF)

Our client, The Estate Charity of Eleanor Palmer, is a charity that manages a property asset in Kentish Town for the benefit of two designated indiaf in need charibes. These representations are made with particular interest to their site at the rear of Tri-52 Fortess Road Fortess Garage and 20 Fortress Crove, Representations are submitted:

- I To detail their development associations for the specific site (a site location plan is end osed);
- 2. To recommend that a policy is drafted that supports the receive opmont. of the site and does not restrict this tha specific commercial use; and
- 3 To identify the lack of policy on housing, mindful of the need for additional residential accommodation within Kentish Town.

The representations to the Drait KTNP are set out in the following paragraphs.

Background to the Site

The "light" at the riesr of 36-52 Fortess Road, Fortess Garage and 20 Fortuless Grove at relates to a single storey vehicle workshop promises, a single storey war chouse and a dwelling located on the east side of Fortess Road and the not there is de of Forites. Grove. The surrounding area is a mix of resident of and commer chall accommodation.

The site cover a approximately 0.17ha and sits between Fortess Read and Leverton Street, north of Kentish Jown Station in Campon. The existing buildings completely (ecupy the site, Access to the site is in an both streets via two small mews, For tess Grove and Railey Mews:

The start ounding at calls characterised by primarily residential dwellings with around finer commercial use along Fortess Road. The buildings immediately along Fortess Road.

Planning Heritage

2015 APRIL: 28 1 23 APRIL COMMENTS PRE-CONSULTATION 1 PLAN. NEIGHBOURHOOD **KENTISH TOWN** Representations on behalf of The Estate Charity of Eleanor Paimer Draft Kentish Town Neighbourhood Plan 27" April 2015

are 4 - 5 storeys in height with Lever ton Street being lower in scale. The immediate mews streets are lower in scale and generally two storeys in height.

Part of the site sits within Kentish Town Conservation Area.

The industrial buildings at the site date back to 1930s/40s and their configuration is poor. They are currently partly occupied by a car workshop, however, there are a number of limiting factors to the site to be able to maximise the floor space and the commercial capacity. The constraints to the existing buildings include, the height, the split level floors and the capacity parking/unloading facilities. These contribute to the buildings limited capacity to be fully occupied, therefore, we believe that the site can be redeveloped to a more appropriate use given its location in the heart of Kentish Town.

Representations to the Draft KTNP

Existing Employment Use of the Site

Draft Policy SW1 'Shopping and Working Policies' states that the plan supports the retention of existing businesses and premises employing up to 20 people. This has evolved from the forums' concerns regarding permitted development rights which allow the conversion from offices to residential and is based on Camden's Development Management Policy DP13. We do not support this policy, we would encour age that this policy is further explored to have consideration to the type of business premises and their suitability to remain in employment use at specific locations. We believe this should be calculated on site viability and asses the businesses need to re-locate in certain circumstances. It should be noted that certain employment buildings are in a poor condition and can be redeveloped to offer an increased employment capacity as identified in par agr aph 22 of the NPPF.

Therefore, we suggest draft Policy SW1 'Shapping and Working Policies' should include a caveat which gives consideration to the quality of the employment floor space weighed against the potential to redevelop. The policy should avoid the long term protection of sites for employment use as identified by paragraph 22 of the NPPF. In terms of the redevelopment of the site (identified on the enclosed location plan), we believe that it is an exception to the policy and the redevelopment of the employment floor space should be considered given the existing configuration of the site and its context within a largely residential area.

Designation on the Site

The site is designated as 'Potential for development of better use'. This is wholly accepted by our client and the site should be allocated for a mix of uses in this draft policy document. The Draft KTNP does not elaborate on the definition of this designation and its expectations within the draft policy document, thus more detail is required. It is assumed that this designation recognises under utilisation of particular sites and seeks to promote better development opportunities which maximise development potential.

The designated site is currently being under utilised given its location within a highly sustainable location and widely residential area. Our client has identified this and is exploring a number of options to redevelop the site to comprise a residential led development including the replacement of commercial floorspace. The mixed use r edevelopment of the site will offer the opportunity to enhance the localised economy through providing commercial floor space that has the capacity to provide more jobs than the existing use.

Planning Heritage

2/4

APPENDIX 15

and of second standard stands

Representations on behalf of The Estate Charity of Eleanor Palmer **Draft Kentish Town Neighbourhood Plan** 27* April 2015

It is recommended that a more detailed policy should be drafted for these sites which sets out the definition of 'better uses' and the 'uses' that will be considered acceptable. We would encour age that at this site a residential Ted mixed use scheme is promoted as a 'better use', to both re-deliver high quality commercial space and contribute towards the local and wider housing land supply.

Housing Policy

Abeit that the KTNP recognises a shortage of housing within Kentish town and identifies sites for future housing provision, it fails to set out any specific housing policy. We suggest that a housing policy is drafted inline with the housing policies adopted by Camden Council (Cor e Strategy Policy 6 and Development Management 2 and 3) which encour ages r asidential development to meet the identified need.

Design

Policy D3 details design principles for 'innovative building design' and details a criteria of which redevelopment and development proposals should meet. This includes:

- a) Proposalis must be based on a deep under standing of the site and its context;
- b) Proposals must be well integrated into their surroundings and reinforce local char acter and the local street scene;
- c) Proposals must identify and extrapolate key aspects of character, or design cues from the sur rounding ar ea;
- d) Design proposals must be of the highest quality; and
- e) A moder n approach will be acceptable provided that is demonstrably continues to the existing character and amenity of the sur rounding area and meets all the other criteria in this policy.

We welcome Policy D3 which supports the redevelopment of existing buildings where proposals show an in-depth understanding of a site and its context. The policy details expectations of the design of proposals, however, we would encourage that point e is fur ther explored. Given the density of Kentish Town and the number of infill sites, we would encour age that a moder n approach is considered fur ther to allow development to be unique and contribute to the character of Kentish Town. This is in accordance with Camden Council's Corle Strategy Policy 14 and Development Management Policy 24.

The redevelopment of the site is proposed to be of a high quality and illustrates an under standing for the site and its context in terms of shape, scale and use of materials. The proposal will contribute to the existing context of the area, in particular the mews character of the area.

Community and Culture Policies

Draft Policy CC1 'Statement of Community Consultation' details that major developments are strongly encour aged to submit a development brief to KTNF and to I.B. Camden, and to actively engage in consultation with KTNF and the community as part of the design process prior to submitting a planning application.

We would promote the consultation process in respect to redevelopment of sites in Kentish Town and understand that local resident feedback is important, however, question the need for a development brief prior to an application being submitted. Whilst the policy encourages this, the detail required is extensive at this stage of the development process. We believe that this would hinder and delay development coming

Planning Heritage

Construction (Automatical States)

3/4

2015 APRIL 28 1 APRIL 23 COMMENTS PRE-CONSULTATION 1 PLAN. NEIGHBOURHOOD TOWN KENTISH

Representations on behalf of The Estate Charity of Eleanor Palmer Draft Kentish Town Neighbourhood Plan 27th April 2015

for ward and consider other methods of public consultation to be far more valuable in addition to prie-application meetings with the LB of Camden.

As part of the development process of the site, the consultant team have engaged in preapplication meetings with the planning officers at Camden Council and partaken in a local consultation exercise to obtain the public views on the proposed re-development of the site. This has been a valuable ever cise to engage the local community.

We would encourage that this policy is scaled back to detail methods of public consultation only and the requirement for a development brief is removed as this will hinder and delay development coming for ward in Kentish Town.

Recommendations

We have summarised the key points that we would like to make to the draft KTNP on behalf of the Estate Charity of Eleanor Palmer. These are as follows:

- and our site should be all ocated for a mix of uses.
- this policy.
- that this use is promoted widely on the redevelopment of sites.
- explore a moder n approach to redevelopment.
- being submitted.

Please acknowledge receipt of our representations to the Kentish Town Neighbourhood Plan Consultation. We look forward to discussing matters with you further in the future.

Yours faithfully,

Matthew Roe Director

Planning - Heritage

APPENDIX 15

· A policy should be drafted to detail the 'development for better use' designation

Dr aft Policy SW1 should be elabor ated to give consider ation to the quality of the employment floor space where businesses are located and should not restrict. sites which employ up to 20 employees. Further evidence is required to justify

A policy should be drafted to encour age the development of housing in Kentish Town. This is currently absent from the draft KTNP and we would encourage

· We support Policy D3 'Design' and would encourage the policy to further

Draft Policy CC1 should be scaled back to include various methods of public consultation for major developments. Development briefs should be removed from the policy as the requirement is extensive prior to a planning application

print file carbon bries is writed.