# HS2 GREEN SPACE IMPROVEMENTS

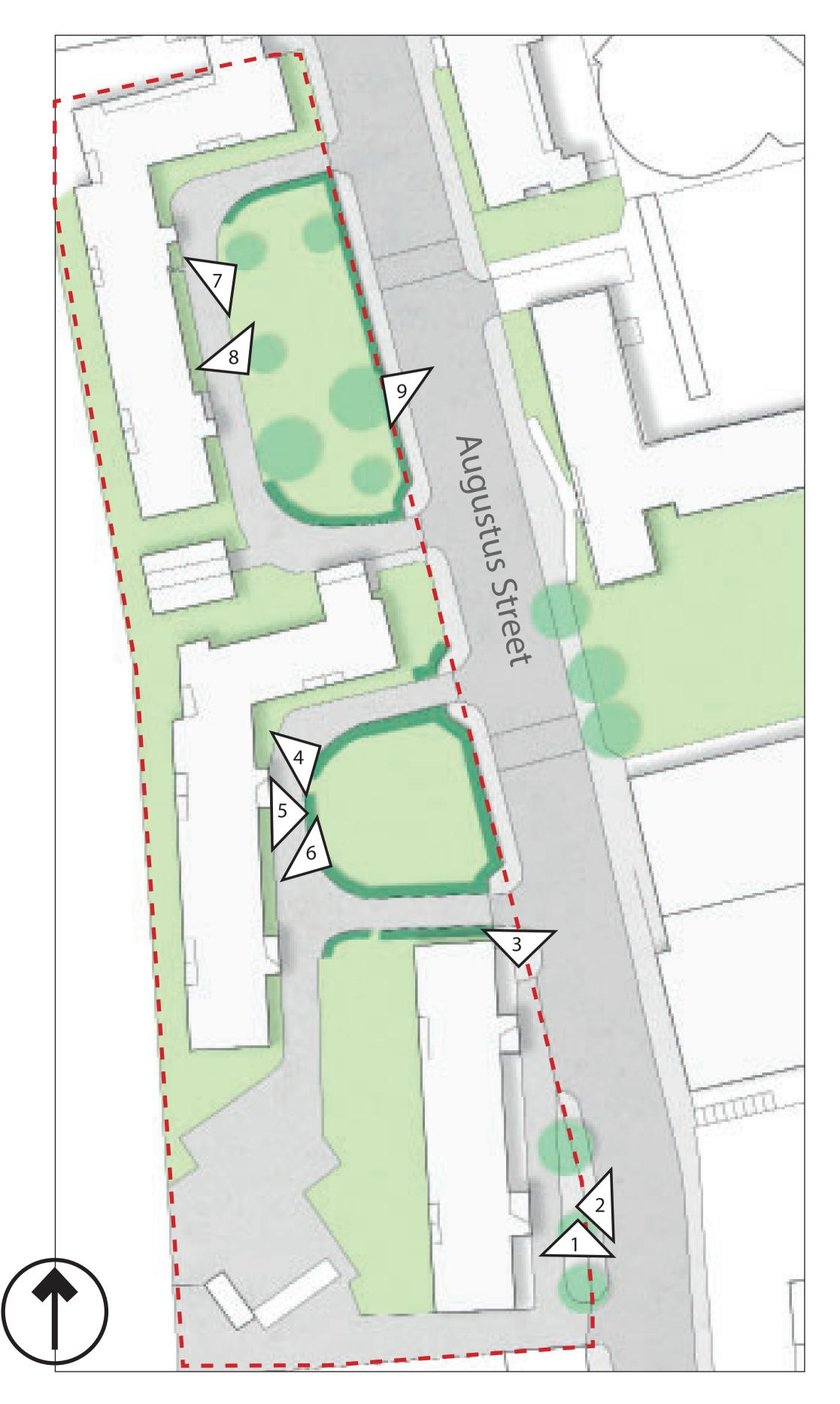
BUTTERMERE, KENDAL GARDENS AND AMBLESIDE,

GREAT NEWS! YOUR AREA IS GETTING A FACELIFT. WE WOULD LOVE TO FIND OUT MORE ABOUT THE KIND OF IMPROVEMENTS YOU WOULD LIKE TO SEE.





#### **EXISTING SITE PLAN**



#### SITE PHOTOS





4. Kendall House rose garden



7. View NE accross the Ambleside garden



2. Entrance to Buttermere with bin cupboard



5. Kendall House rose garden



8. View SE accross the Ambleside garden



3. View along the service road at the front



6. Kendall House rose garden



9. View from Augustus St into the garden

- -HOW DO YOU USE THE SPACE CURRENTLY?
- -WHAT DO YOU LIKE IN THE SPACE?
- -WHAT COULD BE IMPROVED?





#### EXAMPLE IMAGES TO HELP GET YOU THINKING....

#### **DE-PAVING AND PLANTING**




Colourful planting



Colourful planting



Sensory planting




Tree planting

WATER MANAGEMENT




Rain garden - Drainage improvements



Rain garden planting example



Rain garden fed by the surface water runoff



SuDS scheme as a landscape feature

#### **FEATURES**



Seating



Wildlife features / Insect hotels & bird boxes



Informal natural play




Informal natural play

**ACCESSIBILITY** 



Accessible paths



Improve existing entrances to green spaces



Replace paving with planting



Signage

Insect hotel - https://pixabay.com/en/bug-hotel-oakley-court-hotel-wood-1743974/

# HS2 GREEN SPACE IMPROVEMENTS

ENNERDALE AND GRISEDALE GARDENS

GREAT NEWS! YOUR AREA IS GETTING A FACELIFT. WE WOULD LOVE TO FIND OUT MORE ABOUT THE KIND OF IMPROVEMENTS YOU WOULD LIKE TO SEE.





# **EXISTING SITE PLAN** hope Street Robert Street

#### SITE PHOTOS



1. View W towards the Grisdale building



4. View East towards Stanhope Street



7. Slope towards the Grisdale undercroft



2. View to the corner of Grisdale and Ennerdale



5. View SE towards Stanhope Street




8. Slope towards the Grisdale undercroft



3. Maintenance gate (corner of Borrowdale)



6. View towards the side of Borrowdale building



9. Access point to the garden outside Ennerdale

- -HOW DO YOU USE THE SPACE CURRENTLY?
- -WHAT DO YOU LIKE IN THE SPACE?
- -WHAT COULD BE IMPROVED?

# HS2 GREEN SPACE IMPROVEMENTS

#### ENNERDALE AND GRISEDALE GARDENS





#### EXAMPLE IMAGES TO HELP GET YOU THINKING....

#### PLANTING




Colourful planting



Sensory planting



Climbing plants



Tree planting

**PLAY** 



Informal play



Informal play / natural



Fixed play equipment



Outdoor gym

FURNITURE / FEATURES



Seating



Seating



Wildlife features / Insect hotels & bird boxes



Picnic table

#### **ACCESSIBILITY**



Accessible paths



Improve existing entrances to green spaces

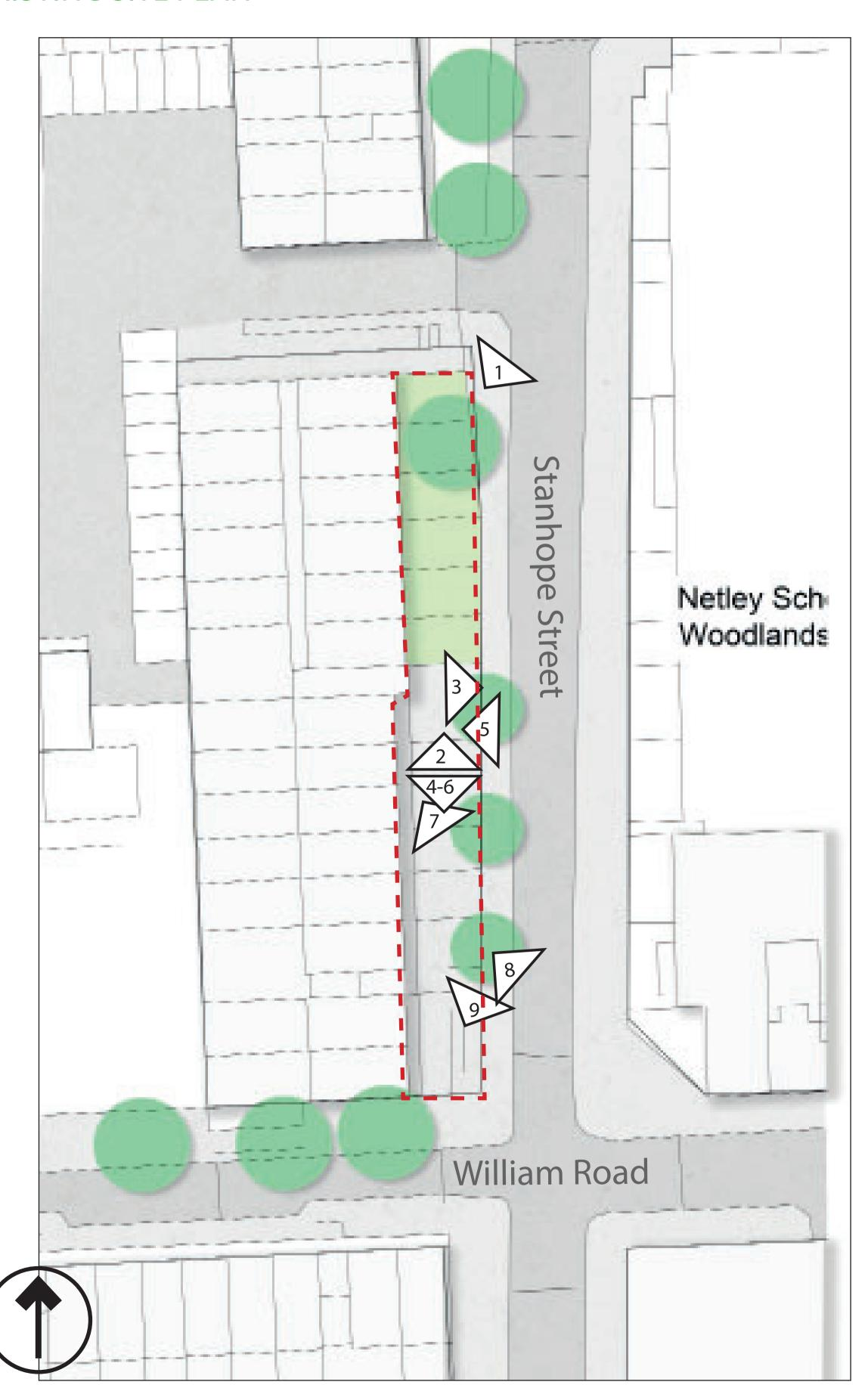


Signage





#### **EXISTING SITE PLAN**



#### SITE PHOTOS



1. View South along Stanhope Street



4. Gulley in the middle of the paved frontage



7. Level change between the walkways



2. Short ramp and railing around the lawn



5. Short steep access ramp



8. View from Stanhope Street



3. Access point from Stanhope Street



6. View from the ramp accross the paved area



9. Steep ramp leading to bin stores

- -HOW DO YOU USE THE SPACE CURRENTLY?
- -WHAT DO YOU LIKE IN THE SPACE?
- -WHAT COULD BE IMPROVED?





#### EXAMPLE IMAGES TO HELP GET YOU THINKING....

#### PLANTING




Colourful planting



Colourful planting



Sensory planting




Tree planting

WATER MANAGEMENT



Rain garden - Drainage improvements



Rain garden planting example



Rain garden fed by the surface water runoff



Playful SuDS scheme

FURNITURE / FEATURES



Seating



Seating/Bench



Wildlife features / Insect hotels & bird boxes




Native hedge along the boundary

**ACCESSIBILITY** 



Accessible paths



Improve existing entrances to green spaces



Signage

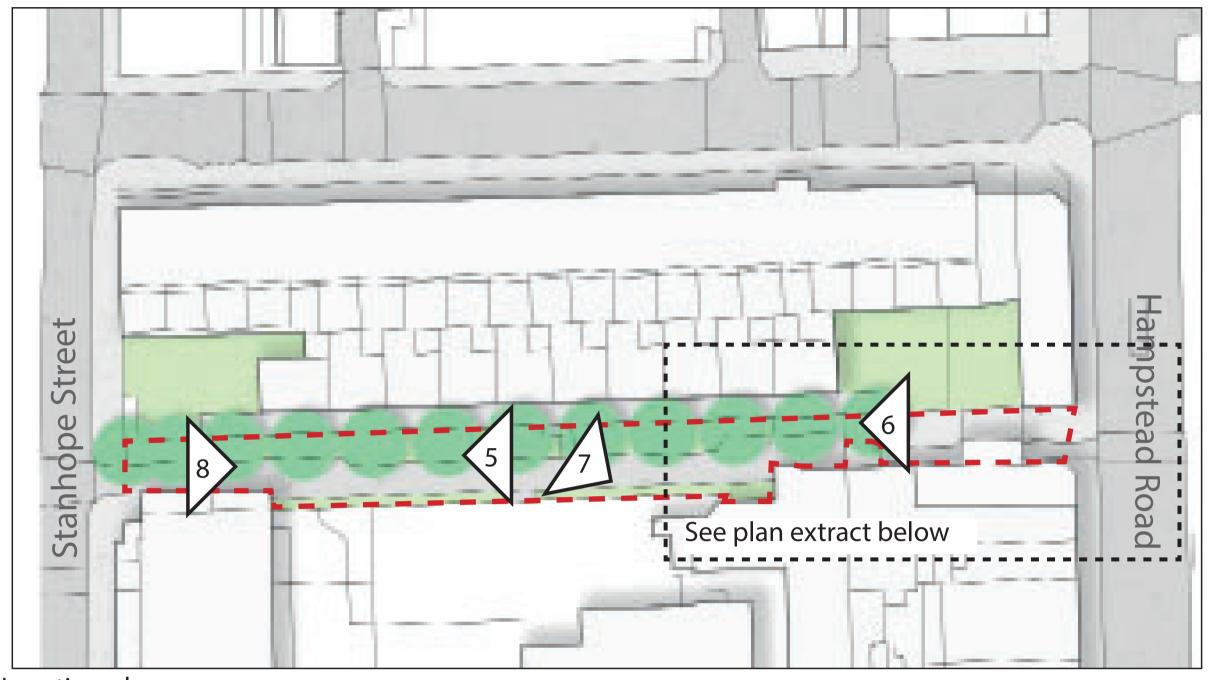


Replace paving with planting





#### **EXISTING SITE PLAN**



Location plan



Hampstead Road entrance closeup

#### SITE PHOTOS



1. Entrance passage, view from Hampstead Rd



6. View West along the mews



2. Entrance passage on the mews side






7. Planting bed along the school wall



3. From within the mews towards the entrance



5. Box planting under the plane trees




8. View East along the mews



-WHAT DO YOU LIKE IN THE SPACE?

-WHAT COULD BE IMPROVED?







#### EXAMPLE IMAGES TO HELP GET YOU THINKING....

#### PLANTING



Colourful planting



Colourful planting



Shade tolerant planting along the school wall




Shade tolerant planting

#### RAIN WATER MANAGEMENT



Rain garden fed by the surface water runoff



**VERTICAL PLANTING** 



Additional climbers planting along the school wall



Vertical planting (on the wall/ on the building supports)

#### FURNITURE / FEATURES



Seating



Wildlife features/ Insect hotels & bird boxes



Accessible paths



Wall art

#### WAYFINDING



Improvements to Hampstead Rd entrance



Improved signage



Feature surface lighting



Lighting improvements



# QUEEN CAROLINE












# MOBLIE CITY GARDEN










# Camden

# ST JOHN'S











# SHEPHERD'S BUSH







